


Hydrogeology, Water Quality, and Well Construction at the ROMP 119.5 – Ross Pond Well Site in Marion County, Florida





Cover Photo: Long-term monitor wells at the ROMP 119.5 - Ross Pond well site in Marion County, Florida in order from left to right: U FLDN AQ MONITOR; SURF AQ MONITOR; L FLDN AQ MONITOR; U FLDN AQ SULFATE MONITOR. Photograph by George DeGroot.

Hydrogeology, Water Quality, and Well Construction at the ROMP 119.5 – Ross Pond Well Site in Marion County, Florida

By Jason J. LaRoche, P.G.

February 2012

Southwest Florida Water Management District

Resource Data and Restoration Department

Eric DeHaven, P.G., Director

Geohydrologic Data Section

Jerry Mallams, P.G., Manager

Southwest Florida Water Management District 2379 Broad Street Brooksville, FL 34604-6899

For ordering information:

World Wide Web: http://www.watermatters.org/documents

Telephone: 1-800-423-1476

For more information on the Southwest Florida Water Management District and its mission to manage and protect water and related resources:

World Wide Web: http://www.watermatters.org

Telephone: 1-800-423-1476

The Southwest Florida Water Management District (District) does not discriminate upon the basis of any individual's disability status. This non-discrimination policy involves every aspect of the District's functions, including one's access to, participation, employment, or treatment in its programs or activities. Anyone requiring reasonable accommodation as provided for in the Americans With Disabilities Act should contact the Resource Data and Restoration Department, at (813) 985-7481, ext. 2113 or 1-800-836-0797 (Florida), ext. 2113; TDD only: 1-800-231-6103 (Florida); fax: (813) 987-6747.

Any use of trade, product, or firm names is for descriptive purposes only and does not imply endorsement by the Southwest Florida Water Management District.

Although this report is in the public domain, permission must be secured from the individual copyright owners to reproduce any copyrighted material contained within this report.

Suggested citation:

LaRoche, Jason, 2012, Title: Hydrogeology, Water Quality, and Well Construction at the ROMP 119.5 – Ross Pond Site in Marion County, Florida, 359 p.

The hydrogeologic evaluations and interpretations contained in *Hydrogeology, Water Quality, and Well Construction at the ROMP 119.5 – Ross Pond Site in Marion County, Florida* have been prepared by or approved by a Professional Geologist in the State of Florida, in accordance with Chapter 492, Florida Statutes.

Jason J. LaRoche Professional Geologist

State of Florida License No. PG2525

Date: <u>9-25-11</u>

Foreword

The Regional Observation and Monitor-well Program (ROMP) was started in 1974 in response to the need for hydrogeologic information by the Southwest Florida Water Management District (District). The focus of the ROMP is to quantify the flow characteristics and water quality of the groundwater systems which serve as the primary source of drinking water within southwest Florida. The original design of the ROMP consisted of a ten-mile grid network comprised of 122 well sites and a coastal transect network comprised of 24 coastal monitor transects of two to three well sites each. Since its inception. the ROMP has taken on many more data collection and well construction activities outside these original two well networks. The broad objectives at each well site are to determine the geology, hydrology, water quality, and hydraulic properties, and to install wells for long-term monitoring of temporal changes in water quality and/or water level. The majority of these objectives are achieved by core drilling and testing, which provides data for the hydrogeologic characterization of the well site. The ROMP staff then uses this characterization to ensure the site's monitor wells are properly installed. The hydrogeologic data of each completed ROMP well site are presented in either an executive summary or report.

Each ROMP well site is given a unique number and site name. Numbering of ten-mile grid network sites starts in the southern District with ROMP No. 1 and generally increases northward. Numbering of coastal transect network sites starts with ROMP TR 1 in the south and also increases northward. Individual well sites within a coastal transect are further identified as the sites progress from coastal to inland, generally from west to east, with an additional numeric identifier such as TR 1-1 and TR 1-2, respectively.

Jerry Mallams
Manager

Contents

Introduction		.1
Site Loca	tion	.1
Methods.		.3
Litho	logic Sampling	.3
Form	ation Packer Testing	.5
\	Nater Quality Sampling	.5
ŀ	Hydraulic Testing	.5
Geop	physical Logging	.5
Aquif	er Performance Testing	.5
Well Construc	tion	.5
Geology		.6
Oldsmar I	Formation (Early Eocene)	.8
Avon Parl	k Formation (Middle Eocene)	.9
	nestone (Late Eocene)	
	ntiated Sands and Clays (Pleistocene-Holocene)	
	Aquifer	
	nfining Unit	
	Aquifer System	
	er Floridan Aquifer	
	le Confining Unit II	
	er Floridan Aquifer	
•	Aquifer/Semi-confining Unit	
	Aquifer System	
	er Floridan Aquifer	
	le Confining Unit II	
	er Floridan Aquifer	
•	rences	
	Ces (Digital only — compact disc attached to back cover)	
Appendix A.	Methods of the Regional Observation and Monitor-well Program 33	
Appendix B.	Well As-Built Diagrams for the ROMP 119.5 Well Site in Marion County Florida	
Appendix C1.	Lithologic Log for Core Hole 1 at the ROMP 119.5 Well Site in Marion County, Florida	53
Appendix C2.	Lithologic Log for Core Hole 2 at the ROMP 119.5 Well Site in Marion County, Florida19	57
Appendix D.	Digital Photographs of Core Samples Retrieved from Core Hole 1 and at the ROMP 119.5 Well Site in Marion County, Florida	
Appendix E.	Geophysical Log Suites for the ROMP 119.5 Well Site in Marion Countrillorida	ty,

App	endix F	Slug Test Data Acquisition Sheets for the ROMP 119.5 Well Site in Marion County, Florida
App	endix (G. Slug Test Curve-Match Analyses for the ROMP 119.5 Well Site in Marion County, Florida307
	endix F	Testing at the ROMP 119.5 Well Site in Marion County, Florida323
	endix I	Well Site in Marion County, Florida327
	endix J	Well Site in Marion County, Florida341
App	endix k	K. Field and Laboratory Data for Water Quality Samples Collected at the ROMP 119.5 Well Site in Marion County, Florida351
Fi	gure	S
1-2.	Maps	showing:
	1.	Location of the ROMP 119.5 well site in Marion County, Florida
2.4	2.	Well site layout of the ROMP 119.5 well site in Marion County, Florida 3
3-4.	3.	ams showing: Stratigraphic column detailing the hydrogeologic setting of the ROMP 119.5
	0.	well site in Marion County, Florida
	4.	Nomenclature of the Floridan aquifer system used for the ROMP 119.5 well site compared to names in previous reports
5-9.	•	ns showing:
	5.	Hydraulic conductivity estimates and static water levels with depth collected during exploratory core drilling and testing at the ROMP 119.5 well site in Marion County, Florida
	6.	Hydrograph of Upper Floridan aquifer wells during the APT at the ROMP 119.5 well site in Marion County, Florida
	7.	Select cations and anions, and total dissolved solids concentrations with depth for groundwater samples collected from the ROMP 119.5 well site in Marion County, Florida. Depth represents the middle of the open interval at the time of sample collection
	8.	Select molar ratios with depth for groundwater samples collected from the ROMP 119.5 well site in Marion County, Florida. Depth represents the middle of the open interval at the time of sample collection
	9.	Piper Diagram of groundwater quality samples collected at the ROMP 119.5 well site in Marion County, Florida
т.	مماط	
ıa	bles	
		ary of well construction details at the ROMP 119.5 well site in Marion , Florida6
	County	ary of core hole slug test results at the ROMP 119.5 well site in Marion , Florida
		vater levels from completed monitor wells at the ROMP 119.5 well site in County, Florida

Conversion Factors and Datums

Multiply	Ву	To Obtain
	Length	
inch foot mile	2.54 0.3048 1.609	centimeter meter kilometer
	Area	
square mile acre	2.590 0.4047	square kilometer square hectometer
	Volume	
gallon	3.785	liter
	Flow Rate	
gallon per minute (gpm)	5.451	cubic meter per day
ŀ	lydraulic Conductivity	
foot per day (ft/d)	0.305	meter per day
	Transmissivity*	
foot squared per day (ft²/d)	0.09290	meter squared per day

Temperature in degrees Celsius (°C) may be converted to degrees Fahrenheit (°F) as follows: °F = (1.8 x °C) + 32

Temperature in degrees Fahrenheit (°F) may be converted to degrees Celsius (°C) as follows: °C = (°F-32) /1.8

Vertical coordinate information is referenced to the North American Vertical Datum of 1988 (NAVD 88)

*Transmissivity: The standard unit for transmissivity is cubic foot per day per square foot times foot of aquifer thickness [(ft³/d)/ft²]ft. In this report, the mathematically reduced form, foot squared per day (ft²/d), is used for convenience.

Specific conductance is reported in micromhos per centimeter at 25 degrees Celsius (μ mhos/cm at 25 °C)

Concentrations of chemical constituents in water are reported in milligrams per liter (mg/L).

Abbreviations and Acronyms

 μ mhos/cm micromhos per centimeter als above land surface APT aquifer performance test

APT aquifer performance bls below land surface

Ca²⁺ calcium

CaCo₃ calcium carbonate or limestone

CAL caliper

[CaMg(CO₃)²] calcium magnesium carbonate or dolostone

CaSO₄ anhydrite CaSO₄ • 2H₂O gypsum CH core hole

CME Central Mine Equipment
CWD Citrus Well Drilling

d day

day-1 feet per day per foot

DDC Diversified Drilling Corporation

District Southwest Florida Water Management District

E echinoid foraminifera

FGS Florida Geological Survey

GAM gamma
ft feet
ft/d feet per day
square feet per day

gal gallons

gpm gallons per minute gallons per minute per foot

HCO₃¹- bicarbonate

K hydraulic conductivity

lb pounds

L FLDN AQ Lower Floridan aquifer MCU II middle confining unit II meq/L milliequivalents per liter

Mg²⁺ magnesium
mg/L milligrams per liter
mol/L moles per liter
MW monitor well
NA not applicable

NAVD88 North American Vertical Datum of 1988

NDWRAP Northern District Water Resources Assessment Project

NHD National Hydrography Dataset

No. number

OB observation well
Pleist-Holo PVC Pleistocene-Holocene
polyvinyl chloride

RES resistance

RES (16N) short normal resistivity RES (64N) long normal resistivity

ROMP Regional Observation and Monitor-well Program

SCH schedule

SID site identification

Abbreviations and Acronyms (continued)

SN serial number

S/T/R section/township/range

SURF surficial aquifer

SWFWMD Southwest Florida Water Management District

Toomer and Associates Incorporated

TEMP temporary

TDS total dissolved solids UDR Universal Drill Rigs

UDSC undifferentiated surficial sand and clay

U FLDN AQ Upper Floridan aquifer

USGS United States Geological Survey

WCP well construction permit

WMIS Water Management Information System

WQ water quality

Hydrogeology, Water Quality, and Well Construction at the ROMP 119.5 – Ross Pond Well Site in Marion County, Florida

By Jason J. LaRoche, P.G.

Introduction

The Southwest Florida Water Management District's (District) Regional Observation and Monitor-well Program (ROMP) completed a hydrogeologic investigation and construction of a groundwater monitor-well site in southwestern Marion County, Florida, named ROMP 119.5 - Ross Pond (figure 1). The well site is part of the ROMP 10-mile grid network and also supports the Northern District Water Resources Assessment Project (NDWRAP). The investigation was designed to delineate and characterize all aquifers and confining units of the subsurface including the surficial aquifer, Upper Floridan aquifer, middle confining unit II as defined by Miller (1986), and the Lower Floridan aguifer below middle confining unit II, as well as determine the extent of potable groundwater. Information from this investigation will be compiled with other regional site information to help define the thickness and geographic extent of middle confining unit II and the Lower Floridan aquifer in this region. The purpose of this report is to present and summarize data collection and well construction activities at the ROMP 119.5 well site.

The ROMP 119.5 well site was developed in four phases: (1) shallow exploratory core drilling and testing, (2) monitorwell construction, (3) deep exploratory core drilling and testing, and (4) aquifer performance testing (APT). District drilling staff completed exploratory core drilling and testing to a total depth of 1,466 feet bls in two separate core holes utilizing two different coring rigs. Shallow exploratory core drilling and testing in the first core hole was conducted between March 1 and August 3, 2005, from land surface to 1,207 feet bls with the District's CME 85 core drilling rig. This core hole was plugged and abandoned following completion of all work. Monitor-well construction was conducted from September 29, 2006, to January 17, 2008, between completion of the first core hole and starting of the second core hole through multiple drilling contractors. Deep exploratory core drilling and testing in a second core hole was conducted between April 14 and September 18, 2008, from 1,160 to 1,466 feet bls with the District's UDR 200DLS core drilling rig. Deep exploratory core drilling and testing ceased prior to reaching the proposed exploratory depth of 2,100 feet because of extremely difficult

drilling conditions associated with rock wall collapses within a highly fractured interval from 1,164 to the total depth of 1,466 feet bls. This interval appreciably hindered drilling operations and ultimately led to early cessation of exploratory coring when a working casing advancer broke off at the bottom of the core hole. Aquifer performance testing took place in May 2009 utilizing a production well and six observation wells.

Site Location

The ROMP 119.5 well site is located within the District-owned Halpata Tastanaki Preserve (Marion County land parcel identification number 34887-001-00) in southwestern Marion County near the city of Dunnellon (figure 1). The well site can be found by taking Interstate 75 to exit 341 (County Road 484) and heading west 9 miles to State Road 200, then heading southwest on State Road 200 for 2.4 miles. The District gate and parking area for the Halpata Tastanaki Preserve is on the right side of the road across from the Spruce Creek golf course. Once inside the gate, follow the unpaved trail (Moxson Road) 0.7 mile to the well site on the right side of the trail.

The well site lies in the northeast ¼ of the northeast ¼ of Section 8, Township 17 South, and Range 20 East at 29° 1' 54.40" North latitude and 82° 19' 17.80" West longitude. It is located in the Dunnellon SE Quadrangle – 7.5 minute series published by the U.S. Geological Survey (USGS). Landsurface elevation in the vicinity of the well site is relatively flat at approximately 60 feet NAVD88 with a gradual sloping towards the Withlacoochee River located approximately 3.3 miles southwest of the well site where elevation declines to roughly 35 feet NAVD88 at the river.

The layout of the well site and nearby area of investigation is shown in figure 2. Because the well site is located on property owned by the District, no formal perpetual or temporary construction easements were required to conduct the investigation and install the wells. However, exploratory coring and well construction operations were mostly contained within a roughly 150 by 200 foot temporary construction area that also contains the long-term monitor-well site containing four wells. A fifth long-term monitor well that existed on the

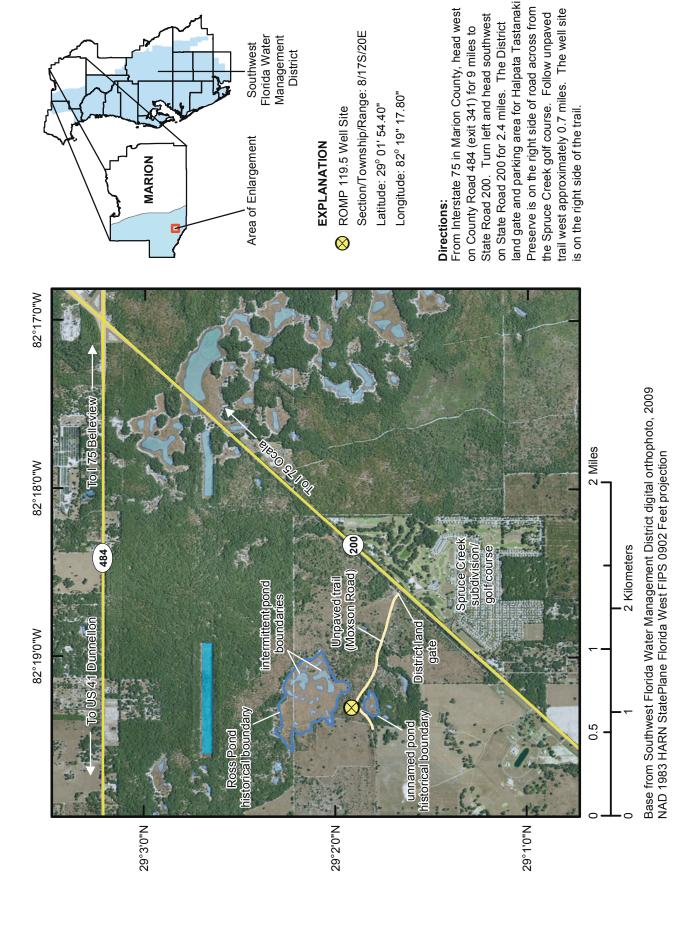


Figure 1. Location of the ROMP 119.5 well site in Marion County, Florida.

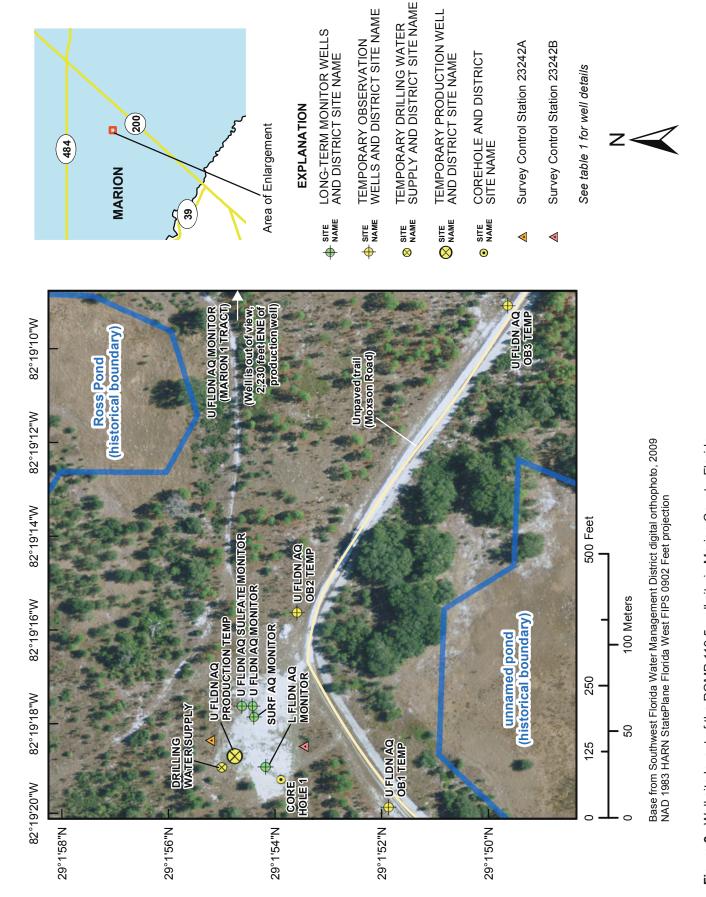


Figure 2. Well site layout of the ROMP 119.5 well site in Marion County, Florida.

property prior to District ownership is located roughly 2,200 feet due east of the monitor-well group. District staff installed two survey elevation control stations at the well site on May 5, 2008. The first station, located approximately 75 feet north of the well site (benchmark ID 23242A DATE 2008), has a surveyed elevation of 61.112 feet NAVD88, whereas the second station, located approximately 70 feet south of the well site (benchmark ID 23242B DATE 2008), has a surveyed elevation of 61.479 feet NAVD88.

The well site is located within the Western Valley physiographic province between the Cotton Plant Ridge about 2.5 miles to the northeast and the lower half of the Brooksville Ridge (southern side of the Dunnellon Gap) about 4.5 miles to the southwest (White, 1970). An approximately 1-mile wide strip of the Tsala Apopka Plain that contains and parallels the Withlacoochee River lies roughly 2.7 miles southwest of the well site between the Western Valley and Brooksville Ridge boundaries. The process of differential erosion that left behind the above mentioned ridges produced areas of lower elevation in unprotected soluble areas such as the Western Valley (White, 1970). The northwest to southeast running Western Valley is elongate parallel to the ridges, hills, and uplands that run along either side.

The Halpata Tastanaki Preserve covers 8,146 acres (approximately 13 square miles) of various habitat types including floodplain swamps, forested wetlands, herbaceous wetlands, pine flatwoods, ruderal (anthropogenic/disturbed), and xeric communities including sandhills and scrub (Southwest Florida Water Management District, 2010a). The monitor-well site lies in the eastern one-third of the preserve on sandy, well-drained soils classified as ruderal, and in transition back to its historic longleaf pine/turkey oak sandhill habitat through the use of fire management restoration practices by the District. The well site is situated approximately 500 feet southwest of the southern edge of the historical Ross Pond boundary (figure 2). Ross Pond is classified as a basin marsh, which is a type of herbaceous wetland that typically develops in large, irregularly shaped solution depressions. These marshes frequently go dry during times of drought with water persisting only in the deepest portions, if at all. The entire historical area of Ross Pond (extent visible in figure 1) covers approximately 83 acres and was near to completely dry during most of the investigation that coincided with multiyear drought conditions throughout the District (2005 through 2009). The historical boundary of a much smaller unnamed basin marsh covering approximately 5.5 acres is located approximately 350 feet due south of the well site (figure 2) and also was continuously dry. The smaller interior water bodies visible within the historical boundaries of Ross Pond and the unnamed pond on figure 1 represent more recently delineated intermittent pond boundaries derived from the USGS National Hydrography Dataset (NHD). The intermittent classification of these pond boundaries are defined as

containing water for only part of the year, but more than just after rainstorms (U.S. Geological Survey, 2000).

Recharge to the Floridan aguifer system in the vicinity of the well site is considered high, lying within a region designated by rates greater than 10 inches per year (Southwest Florida Water Management District, 2010b). Approximately 83 percent of the entire preserve is delineated within this region excluding a roughly 0.5 mile wide strip bordering the Withlacoochee River that is characterized as a discharge area of 1 to 5 inches per year. Most of the rainfall in Marion County quickly percolates into the surficial aquifer that primarily serves as a storage reservoir for recharge to the Upper Floridan aquifer through downward vertical leakage (Southwest Florida Water Management District, 1987). Potentiometric surface maps of the Upper Floridan aguifer in the vicinity of the well site show that groundwater moves generally southwest providing recharge to the Withlacoochee River as base flow. Average annual rainfall in the region (derived from Ocala Station 086414) for the period from 1998 to 2008 was 56.3 inches (Southwest Florida Water Management District, 2010a).

Methods

Exploratory core drilling and testing at the ROMP 119.5 well site included continuous core collection and lithologic description, water quality, and hydraulic testing. Discreteinterval water level, water quality and hydraulic data were collected during formation packer testing with depth. Water level and water quality data from non-isolated or 'composite' intervals were monitored frequently to detect hydrogeologic changes. An APT was conducted to estimate hydraulic parameters of the Upper Floridan aguifer in the vicinity of the well site. Rainfall data was collected during exploratory core drilling and APT phases using an onsite wedge-shaped rain gauge. In addition, borehole geophysical logs were collected at various stages of exploratory core drilling and well construction. A detailed description of ROMP data-collection methodologies is found in appendix A. Data pertaining to this well site are available online from the District's Water Management Information System (WMIS) within the ROMP 119.5 – Ross Pond portfolio (WMIS Portfolio ID 113) or searching by the District site name 'ROMP 119.5'. Available data types include water levels, water quality, aquifer testing, stratigraphy, and geophysical logs.

Lithologic Sampling

Continuous lithologic samples were collected from land surface to the total exploration depth of 1,466 feet bls. In core hole 1, a punch-shoe coring method using mud drilling fluid was used to sample the unconsolidated to poorly consolidated sediments from land surface to 25 feet bls. Conventional wire-line coring with freshwater was employed once competent rock was encountered at 25 feet bls and continued to

1,207 feet bls. Core was drilled and retrieved in 5-foot lengths in core hole 1. In core hole 2 (approximately 38 feet northeast of core hole 1), conventional wire-line coring began at 1,160 feet bls and continued to 1,466 feet bls. Core was collected in 10-foot lengths in core hole 2. All lithologic samples were boxed, labeled, and described by the onsite geologist.

Formation Packer Testing

An off-bottom formation packer assembly was used to isolate 17 of 19 intervals for water level, water quality, and hydraulic testing of the subsurface. The packer was typically deployed from 30 to 40 feet off bottom but larger test intervals were occasionally needed to ensure good packer seating against the formation. The first and last packer test intervals were isolated by HW (4-inch inside diameter temporary steel) working casing and did not require use of a packer.

Water Quality Sampling

Nineteen discrete groundwater quality samples were collected during exploratory coring operations. After the formation packer was deployed, the drill rods were a minimum of three drill rod fluid volumes above the packer were evacuated by airlift purging prior to sampling. Sixteen of the samples were collected at depth right above the packer using a wireline retrievable bailer and three samples were collected using a nested bailer. A portion of each sample was analyzed in the field for specific conductance, temperature, pH, chloride, and sulfate. The remainder of each sample was then processed and delivered to the District's chemistry laboratory for further inorganic and physical parameter analyses (SWFWMD, 2009). Field values of pH were obtained immediately following removal from the sampling chamber because exposure to the atmosphere for more than a few minutes can result in lowering of the pH (Fetter, 1994). Field values of pH were thus utilized in all laboratory analyses.

Hydraulic Testing

Sixteen discrete slug test suites were performed during exploratory coring operations, each in conjunction with a water quality sampling event while the formation packer was still deployed. Discrete static water levels were also collected at this time following equilibration. Fourteen slug tests were conducted as rising-head tests initiated with a pneumatic (air) slug and two were conducted as falling-head tests initiated by a dropped (poured-in) water slug. The water level fluctuations in the test interval were measured with a pressure transducer and recorded on a data logger as it returned to static conditions. In-Situ® PXD-261 pressure transducers in conjunction with an In-Situ® HERMIT3000 digital data logger (SN 45376) for the 14 slug tests conducted in core hole 1. In core hole 2, the same data were monitored using KPSI® pressure transducers in conjunction with a Campbell® CR800 digital data-logger (SN 2926) for two slug tests. The slug test data

were analyzed to estimate horizontal hydraulic conductivity of the test intervals.

Geophysical Logging

District staff conducted borehole geophysical logging using District-owned Century® down-hole geophysical logging equipment during multiple sessions at this well site. The first suite of logs was run in core hole 1 on March 23, 2005, prior to installing 10-inch PVC casing to 100 feet bls. The 8044C multifunction tool and 9074C caliper/gamma-ray tool were run from land surface to 220 feet bls. The second suite of logs was run in core hole 2 on November 9, 2007, prior to setting 6-inch PVC casing to 1,003 feet bls. The 8044C multifunction tool and 9165C caliper/gamma-ray tool were run from land surface to 1,013 feet bls. The third suite of logs was run in core hole 2 on May 6, 2008, near the end of exploratory coring with NW working casing set at 1,176 feet bls. The 9165C caliper/gamma-ray tool was the only tool run from 581 to 1,281 feet bls because of unstable core hole conditions.

Aquifer Performance Testing

A constant-rate APT of the Upper Floridan aquifer was conducted from May 4 through May 7, 2009. The Upper Floridan aquifer production well was pumped at an average rate of 2,960 gpm for 72 hours. The groundwater was pumped approximately 2,000 feet away to the northeast corner of Ross Pond to avoid recharge of the Upper Floridan aquifer during the APT. Pumping began after 14 days of background data collection and recovery data were collected for 6 days after cessation of pumping. Six observation wells were monitored and analyzed for aquifer parameters including transmissivity, storativity, and leakance.

Well Construction

The locations of ten long-term and temporary monitor wells installed at the ROMP 119.5 well site during the investigation and are shown in figure 2. The monitor-well site consists of five long-term monitor wells including a surficial aguifer monitor (SURF AQ MONITOR), an Upper Floridan aquifer monitor (U FLDN AQ MONITOR), an Upper Floridan aguifer sulfate monitor (U FLDN AQ SULFATE MONITOR), and a Lower Floridan aquifer below middle confining unit II monitor (L FLDN AQ MONITOR). A pre-existing Upper Floridan aguifer well was acquired by the District as part of the property purchase and is also included as a long-term monitor at the well site (U FLDN AQ MONITOR (Marion 1 Tract)). Three Upper Floridan aquifer temporary observation wells (U FLDN AQ OB1 TEMP, U FLDN AQ OB2 TEMP, and U FLDN AQ OB3 TEMP) and one Upper Floridan temporary production well (U FLDN AQ PROD TEMP) were installed for APT purposes and are planned to be plugged.

Table 1. Summary of well construction details at the ROMP 119.5 well site in Marion County, Florida

[SID, site identification; ft, feet; bls, below land surface; WCP#, well construction permit number(s), ROMP, Regional Observation and Monitor-well Program; SURF AQ, surficial aquifer; U FLDN AQ, Upper Floridan aquifer; L FLDN AQ, Lower Floridan aquifer; TEMP, temporary; SWFWMD, Southwest Florida Water Management District; DDC, Diversified Drilling Corporation; CWD, Citrus Well Drilling; Toomer, Toomer and Associates Incorporated; NA, not applicable; well locations are shown in figure 2; well as-built diagrams are in Appendix B]

SID	Well Name	Well Alternate Name	Open Interval (ft bls) R	Distance from APT production well (ft)	Constructed By	Start Date	Complete Date	Status	WCP#
23242 665203 726894 726932 665234 737521 737523 737522 737522 737523 737523 737523 737523 737523	23242 ROMP 119.5 COREHOLE 1 2665203 ROMP 119.5 COREHOLE 2 726894 ROMP 119.5 SURF AQ MONITOR 726932 ROMP 119.5 U FLDN AQ MONITOR 737521 ROMP 119.5 L FLDN AQ MONITOR 737521 ROMP 119.5 L FLDN AQ MONITOR 737524 ROMP 119.5 L FLDN AQ MONITOR (MARION 1 TRACT) 726934 ROMP 119.5 U FLDN AQ MONITOR (MARION 1 TRACT) 737522 ROMP 119.5 U FLDN AQ OB1 TEMP 737523 ROMP 119.5 U FLDN AQ OB2 TEMP 737524 ROMP 119.5 U FLDN AQ OB2 TEMP 737525 ROMP 119.5 U FLDN AQ OB2 TEMP 737525 ROMP 119.5 U FLDN AQ OB3 TEMP 737525 ROMP 119.5 S-INCH MARION 1 ADDITION 782354 ROMP 119.5 8-INCH MARION 1 ADDITION	CH1 CH2 CH2 MW1 MW3 MW3 MW4 OB1 OB1 OB3 WS	100-1,207 1,003-1,466 3-10 55-252 510-540 1,003-1,420 56-216 55-601 110-246 110-220 110-250 45-107 62-72	NA NA NA 102 NA 2230 0 0 308 298 298 298 NA NA NA NA NA NA NA NA NA NA NA NA NA	SWFWMD/DDC DDC/SWFWMD DDC DDC DDC/SWFWMD DDC/SWFWMD Michael Bruce DDC/SWFWMD CWD/Toomer CWD/Toomer CWD/Toomer CWD/Toomer CWD/Toomer SWFWMD Raymond E. McNeil	3/1/2005 10/24/2007 4/7/2005 1/8/2008 11/21/2007 10/24/2007 4/6/1993 9/29/2006 6/8/2007 6/8/2007	10/23/2007 Plugged 9/18/2008 Inactive 4/7/2005 Active 11/17/2008 Active 9/18/2008 Active 4/24/1993 Active 10/20/2006 Inactive 11/16/2007 Inactive 11/16/2007 Inactive 11/16/2007 Inactive 6/20/1996 Plugged 4/22/1995 Plugged	Plugged 7 Inactive 7 Active 7 Active 7 Active 7 Active 7 Inactive	10/23/2007 Plugged 715020, 721626, 767113 3/18/2008 Inactive 767430, 772916 4/7/2008 Active 767431 1/8/2008 Active 767433 3/18/2008 Active 767433 3/18/2008 Active 767430, 772916 4/24/1993 Active 767430, 772916 11/16/2007 Inactive 748612 11/16/2007 Inactive 761670, 766901 11/16/2007 Inactive 761670, 766904 3/7/2005 Inactive 761670, 766904 3/7/2005 Inactive 761670, 766904 11/16/2007 Inactive 761670, 769904 11/16/2007 Inactive 761670, 769904

Also, a drilling water-supply well (DRILLING WATER SUP-PLY) installed by the District to facilitate coring operations will remain onsite indefinitely as an emergency water supply for District land management staff (figure 2). Well construction as-built diagrams are presented in appendix B and a summary of well construction details is presented in table 1. Additional information about well construction and data collection is available online through the District's WMIS.

As a result of adverse drilling conditions associated with rock wall collapse, the UDR 200 rig was unable to continue exploratory coring beyond 1,466 feet bls nor remove rock wall "fall-in" debris from the bottom 260 feet of the second core hole. However, this core hole was constructed with 6-inch PVC casing set at 1,003 feet bls and drilled out to 1,150 feet where deep exploratory coring was initiated. This design allowed the final configuration of the core hole to remain as a long-term Lower Floridan aquifer below middle confining unit II monitor well.

Multiple drilling problems were encountered during construction of the three Upper Floridan aquifer temporary observation wells (OB1, OB2, and OB3) and the original drilling contractor was unable to satisfactorily complete any of the three wells using traditional rotary drilling methods. All three wells ultimately required the assistance of a second contractor with a cable-tool rig to complete the wells.

At OB1, the original contractor drove 6-inch diameter steel surface casing to 52 feet bls and drilled out the open interval utilizing reverse-air rotary methods to 210 feet bls but was unable to clear the borehole of cuttings and dredging sand that halted further advancement. Then, the surface casing was driven to 99 feet bls with a 5-foot cement grout under-ream from 94 to 99 feet bls. The casing was drilled out and the open interval was drilled to 246 feet bls before the right side of the rig sank approximately 2 feet in a developing surface depression and the rig was pulled off the well. A second contractor with a cable-tool rig was mobilized to the well and was able to bail out the cuttings to the total depth of 246 feet and install a 2-inch PVC screen and blank casing string with a sand filter pack to complete the well.

At OB2, the original contractor was able to drive 6-inch steel surface casing to 61 feet bls and drill out the open interval to 220 feet bls using reverse-air rotary methods before the casing seat failed causing a small surface depression to develop at the well head. The surface casing slid down approximately 2 feet and the rig started to settle slightly into the depression as weight increased on the drill string. The rig was disconnected from drill string, moved off the well, and a small crane was used to extract the drill string the following day. The cable-tool contractor was mobilized to the well and was able to drive the surface casing an additional 42 feet to 103 feet bls and bail out the cuttings to the total depth of 220

feet bls. They then installed a 2-inch PVC screen and blank casing string with a sand filter pack to complete the well.

At OB3, the original contractor was able to drive 6-inch steel surface casing to 107 feet bls with a 5-foot cement grout under-ream from 102 to 107 feet bls. The casing was drilled out and the open interval drilled to the total depth of 250 feet bls but a later tag indicated significant backfill at the bottom of the borehole. The cable-tool contractor was mobilized to the well and was able to bail out the cuttings to the total depth of 250 feet bls and install a 2-inch PVC screen and blank casing string with a sand filter pack to complete the well.

Geology

The geologic characterization of the site is based on the combined descriptions of two separate exploratory core holes with 47 feet of overlap between the bottom of core hole 1 and the top of core hole 2. The geology in the vicinity of the ROMP 119.5 well site consists of thick sequences of consolidated Tertiary Period carbonates overlain by a relatively thin veneer of unconsolidated, Quaternary Period clastics. The unconsolidated clastics are typically marine terrace deposits resulting from numerous high and low sea-level stands during glacial and interglacial periods (Faulkner, 1973).

The area can be described as covered-karst terrain characterized by high groundwater recharge resulting in appreciable dissolution and subsidence of the shallow limestone surface. Active karstification causes the surface of vertically persistent carbonates (top of limestone) to become highly corroded and irregular with limestone pinnacles and boulders common. This interval of highly weathered limestone between the overlying unconsolidated clastic sediments and underlying main mass of largely unweathered bedrock is referred to as epikarst. Within core hole 1, the top of limestone encountered at 16 feet bls was essentially carbonate mud as a result of intense weathering. The first occurrence limestone with evident induration occurred at approximately 23 feet bls. Top of limestone in the vicinity of this well site is estimated to range between 16 and 30 feet bls based on observations during core drilling and well construction. Clayey sands overlying the limestone may be perforated by sand-filled vertical channels where groundwater recharge has dissolved and removed underlying carbonate material allowing the unconsolidated clastics to slump downward. Active karstification of the shallow carbonates at the well site is evidenced by weathered, poorly indurated limestones and dolostones extending to about 85 feet bls in the core hole. Core recoveries in this interval were less than 50 percent. Below 85 feet, the carbonates show moderate induration with core recoveries exceeding 50 percent. Persistent interstitial evaporitic minerals were encountered from 623 to 981 feet bls significantly reducing porosity. Fossiliferous packstones and grainstones with little to no evaporites

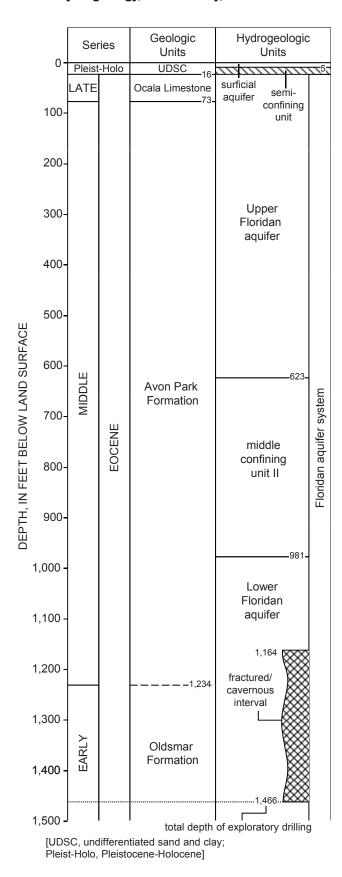


Figure 3. Stratigraphic column detailing the hydrogeologic setting of the ROMP 119.5 well site in Marion County, Florida.

are present from 981 to 1,164 feet bls. Below 1,164 feet bls, vuggy and cavernous packstones and dolostones with appreciable fracturing dominate and continue to the total depth of exploration at 1,466 feet bls.

The geologic formations encountered at the ROMP 119.5 well site include, in ascending order, the Oldsmar Formation, Avon Park Formation, Ocala Limestone, and undifferentiated sands and clays. A stratigraphic column detailing the local hydrogeologic setting in the vicinity of the well site is depicted in figure 3. The lithologic logs from core holes 1 and 2 are presented in appendices C1 and C2, respectively. Digital photographs of the lithologic core samples are presented in appendix D. The textural terms used to characterize carbonate rocks are based on the classification system of Dunham (1962).

Oldsmar Formation (Early Eocene)

At the ROMP 119.5 well site, the Oldsmar Formation is present from 1,234 feet bls to beyond the total depth of exploration at 1,466 feet bls. The contact between the Oldsmar and the overlying Avon Park appears conformable and is difficult to precisely identify. The top of the Oldsmar Formation is picked at the top of a white to light yellowish-gray, moderately indurated, packstone below a light olive gray to yellowish-brown, well indurated, anhedral dolostone. No index fossils were observed to aid in placement of the contact. Core recovery was approximately 51 percent in the Oldsmar Formation because of the fractured nature of the carbonates.

The Oldsmar Formation consists of vellowish-brown anhedral dolostones with less frequent yellowish-gray limestones (packstones). The dolostones that dominate the Oldsmar Formation are very-fine grained to microcrystalline, well to very well indurated, anhedral, and highly dolomitized. Subhedral to euhedral dolomite, cloudy-white quartz, and calcite crystal growth frequently lines the walls of vugs and open fractures. Some vugs are completely quartz-filled leaving nodules nearly 1 inch across. Some thin, dark organic seams and organic silts partly filling some voids were noted. Evaporite sediments are not present within the Oldsmar Formation. The interval from 1,365 to 1,396 feet bls is a combination of well-indurated anhedral dolostone banded with poorly consolidated medium-grained sucrosic dolosand. The less frequent packstone beds are generally fine-grained and well indurated with less than 10 percent dolomite alteration. The largest packstone bed was encountered at the top of the formation from 1,234 to 1,267 feet bls. Smaller packstone beds are present from 1,276 to 1,277 and 1,356 to 1,365 feet bls. Fossils observed within this formation are rare due to obliteration by dolomitization

Extensive vugular, cavernous, and fracture porosity occurs throughout the Oldsmar Formation at the ROMP 119.5 well site. Vugular porosity is most prevalent from 1,234 to

1,317 feet bls. Vugs range in size from pin-point to megavugs up to 4 inches across. The texture of many vug walls suggest past infilling and subsequent dissolution of nodular evaporites. Cavities (voids greater than 6 inches across) are common throughout the unit as indicated by numerous 1-2 foot bit drops, fast drilling rates, and low core recovery. Appreciable sand and gravel debris was observed in the discharge while airlift developing between core runs where the bit dropped, suggesting that the cavities may contain unconsolidated material. A large bit drop was reported by the driller between approximately 1,257 and 1,267 feet bls where near "free-fall" of the drill bit resulted with no core recovery. Fractures ranging from thin joints with little or no opening to wider solution channels persisted from the top of this formation to the total depth of exploration. Fractures appear to be preferentially oriented at roughly 30 degrees off vertical. Fractures and solution channels are likely to intersect and connect cavities. The unstable nature of this interval made geophysical logging difficult and only the caliper and gamma-ray tools were successfully run with steel working casing set at 1,161 feet bls. The caliper log confirms that the 3-inch nominal core hole is highly variable throughout the unit with peaks ranging up to 10 inches in diameter (appendix E, figure E3).

Miller (1986) discusses and maps a well-known unit of highly fractured and cavernous dolostones within the Lower Floridan aguifer of southern Florida historically termed the "Boulder Zone". The term was originally coined by early Florida drillers to describe the rough bit action and slow drilling encountered within this unit that mimics the effect of drilling through boulders. The "boulders" are actually produced by cavity roof breakage by the drill bit and persistent borehole wall collapses of fractured dolostones. The frequent collapses dump large, typically angular pieces of dolostone down hole that are subsequently rolled and rounded by the drill bit and rarely reflect the in-situ character of the formation. This is precisely the scenario encountered while coring the fractured interval at the ROMP 119.5 well site. Constant dredging or re-drilling of rock that continuously fell into the core hole from fractured rock-wall collapses made clearing the core hole of debris between core runs extremely difficult and time-consuming which ultimately led to early cessation of exploratory coring.

Miller (1986) further discusses that a "boulder zone" represents "... a fairly thick horizon of large-scale solution-produced openings that are developed, like modern cave systems, primarily parallel to bedding planes at several different levels over a vertical span that may reach several hundred feet." Data have revealed that these levels are usually connected by vertical solution fractures that can develop into vertical "pipes" when enlarged by dissolution. Intersecting such a pipe while drilling would likely be accompanied by a large bit drop that could be misidentified as a massive cavern (Miller, 1986). Based on this explanation, it is probable that the large bit drop from approximately 1,257 to 1,267 feet bls at the ROMP 119.5

well site was the result of the bit intersecting one of these vertical pipes. This bit-drop coincides with a large kick in the caliper log representing an approximately 10-inch diameter borehole.

Since the regional extent of the fractured and cavernous interval at the ROMP 119.5 well site is unknown, the interval is herein identified informally as a "fractured/cavernous interval" (figure 3). This identification is in accordance with Miller's (1986) assertion that although a "boulder zone" is not always laterally extensive and/or stratigraphically limited, it still may be recognized in an informal "operational unit" sense.

Avon Park Formation (Middle Eocene)

At the ROMP 119.5 well site, the Avon Park Formation is present from a depth of 73 to 1,234 feet bls. The Avon Park Formation consists of yellowish-gray to yellowish-brown dolostones with less frequent interbedded yellowish-gray limestones (wackestones, packstones, and grainstones) of varying degrees of dolomitization and minor clay beds. Organics are present throughout the unit from laminations to beds up to 5 feet. Sedimentary structures encountered include abundant laminations, bioturbation, and some mottling. Porosity within this formation is primarily intergranular and to a lesser degree pin-point vugs and fossil molds. Porosity decreases appreciably between 623 and 981 feet bls because of the presence of intergranular, vug-filling, and thin interbedded evaporites. Common fossils include benthic foraminifera, echinoids, and mollusks (pelecypods, gastropods). Index fossils identified in this unit include Cushmania americana (formerly Dictyoconus americanus) (F), Fabularia vaughani (F), and Neolaganum dalli (E). The transition between the Avon Park Formation and the overlying Ocala Limestone is disconformable and is picked at the top of a medium gray, poorly indurated, fossiliferous, subhedral dolostone containing the foraminifera Cushmania Americana and Fabiana cubensis. The overlying Ocala Limestone stratum is a yellowish-gray, poorly indurated, fossiliferous packstone containing the foraminifera Amphistegina pinarensis cosdeni. The transition from Ocala Limestone to Avon Park Formation occurs with certainty within the interval from 70 to 75 feet bls, most likely the lower portion, but is not exactly discernable due to poor recovery of the core run. As such, the contact was mutually selected at 73 feet bls by both FGS and District staff. As is typical for this formation, the upper contact lies just above a sequence of clay and organic-rich sediments that coincide with a substantial gamma-ray peak between 80 and 90 feet bls (appendix E, figure E1) (Arthur, 2008). Core recovery within the Avon Park Formation was approximately 83 percent.

The upper portion of the Avon Park Formation from 75 to 623 feet bls consists of dolostones and interbedded, low alteration, dolomitic mudstones and wackestones. The interval

from 75 to 225 feet bls is yellowish-gray to yellowish-brown, very fine to microcrystalline, poorly to moderately indurated, subhedral, completely altered dolostone. Porosity in this interval is intergranular and pin-point vugular with some moldic contribution and is estimated at 10 percent. However, some fracturing occurs between 210 and 225 feet bls that increases porosity to an estimated 20 or 30 percent. From 225 to 470 feet bls, the dolostones become less altered, more anhedral, and there is an increase of interbedded low alteration dolomitic mudstones and wackestones. Induration continues to be poor to moderate. Porosity in this interval increases to an estimated 14 percent and again is because of intergranular and pin-point vugular porosity with some moldic contribution. The interval from 470 to 623 feet bls is a mixture of alternating mudstones/wackestones, dolostones, and interbedded sandstone/clays. Organic content, silt and clay laminations, fossil molds, and bioturbation are common throughout the interval. The mudstones and wackestones range from white to grayish orange, microcrystalline, and moderately to well indurated. The dolostones are yellowish-brown, microcrystalline, well indurated, subhedral, and moderately to highly dolomitized. Porosity increases in this interval and is estimated to be 15 to 20 percent and is the result of larger vugs, increased molds, and intergranular pore space. Accessory minerals include calcite, quartz, organics, and some chert. Euhedral to subhedral calcite and quartz is frequently found lining walls of molds and vugs. An approximately 25-feet thick bed of grayish orange quartz sandstone and clay occurs between 498 and 523 feet bls. The sandstone quartz grains are coated and/ or cemented with subhedral to euhedral calcite of varying amounts. Intergranular porosity of this bed ranges from 1 to 45 percent depending on the degree of cementation.

The gamma-ray curve from 75 to 623 feet bls overall is generally constant at approximately 20 to 25 counts per second with the exception of substantial gamma-ray peaks at 85, 223, and 505 feet bls that correspond to increases in interstitial or bedded organics and/or clays (appendix E, figure E2). The resistivity curves across this interval show little variation with the exception of two sections that show moderate increases in resistivity. The first section from 190 to 245 feet bls ranges between approximately 1,000 and 2,000 ohm-meters on the 16 and 64-inch normal resistivity curves and coincides with dolostones of increased induration and recrystallization along with increased moldic and fracture porosity. This first section also corresponds with frequently alternating peaks and troughs on the caliper log caused by the fractures. The second section from 505 to 600 feet bls ranges between approximately 500 and 1,000 ohm-meters on the 16 and 64-inch normal resistivity curves and coincides with well indurated, highly recrystallized limestones. The single-point resistance curve for both sections is subdued relative to the 16 and 64-inch normal resistivity curves because the single point resistance tool is essentially measuring the resistance of the borehole fluid for boreholes larger than 5 inches in diameter (Collier, 1993).

The middle portion of the Avon Park Formation, from 623 to 981 feet bls, consists of yellowish-brown to yellowgray, microcrystalline to cryptocrystalline, well indurated, anhedral, highly to completely altered dolostone. Appreciable intergranular and intercrystalline gypsum, anhydrite, and chert as well as nodular and interbedded deposits are present throughout this interval. Some evaporite beds are up to 3 feet thick. Fossil molds and fragments were observed but mostly unidentifiable because of dolomite alteration. Porosity of the entire interval is appreciably reduced as a result of partial to complete evaporite and siliceous infilling of intergranular, intercrystalline, and vugular pore space. The induration and porosity from 623 to 787 feet bls is relatively consistent. Induration is good and porosity is estimated at 2 percent in this interval. Induration and porosity are more variable in the interval from 787 to 981 feet bls with more variable amounts of gypsum, anhydrite, chert, and organics within the dolostones. Induration ranges from poor to good and porosity fluctuates near 8 percent. The lithologic variability of this interval is reflected by broad, alternating peaks and troughs on the 16 and 64-inch resistivity curves (appendix E, figure E2). The significantly lower responses on the corresponding singlepoint resistance curve are an effect of degrading borehole water quality with depth.

The lower portion of the Avon Park Formation, from 981 to 1,234 feet bls, consists of grayish-orange, fossiliferous, microcrystalline to fine, moderately to well indurated, fossiliferous packstone/grainstone and yellowish-brown, subhedral, highly to completely altered dolostones with the textural equivalent of packstone/grainstone. Fossils include benthic foraminifera, echinoids, and mollusks (pelecypods, gastropods). High concentrations of miliolids (foraminifera) were observed in the fossiliferous grainstones throughout this interval. Specific index fossils identified include Cushmania americana (F), Fabularia vaughani (F), and Neolaganum dalli (E). Accessory chert and organics are common throughout the interval. Appreciable chert beds were encountered from 1,030 to 1,044 feet bls. Porosity within this interval is estimated at 20 to 25 percent but increases substantially below 1,164 feet bls because of the onset of appreciable fracture and vugular porosity. This bottom 70 feet of the Avon Park Formation represents the upper part of the "fractured/cavernous interval" described earlier (figure 3).

Ocala Limestone (Late Eocene)

At the ROMP 119.5 well site, the Ocala Limestone is present from 16 to 73 feet bls. The uppermost part from 16 to 23 feet bls is highly weathered, soft, yellowish-gray, fine-grained, and very poorly indurated to unconsolidated packstone. The middle part from 23 to 50 feet bls is mostly a very pale orange to yellowish-gray, fine to medium-grained, poorly indurated and weathered, fossiliferous grainstone. The lower part from 50 to 75 feet bls is a medium gray, microcrystalline, poorly indurated, anhedral, highly altered, fossiliferous dolostone. Fossil fragments and molds encountered in the Ocala Limestone include numerous benthic foraminifera, echinoids, mollusks, bryozoa, and coral. Specific index fossils include Nummulites vanderstoki (F) Amphistegina pinarensis cosdeni (F) and Periarchus lyelli floridanus (E). Porosity of the Ocala Limestone is intergranular and moldic and is estimated to be from 20 to 25 percent. The contact between the Ocala Limestone and overlying undifferentiated sands and clays is disconformable and is picked at the top of a pale-orange to yellowish-gray, fine-grained, poorly indurated and highly weathered packstone containing the foraminifera Amphistegina pinarensis cosdeni. The overlying stratum is yellowish-gray, unconsolidated, fine-grained, clayey quartz sand with approximately 20 percent clay. The gamma-ray intensity within the Ocala Limestone is consistently subdued but slightly higher than the underlying Avon Park Formation (appendix E, figures E1 and E2). Core recovery was approximately 28 percent in the Ocala Limestone because of the soft, weathered nature of the carbonates.

Undifferentiated Sands and Clays (Pleistocene-Holocene)

At the ROMP 119.5 well site, undifferentiated sands and clays are present from land surface to 16 feet bls. The interval from land surface to 5 feet bls is a yellowish-gray, fine-grained, unconsolidated quartz sand. Porosity in this interval is intergranular and estimated at 30 percent. Trace amounts of limonite and other possible redoximorphic features were observed at roughly 3 to 4 feet bls that may indicate the seasonal high groundwater table. The bottom portion of the unit, from 5 to 16 feet bls, is a yellowish-gray, fine-grained, unconsolidated quartz sand with an estimated 20 percent clay content. Iron staining was observed below 6 feet bls. Effective porosity in the bottom portion is also intergranular but is estimated to be less than 5 percent as a result of increased clay content. The bottom portion corresponds well with an appreciable gamma-ray peak as a result of the increased clay content (appendix E, figure E1). Core recovery in the undifferentiated sands and clays was approximately 38 percent.

Hydrogeology

The hydrogeologic units at the ROMP 119.5 well site were delineated based results of 16 slug tests conducted during exploratory core drilling and testing, as well as lithologic, water level, water quality, specific capacity, APT, and geophysical log data. A surficial aquifer and the Floridan aquifer system were identified at the well site. The surficial aquifer is separated from the Floridan aquifer system by a semiconfining unit and the Floridan aquifer system is divided into the Upper Floridan aquifer and the Lower Floridan aquifer, separated by the middle confining unit II (Miller, 1986) (figure

3). The naming convention used for the Floridan aquifer system in this report is consistent with aquifer nomenclature guidelines proposed by Laney and Davidson (1986) and the North American Stratigraphic Code (2005). A comparison of the Floridan aquifer system nomenclature used in this report (SWFWMD nomenclature that is not site-specific) and previously published reports is presented in figure 4.

The horizontal hydraulic conductivity (herein referred to as hydraulic conductivity) estimates obtained from slug testing may be underestimated because of certain unavoidable sources of error identified and discussed in appendix A. Despite some potential inaccuracy, these estimates are still useful in identifying relative changes in hydraulic conductivity with depth. It should also be noted that that a packer assembly was not deployed for two of the slug tests. The absence of a packer orifice restriction for these tests could contribute to higher estimates of hydraulic conductivity relative to other tests. Details and results of individual slug tests including hydraulic conductivity estimates, static groundwater water levels, test initiation methods, and analytical solutions used, are summarized in table 2. A graph of estimated hydraulic conductivity with depth from slug tests is presented in figure 5. Slug-test field data acquisition sheets are located in appendix F. Analytical curve-match solutions for all slug tests are presented in appendix G.

During the exploratory core drilling and testing phase, static water level data were collected each workday morning prior to work commencing in the composite (non-isolated interval) core hole as well as the surficial aguifer (MW1), drilling water supply (WS), Upper Floridan aguifer (MW2), Upper Floridan aguifer sulfate (MW3), and the Marion 1 Tract Upper Floridan aquifer monitor well (MW5) (appendix H, table H1). Additionally, discrete-interval static water levels were recorded each time the formation packer assembly was deployed for water quality and hydraulic testing in the core hole (table 2). Although discrete-interval water levels were not collected simultaneously (collected during core drilling between March 10 and August 1, 2005), they still provide a relative profile of water level changes with depth (figure 5). Simultaneous static water levels recorded from monitor wells completed in each aguifer at the ROMP 119.5 well site on May 1, 2010 confirm water level decreases with each consecutively deeper aquifer indicating a recharging hydrologic system (table 3).

A constant-rate APT was conducted to estimate hydraulic parameters for the Upper Floridan aquifer at the ROMP 119.5 well site. Details and results of the APT are discussed in the Upper Floridan aquifer subsection below. APT field data acquisition sheets are presented in appendix I, and curve-match analyses for the Upper Floridan aquifer APT are presented in appendix J.

STRINGFIELD 1936	PARKER AND OTHERS 1955	STRINGFIELD 1966		MILLER 1982		BUSH 1982		MILLER 1986		REESE AND RICHARDSON 2007	_	ARTHUR AND OTHERS 2008		THIS PUBLICATION
confining unit	confining unit	confining unit	C	confining unit	(confining unit		confining unit		confining unit		confining unit		confining unit
chief water-bearing artesian formations	Floridan aquifer	principal artesian	n					Upper		Lower Hawthorn producing zone Upper Floridan aquifer		Upper		Suwannee permeable zone in b zone
		aquifer	Fertiary limestone aquifer system	permeable zone	Tertiary limestone aquifer	Upper permeable zone	Floridan aquifer system	Floridan aquifer	Floridan aquifer system	middle confining unit 1 Avon Park permeable zone	aquifer system	Floridan aquifer	aquifer system	Ocala low- permeability zone Avon Park permeable
			iary limest		Tertiary lin		Floridan		Floridan	permeable zone	Floridan aquifer		Floridan aquifer	zone
			Tert	less permeable zone		Intra-aquifer low-permeablity zone		middle confining unit (I, II, or VI)		middle confining unit 2		Middle Floridan confining unit		middle confining unit (I, II, or VI)
				permeable zone		Lower permeable zone		Lower Floridan aquifer		Lower Floridan aquifer		Lower Floridan aquifer		Lower Floridan aquifer (below middle confining unit I, II, or VI)
			(confining unit		confining unit		confining unit		confining unit		confining unit		confining unit

[Terms shown are for hydrogeologic units present within the Southwest Florida Water Management District]

Figure 4. Nomenclature of the Floridan aquifer system used for the ROMP 119.5 well site compared to names in previous reports.

Table 2. Summary of core hole slug test results at the ROMP 119.5 well site in Marion County, Florida

[No., number; ft, feet; bls, below land surface; ft/d, feet per day; Ls., limestone; Fm., formation; U FLDN, Upper Floridan aquifer; MCU II, middle confining unit II; L FLDN AQ, Lower Floridan aquifer; shaded records indicate slug tests from middle confining unit II; graphs of hydraulic conductivity and groundwater levels are shown in figure 5; slug test curve-match analyses are in Appendix F]



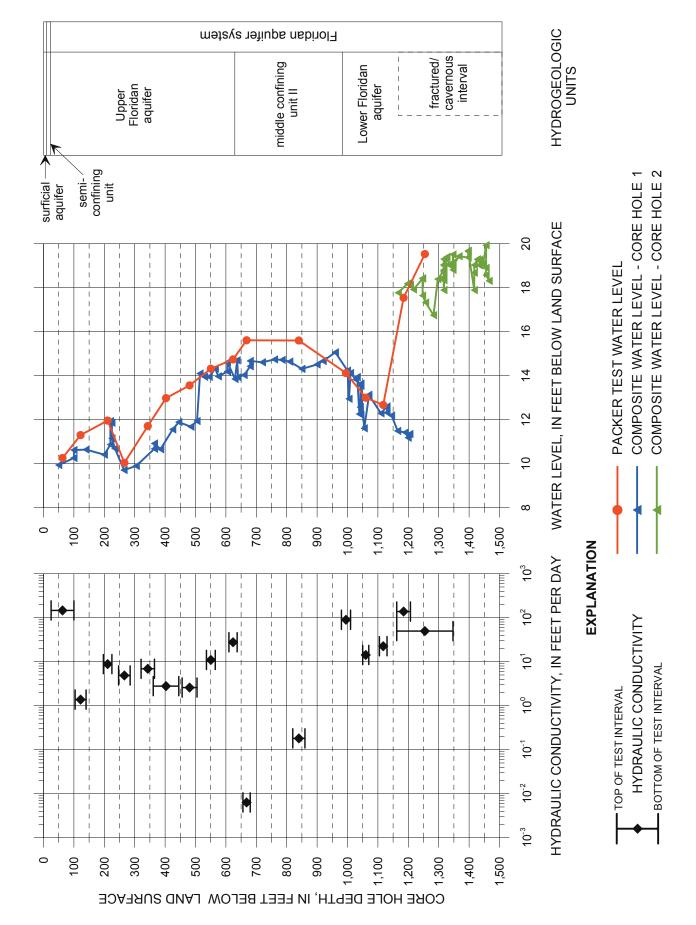


Figure 5. Hydraulic conductivity estimates and static water levels with depth collected during exploratory core drilling and testing at the ROMP 119.5 well site in Marion County, Florida.

Table 3. Static water levels from completed monitor wells at the ROMP 119.5 well site in Marion County, Florida

[ft, feet; bls, below land surface; NAVD88, North American Vertical Datum of 1988; static water level elevations are daily aggregates; SURF AQ, surficial aquifer; U FLDN AQ, Upper Floridan aquifer; L FLDN AQ, Lower Floridan aquifer; well locations are shown in figure 2; well as-built diagrams are in Appendix B]

District Site Name	District Alternate ID	Open Interval (ft bls)	Date	Static Water Level Elevation (ft NAVD88)
ROMP 119.5 SURF AQ MONITOR	(MW1)	3-10	5/1/2010	DRY
ROMP 119.5 U FLDN AQ MONITOR	(MW2)	55-252	5/1/2010	48.70
ROMP 119.5 U FLDN AQ MONITOR (MARION 1 TRACT	(MW5)	56-216	5/1/2010	48.35
ROMP 119.5 U FLDN AQ SULFATE MONITOR	(MW3)	510-540	5/1/2010	47.05
ROMP 119.5 L FLDN AQ MONITOR	(MW4)	1,003-1,420	5/1/2010	46.77

Surficial Aquifer

At the ROMP 119.5 well site, the surficial aquifer is the uppermost hydrologic unit and is contained within unconsolidated fine-grained quartz sand present from land surface to approximately 5 feet bls within the undifferentiated sand and clay deposits. The surficial aquifer is unconfined and its upper boundary is defined by the water table, but was dry for much of the period of investigation. Trace amounts of limonite and other possible redoximorphic features observed between 3 and 5 feet bls suggest periodic saturated periods above 5 feet bls. Below 5 feet bls, clay content increases to approximately 20 percent, decreasing permeability and forming basal confinement for the surficial aquifer.

The only static water levels recorded in the completed surficial monitor well (MW1) were manual readings during shallow exploratory coring from March through August 2005 (appendix H, table H1). The surficial monitor well was dry throughout deep exploratory coring from April through September 2008, and when a continuous recorder was installed in April 2010 to present. The manual water level measurements collected in 2005 closely matched water levels from the drilling water supply well that penetrates 91 feet below the top of the Upper Floridan aguifer. During this brief period, slight water level differences between these wells appeared to coincide with recorded rainfall events and tended to re-align shortly thereafter. However, these small water level differences were difficult to accurately interpret without continuous recorders or professionally surveyed measuring points. A more accurate interpretation of the interaction between the surficial and Upper Floridan aquifers will be possible once water levels reappear in the surficial monitor and can be compared with other long-term monitor wells. Locally, the surficial aquifer appears to contain water on a seasonal basis as a function of rainfall. No hydraulic testing was conducted within this unit.

Semi-Confining Unit

At the ROMP 119.5 well site, clayey sand sediments within the undifferentiated sand and clay deposits from 5 to 16 feet bls form a low permeability unit that impedes downward flow of water from the surficial aquifer to the Upper Floridan aguifer below. However, the lateral contiguity of this unit beyond the vicinity of the well site is unclear. Within the regional groundwater basin, the confining unit is often discontinuous and/or breached by solution features, allowing groundwater to directly infiltrate the Upper Floridan aquifer (Southwest Florida Water Management District, 1987). At the site-specific scale of this investigation, the presence of low permeability surficial sediments implies some local restriction of vertical flow that creates partial confinement of the Upper Floridan aguifer. It is likely, however, that these confining sediments are perforated to some degree by buried karst features that create preferential pathways for vertical flow or karst drains. This results in a semi-confining unit that acts to slow recharge to the Upper Floridan aquifer.

Floridan Aquifer System

At the ROMP 119.5 well site, the Floridan aquifer system underlies the surficial aquifer and extends from 16 feet bls to beyond the total depth of exploration of 1,466 feet bls. The aquifer system is divided into the Upper and Lower Floridan aquifers, separated by a thick sequence of low permeability evaporitic carbonates referred to as middle confining unit II (Miller, 1986). The Upper Floridan aquifer has higher groundwater capacities and yields better water quality than the Lower Floridan aquifer making it the major source of water for consumptive use in the groundwater basin (Southwest Florida Water Management District, 1987).

Upper Floridan Aquifer

At the ROMP 119.5 well site, the top of the Upper Floridan aquifer coincides with the top of the Ocala Limestone at 16 feet bls. The base of the Upper Floridan aqui-

fer occurs at 623 feet bls at the top of vertically persistent interstitial evaporites within the Avon Park Formation (figure 3). The limestone contact at 16 feet bls is highly weathered and circulation of drilling fluids was lost at 17 feet bls during coring operations. This indicates an appreciable increase in permeability from the overlying clayey sand sediments of the semi-confining unit. Similar water levels recorded between the surficial and Upper Floridan aquifers for a brief period in 2005 suggest that discontinuities and/or perforations of the semi-confining unit may cause the Upper Floridan aguifer to at times exhibit apparent water-table conditions. However, occasional water level deviations between the aquifers during this period appeared to coincide with rainfall events. Therefore, in the context of regional studies, the Upper Floridan aguifer could be described as exhibiting unconfined to locally semi-confined conditions.

The uppermost 10 percent of the Upper Floridan aguifer, from 16 to 75 feet, corresponds with the Ocala Limestone and is appreciably more permeable than the remainder of the aquifer. One slug test was performed within this interval that yielded a hydraulic conductivity estimate of 150 ft/d (table 2). This slug test was performed without use of a packer assembly; the hydraulic conductivity estimate is therefore more representative (higher) because of the absence of a packer orifice restriction. Subsequent tests within the Upper Floridan aguifer required use of the packer assembly and were subjected to friction losses that can result in underestimation of hydraulic conductivity.

Eight additional slug tests were conducted within the Upper Floridan aquifer that yielded hydraulic conductivity estimates ranging from 1 ft/d to 28 ft/d (table 2). The geometric mean of hydraulic conductivity estimates for the entire Upper Floridan aquifer is 8 ft/d. The geometric rather than arithmetic mean is calculated because hydraulic conductivities within a given hydrostratigraphic unit typically exhibit lognormal distributions (Fetter, 1994). Subsequently, the geometric mean is more representative of a "typical" value for a log-normal distribution (Helsel and Gilroy, 2006). However, at this site where the uppermost 10 percent of the Upper Floridan aguifer is appreciably more permeable than the remainder of the unit, the arithmetic average may be more representative of the entire aquifer because the geometric mean tends to minimize the effects of data outliers. The arithmetic mean of hydraulic conductivity estimates for the entire Upper Floridan aquifer is 24 ft/d. Two other intervals within the Avon Park portion of the Upper Floridan aguifer show increased permeability. The interval from roughly 210 to 225 feet bls is a moderately fractured dolostone that yielded a hydraulic conductivity of 9 ft/d. The interval from 470 to 623 feet bls yielded hydraulic conductivity estimates of 11 and 28 ft/d that likely results from an increase in vugular and moldic porosity.

Water levels progressively declined with depth during core drilling of the Upper Floridan aquifer (figure 5, table 2, and appendix H, table H1). Water levels dropped approximately 4.5 feet from the top to the bottom of the aquifer with the exception of a distinct rise of approximately 2 feet in the interval from 247 to 285 feet bls (figure 5 and table 2). This test interval is near the top of an interval of higher porosity (14) percent) dolostones from 225 to 470 feet bls (appendix C1).

A constant-rate APT was conducted in the Upper Floridan aguifer for 72 hours between May 4, 2009, and May 7, 2009. The Upper Floridan aquifer production well was pumped at an average rate of 2,960 gpm using a 10-inch turbine lineshaft diesel pump with intake bowels set at 80 feet bls. The groundwater was pumped through approximately 2,000 feet of 10-inch aluminum irrigation pipe to the discharge point in the northeastern portion of Ross Pond to prevent recharge of the Upper Floridan aguifer during the APT. Ross Pond was completely dry at the time pumping began. Pumping began after 14 days of background data collection on May 4, 2009, at 12:52 PM and was stopped at 12:06 PM on May 7, 2009 (figure 6). Recovery data were collected for 6 days after cessation of pumping. In addition to the production well, six observation wells open to the Upper Floridan aguifer were monitored and analyzed to estimate hydraulic parameters of the aquifer in the vicinity of the well site (table 4). Field data acquisition sheets from the Upper Floridan aquifer APT are provided in appendix I.

Maximum drawdown in the production well was held at approximately 24 feet despite some late-time fluctuations caused by mechanical issues with the pump's fuel filter during roughly the last 22 hours of pumping. During this time, the pump's revolutions per minute (rpm) would periodically drop for a few seconds before rebounding back to the original rate. District drilling staff was instrumental and highly resourceful in keeping the pump rate constant as much as possible for the scheduled 72 hours. Momentary pumping reductions can be seen on the hydrograph as upward water level spikes in later time (figure 6). Analysis of the late-time data was unaffected by these pumping reductions because the real-time, highfrequency discharge measurements were recorded with a data logger during the APT and incorporated into the analytical solution. As a result, the real-time discharge fluctuations are accounted for when generating the theoretical type curves used for observational curve matches. Maximum drawdown in the observation wells ranged from approximately 7 feet nearest the production well (WS, 30 feet away), to approximately 0.5 feet furthest from the production well (MW5, 2,200 feet away).

An attempt was made to locate four of the six observation wells (WS, MW2, OB2, OB3) on a linear transect oriented east-southeast at approximately 110° azimuth (figure 2). Florea and others (2003) state that orientations of conduits in Briar Cave near Ocala are controlled by a sub-orthogonal fracture set with a principal axis of 200° and a secondary axis of 140°. Florea and others (2003) also state that this fracture

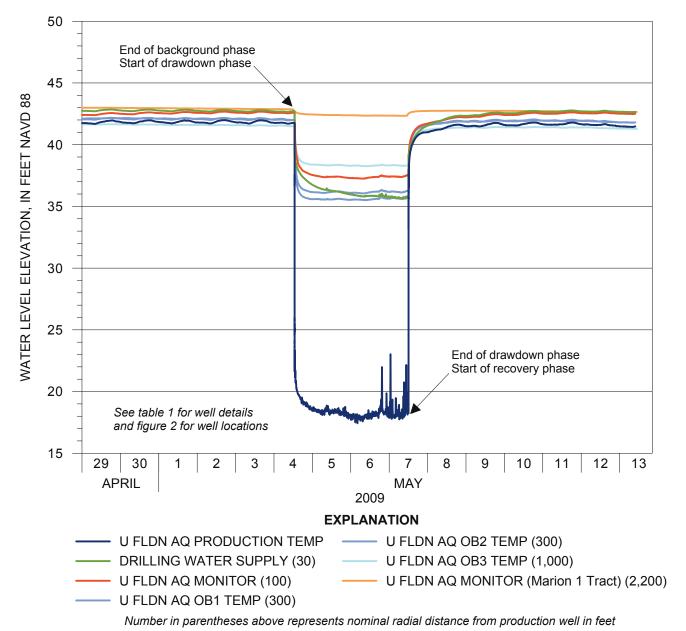


Figure 6. Hydrograph of Upper Floridan aquifer wells during the APT at the ROMP 119.5 well site in Marion County, Florida.

Table 4. Summary of Upper Floridan aquifer performance test (APT) results at the ROMP 119.5 well site in Marion County, Florida

[ft2/d, square feet per day; day-1, feet per day per foot; site alternate names from table 1; well locations are shown in figure 2; APT curve-match analyses are in Appendix I]

Analytical Solution	Ob	servatio A		ls Ana e Nam	-	(Site	Transmissivity	Storativity (unitless)	Leakance
	ws	MW2	OB1	OB2	OB3	MW5	(ft2/d)	(unitiess)	(day-1)
Theis (1935)/Hantush (1961)	X	X					76,000		
Theis (1935)/Hantush (1961)					X	X		0.003	
Distance-Drawdown	X	X				X	72,000	0.003	
Hantush-Jacob (1955)/Hantush (1964) without aquitard storage	X	X	X	X	X	X			0.005^{a}

^a Geometric mean of values from all observation wells analyzed individually.

set is common throughout the Florida peninsula and can be expected to reflect aquifer transmissivity structure. The transect could not be aligned with the principal axis of 200° without appreciably impinging woodlands because of limitations of the well site layout. However, the transect was aligned roughly perpendicular to the principal axis (110°) along the dirt trail leading to the well site. Observation wells along the transect (WS, MW2, OB2, OB3) were located at nominal radial distances of 30, 100, 300, and 1,000 feet respectively. These distances follow the recommended general rule of 10 times the radial distance for subsequent observation wells (Fetter, 1994). In an effort to test for effects of transmissivity anisotropy in the Upper Floridan aquifer, one duplicate observation well (OB1) was constructed at a nominal radial distance of 300 feet southwest of the production well at approximately 200°. An observation well of opportunity (MW5) was oriented due east (90°) of the production well at a nominal radial distance of 2,200 feet.

Because of drilling problems, three observation wells (OB1, OB2, and OB3) were unable to be constructed with an open interval including the uppermost portions of the Upper Floridan aquifer as originally designed (table 1). Consequently, significant partial penetration effects were observed in these wells during the APT that could not be corrected for due to the apparent heterogeneity of the Upper Floridan aguifer at this site (ie. the cased-off shallow portion is more permeable than the rest of the aquifer). Steady-state drawdown magnitudes in OB1, OB2, and OB3, at nominal radial distances from the production well of 300, 300, and 1,000 feet respectively, were abnormally similar to drawdown magnitudes from observation wells much closer to the production well (WS and MW2) at nominal radial distances of 30 and 100 feet respectively (Figure 6). As a result, observation data from these observation wells were subsequently excluded from some multi-well analyses.

All curve-match analyses are shown in appendix J. Both drawdown and recovery phase data were utilized in the analyses. Prior to analysis, observation well data were corrected for a declining regional water level trend delineated from 14 days of background and 6 days of recovery water level data in the Marion 1 Tract Upper Floridan aquifer monitor well (MW5). The Upper Floridan APT data from two observation wells closest to the production well (WS and MW2) at nominal distances of 30 and 100 feet respectively, were analyzed together in one curve-match solution to obtain a more reliable estimate of transmissivity (appendix J, figure J1). The curve-match analysis for these wells using the solution of Theis (1935)/ Hantush (1961) yielded a transmissivity value of 76,000 ft²/d (table 4). Data from two observation wells furthest from the production well (OB3 and MW5) at nominal distances of 1,000 and 2,200 feet respectively, were analyzed together in one curve-match solution to obtain a more reliable estimate of storativity (appendix J, figure J2). The curve-match analyses for these wells using the solution of Theis (1935)/Hantush

(1961) yielded a storativity of 0.003 (table 4). Because multiple observation wells were available, a distance-drawdown analysis of the APT data was also viable as a check on transmissivity and storativity estimates. The distance-drawdown analysis of three observation wells (WS, MW2, and MW5) yielded a transmissivity value of 72,000 ft²/d and a storativity of 0.003 at 1,000 minutes since the onset of pumping (appendix J, figure J3 and table 4). Storativity values for confined aguifers range from 0.005 or less (Fetter, 1994); therefore, storativity estimates from the APT fall very near the boundary between confined and semi-confined aguifers. All six observation wells were analyzed individually to estimate leakances (appendix J, figures J5 through J10). Leakance values estimated from individual observation well curve-match analyses yielded a geometric mean of 0.005 day⁻¹ (table 4). This value of leakance is typical of a leaky or semi-confining unit.

Diagnostic radial flow plots and derivative analyses of APT data are valuable tools in characterizing the type of aquifer present as well as specific boundary conditions that may be affecting a hydrologic system during an APT. The derivative signatures of the production well and closest observation wells strongly resemble a non-artesian response (appendix J, figures J4 through J6). However, this response is likely because of delayed yield resulting from dewatering of the limestone below the semi-confining unit, not because of dewatering surficial sediments above confinement. The surficial monitor well drilled to base of surficial sands at 10 feet bls was dry throughout the entire APT. Furthermore, the top of limestone with persistent induration occurred around 23 feet bls near the production well and the static water level in the production well prior to the test was approximately 19 feet bls. Maximum drawdown in the production well during the APT was approximately 25 feet or roughly 21 feet below the top of limestone. It should be stressed that although land surface is relatively flat in the vicinity of the well site, the limestone surface is probably quite irregular as evidenced by varying depths to top of limestone reported in driller's completion reports for wells constructed across this site ranging from 20 to 30 feet bls.

Diagnostic flow plots and derivative analyses of the Upper Floridan APT data at the ROMP 119.5 well site suggest that the Upper Floridan aquifer is locally semi-confined (leaky confining layer). Responses from observation wells reveal that as radial distances from the production well increase, derivative signatures progressively shift from a non-artesian response typical of aquifer dewatering to a clearly semiconfined, artesian response (appendix J, figures J4 through J10). This progressive shift is plausible since well responses at greater radial distances have increasingly smaller drawdown (less than a foot at 2,200 feet) and effects of dewatering expectedly diminish as drawdown ceases to fall below the top of permeable limestone. Effects of dewatering were no longer evident in observation well responses at nominal distances of 1,000 and 2,200 feet but instead reflect solely a semi-confined response (appendix J, figures J9 and J10). The observed leaky

contributions are attributed to vertical leakage from the less permeable sediments overlying permeable limestone.

In a study of recharge in a covered-karst terrain, Parker (1992) defines the term stage-dependent effective leakance as "A direct relationship between the stage of the water table in the source aguifer and the value of the effective leakance. The relationship causes the effective leakance to vary depending upon the prevailing hydrologic conditions, from a maximum at the high water-table stage to a minimum at the low stage". At lower stages, when the water table is at or slightly above a semi-confining unit with karst drains that breach less permeable sediments, the potential for horizontal flow in the unconfined aquifer towards these karst drains is minimized. Conversely, at higher stages with larger volumes of water within more permeable sediments, horizontal flow towards karst drains is maximized. LaRoche (2007) demonstrates that apparent leakance values obtained from an APT conducted at lower water-table stages at or below a semi-confining unit are less affected by karst drains and are minimum estimates of effective leakance. Consequently, leakance values generated from the Upper Floridan APT at the ROMP 119.5 well site (table 4) likely represent low-end estimates of effective leakance because of the dry hydrologic conditions during the APT. Effective leakance values could be significantly higher when wetter conditions are present.

Transmissivity values for observation wells OB1 and OB2 located at the same nominal 300 foot radial distance from the production well were nearly identical. The transmissivity value for OB1 located along the 200° principal fracture axis is 36,000 ft²/d and the transmissivity value for OB2 located perpendicular to the principal axis is 37,000 ft²/d. Although a more complex test design and analyses are required to adequately evaluate aquifer anisotropy from an APT, these results do suggest that the Upper Floridan aquifer is isotropic with respect to transmissivity in the vicinity of the well site.

Middle Confining Unit II

At the ROMP 119.5 well site, the middle confining unit II extends from 623 to 981 feet bls within vertically persistent interstitial evaporites of the Avon Park Formation. The unit was identified by an appreciable decrease in permeability caused by substantial infilling of interstitial porosity by evaporitic minerals as defined by Miller (1986). Two slug tests were conducted within the middle confining unit II that yielded hydraulic conductivity estimates of 0.01 and 0.2 ft/d (table 2). Water levels in the middle confining unit II dropped approximately 1 foot lower than the Upper Floridan aquifer and remained relatively constant with depth at approximately 15.6 feet bls (figure 5, table 2, and appendix H, table H1).

Lower Floridan Aquifer

At the ROMP 119.5 well site, the Lower Floridan aquifer below middle confining unit II, herein referred to as the Lower Floridan aquifer, extends from 981 feet bls within the Avon Park Formation to beyond the total depth of exploration of 1,466 feet bls. The unit was identified by a substantial increase in permeability and water level relative to the overlying middle confining unit II. Five slug tests were conducted within the entire explored portion of the Lower Floridan aquifer that yielded hydraulic conductivity estimates ranging from 14 to 140 ft/d (table 2) with a geometric mean of 46 ft/d. No APT was conducted in the Lower Floridan aquifer.

The upper portion of the Lower Floridan aquifer, from 981 to 1,164 feet bls, consists of medium to coarse grained fossiliferous grainstones with minor secondary permeability. Many of the fossil grains in this interval are concentrations of miliolid foraminifera. Three slug tests were conducted in this interval and yielded hydraulic conductivity estimates of 90, 14, and 23 ft/d (table 2) with a geometric mean of 31 ft/d.

Below 1,164 feet bls, fracture and vugular porosity increases substantially and continues to increase to the total depth of exploration at 1,466 feet bls. This fractured and cavernous interval is herein identified informally as the "fractured/cavernous interval" (figure 3). As expected, this interval coincides with a substantial increase in permeability of the formation. Two slug tests were conducted in this interval that yielded hydraulic conductivity estimates of 140 and 50 ft/d (table 2). The second slug test was open across the same test interval as the first plus 140 feet deeper. It is unclear why the larger interval would generate a smaller hydraulic conductivity estimate but it could be related to the increasingly fractured borehole wall collapse that persisted during coring of this interval.

During shallow exploratory core drilling of the Lower Floridan aguifer in core hole 1 from 981 to the 1,207 feet bls. water levels progressively increased roughly 1.5 feet during June and July of 2005 (figure 5, table 2, and appendix H, table H1). Once deep exploratory core drilling of core hole 2 began in April of 2008 at 1,160 feet bls, water levels in the Lower Floridan aquifer had dropped approximately 6 feet from roughly the same depth in 2005 (figure 5, table 2, and appendix H, table H1). The sharp drop in water level is therefore attributed to regional declines of the Lower Floridan aquifer during the drilling hiatus rather than a change in hydrologic characteristics of the aquifer. The fact that the large drop coincides with the top of the fractured/cavernous interval is apparently coincidental. Water levels gradually declined approximately 2 feet during the remainder of core drilling in the Lower Floridan aquifer between 1,160 and 1,466 feet bls (figure 5, table 2, and appendix H, table H1).

Water Quality

The water quality characterization at the ROMP 119.5 well site is based on laboratory results from 19 discrete-interval groundwater samples that were collected during exploratory core drilling and testing. The field and laboratory results are presented in appendices K1 and K2 respectively. Laboratory results indicate that groundwater at the well site is potable with respect to secondary drinking water standards to a depth of 535 feet bls near the base of the Upper Floridan aquifer (appendix K, table K2 and figure 7). The national secondary drinking water standards for total dissolved solids (TDS), sulfate, chloride, and iron are 500 mg/L, 250 mg/L, 250 mg/L, and 0.3 mg/L, respectively (U.S. Environmental Protection Agency, 2009).

Surficial Aquifer/Semi-Confining Unit

No water quality samples were collected in the unconsolidated sediments above 25 feet bls, which include the entire surficial aquifer and underlying semi-confining unit. However, the water quality of the surficial aquifer within the groundwater basin is reported as generally good, with the exception of some areas with high iron concentrations (Southwest Florida Water Management District, 1987). Groundwater from the surficial aquifer is primarily a reflection of rainfall recharge due to the relatively insoluble nature of the sand and clay sediments that make up the surficial aquifer. The surficial aquifer is also generally lower in hardness and total dissolved solids than the underlying Floridan aquifer system, which is more influenced by soluble rock interaction (Southwest Florida Water Management District, 1987).

Floridan Aquifer System

All 19 water quality samples were collected within the Floridan aquifer system that extends from 16 feet bls to beyond the total depth of exploration of 1,466 feet bls. Laboratory results indicate water quality begins to progressively degrade below 456 feet bls within the lower one-third of the Upper Floridan aquifer as a result of increasing ion concentrations of calcium, magnesium, sodium, chloride, sulfate, and TDS (appendix K, table K2 and figure 7). Maximum ion concentrations calcium, magnesium, sulfate and TDS were measured between 656 and 740 feet bls (sample 13) within the middle confining unit II (figure 7). The water quality sample from 536 to 565 feet bls (sample 10) near the base of the Upper Floridan aquifer is the first sample to exceed secondary drinking water standards as a result of TDS and sulfate concentrations of 834 and 446 mg/L, respectively (appendix K, table K2). Ion concentrations continue to exceed secondary drinking water standards for sulfate and TDS for all remaining samples from 566 to 1,317 feet bls (samples 11 through 19) through the rest of the Upper Floridan aquifer, the middle confining unit II, and the underlying Lower Floridan aquifer (appendix K, table K2 and figure 7). Chloride concentrations did not exceed secondary drinking

water standards for any of the 19 samples but do progressively increase below 535 feet bls reaching a maximum value of 60.3 mg/L (sample 19) from 1,162 to 1,317 feet bls within the Lower Floridan aquifer. Water quality samples exceeded the secondary drinking water standard for iron from 566 to 1,317 feet bls (samples 11 through 19), with the exception of the interval from 656 to 740 feet bls (sample 13), with an iron concentration of 0.217 mg/L (appendix K, table K2).

Specific conductance increases with depth in accordance with increasing ion concentrations below 456 feet bls within the lower one-third of the Upper Floridan aquifer (appendix K, table K2). The specific conductance recorded from a downhole geophysical log, however, shows water quality begins to degrade at 640 feet bls with a much steeper increase occurring at 790 feet bls (appendix E, figure E2). It should be noted that the core hole was open from 55 to 1,013 feet bls during this geophysical logging event. This interval crosses most of the Upper Floridan aquifer, the entire middle confining unit II, and the uppermost 32 feet of the Lower Floridan aquifer which allows mixing of waters from all units within the borehole. The apparent water quality (specific conductance) gradient from a geophysical profile of the borehole fluid in this situation would likely shift downward as a result of disproportionate freshwater contribution from the Upper Floridan aquifer and a decreasing head gradient with depth (recharging hydrologic system). Fieldmeasured values of pH for all water quality samples range from 7.3 to 8.4 (appendix K, table K1) which is within the typical range of natural groundwater from 6 to 8.5 (Hem, 1985).

Equivalent weights and water types were determined for each sample and are presented in table 5. The major cation (greater than 50 percent of total cations) observed for all samples within the Floridan aquifer system was calcium. Magnesium was next most abundant cation with a maximum of 40 percent followed by sodium, which is present only in minor amounts. The major anion (greater than 50 percent of total anions) from land surface to 505 feet bls (samples 1 through 7) is bicarbonate with sulfate and chloride present in minor amounts. The primary anion from 506 to 1,317 feet bls (samples 8 through 19), changes to sulfate with bicarbonate and chloride in minor percentages. As a result, a calciumbicarbonate water type is present from land surface to 505 feet bls and a calcium-sulfate water type is present from 505 to 1,317 feet bls .

Select molar ratios were calculated (table 6) and plotted graphically (figure 8) to investigate changes in water quality with depth. The evaporite track is designed to identify freshwater interaction with gypsum and anhydrite (evaporites) by looking at sulfate and calcium ratios. The dolomite track identifies freshwater interaction with dolomite by focusing on ratios of calcium to magnesium. The sodium chloride track depicts the effects of connate seawater. Major changes in water quality within the Floridan aquifer system include significant increases in sulfate, calcium, magnesium, sodium,

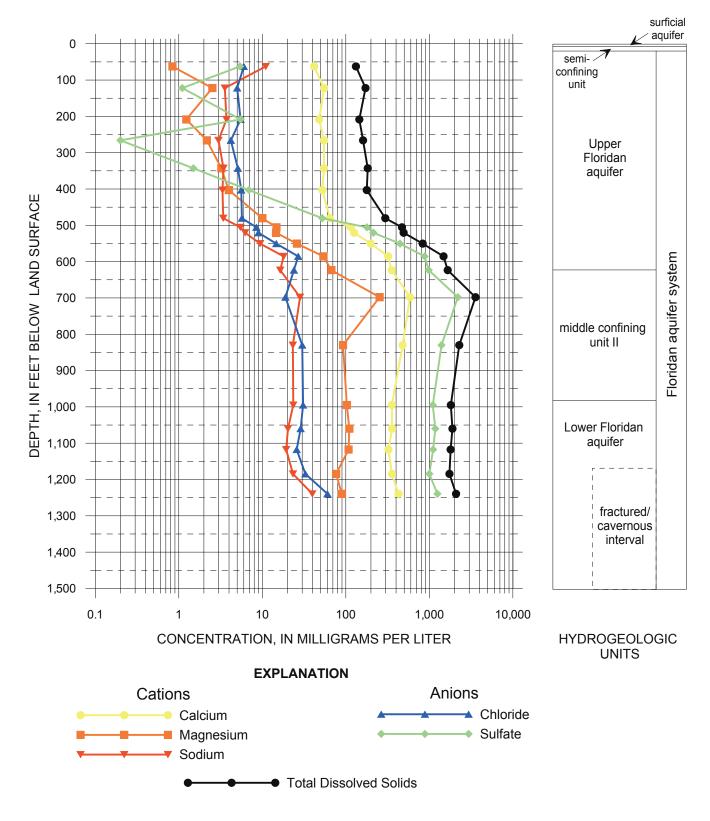


Figure 7. Select cations and anions, and total dissolved solids concentrations with depth for groundwater samples collected from the ROMP 119.5 well site in Marion County, Florida. Depth represents the middle of the open interval at the time of sample collection

Table 5. The equivalent weight and percent equivalent weight for select ions and the water type for water quality samples collected at the ROMP 119.5 well site in Marion County, Florida

[ft, feet; bls, below land surface; Ca2+, calcium; Mg2+, magnesium; Na1+, sodium; HCO31-, bicarbonate; Cl1-, chloride; SO42-, sulfate; meq/L, milliequivalents per liter; %, percent; Ls., limestone; Fm., formation; U FLDN AQ, Upper Floridan aquifer; MCU II, middle confining unit II; L FLDN AQ, Lower Floridan aquifer; total alkalinity is used as HCO31- because CO32- and H2CO3 are considered

Water	Open				CAT	CATIONS						ANIONS			
Quality	Interval	Geologic/ Hydrogeologic Unit	0	Ca²⁺	Σ	Mg²⁺	_	Na₁₊	=	HCO ₃ ¹		<u>-</u>	S	SO ₄ 2-	Water Type
Number	(ft bis)		med/L	% -	med/L	%	med/L	%	med/L	% T	med/L	/L %	med/L	% -	ı
	25-100	Ocala Ls./ U FLDN AQ	2.08	78.7%	0.07	2.6%	0.48	18.1%	1.73	%0.98	0.17	8.4%	0.11	5.6%	Calcium Bicarbonate
2	104-140	Avon Park Fm./ U FLDN AQ	2.75	88.1%	0.21	%9.9	0.15	9.0%	2.45	93.7%	0.14	5.4%	0.02	%6.0	Calcium Bicarbonate
3	197-220	Avon Park Fm./ U FLDN AQ	2.40	90.1%	0.10	3.8%	0.16	6.1%	1.95	87.8%	0.16	7.0%	0.11	5.2%	Calcium Bicarbonate
4	247-285	Avon Park Fm./ U FLDN AQ	2.74	%2.68	0.18	5.8%	0.13	4.3%	2.26	94.9%	0.12	5.0%	0.00	0.2%	Calcium Bicarbonate
5	321-365	Avon Park Fm./ U FLDN AQ	2.73	86.4%	0.27	8.4%	0.15	4.7%	2.32	93.0%	0.14	5.8%	0.03	1.3%	Calcium Bicarbonate
9	361-445	Avon Park Fm./ U FLDN AQ	2.61	84.2%	0.33	10.5%	0.15	4.7%	2.14	87.6%	0.16	6.5%	0.14	5.9%	Calcium Bicarbonate
7	456-505	Avon Park Fm./ U FLDN AQ	3.22	76.3%	0.82	19.5%	0.15	3.5%	2.24	64.2%	0.16	4.6%	1.09	31.2%	Calcium Bicarbonate
8	496-515	Avon Park Fm./ U FLDN AQ	5.74	79.4%	1.22	16.9%	0.24	3.3%	2.45	38.2%	0.24	3.7%	3.73	58.1%	Calcium Sulfate
6	506-535	Avon Park Fm./ U FLDN AQ	6.29	%8.08	1.20	15.4%	0.27	3.5%	2.22	32.0%	0.25	3.7%	4.46	64.3%	Calcium Sulfate
10	536-565	Avon Park Fm./ U FLDN AQ	9.93	79.3%	2.14	17.1%	0.41	3.3%	2.12	17.9%	0.41	3.5%	9.29	78.6%	Calcium Sulfate
11	509-995	Avon Park Fm./ U FLDN AQ	16.02	75.2%	4.44	20.8%	0.78	3.7%	2.08	%6.6	0.76	3.6%	18.26	86.5%	Calcium Sulfate
12	610-637	Avon Park Fm./ U FLDN AQ	17.66	73.8%	5.51	23.0%	0.71	3.0%	2.08	%0.6	0.67	2.9%	20.45	88.1%	Calcium Sulfate
13	656-740	Avon Park Fm./ MCU II	29.34	26.7%	20.90	40.4%	1.23	2.4%	3.52	7.1%	0.53	1.1%	45.60	91.8%	Calcium Sulfate
14	098-008	Avon Park Fm./ MCU II	23.90	73.3%	7.63	23.4%	1.01	3.1%	2.08	6.5%	0.85	2.6%	29.15	%6.06	Calcium Sulfate
15	980-1,010	Avon Park Fm./ L FLDN AQ	17.76	64.9%	8.48	31.0%	1.02	3.7%	2.21	8.5%	0.87	3.3%	22.90	88.1%	Calcium Sulfate
16	1,050-1,070	Avon Park Fm./ L FLDN AQ	17.86	64.1%	9.05	32.5%	0.88	3.2%	2.00	7.3%	0.81	3.0%	24.57	%2.68	Calcium Sulfate
17	1,105-1,130	Avon Park Fm./ L FLDN AQ	16.17	62.2%	8.89	34.2%	0.84	3.2%	1.92	7.5%	0.73	2.8%	23.11	%2.68	Calcium Sulfate
18	1,162-1,207	Avon Park Fm./ L FLDN AQ	17.76	70.5%	6.30	25.0%	1.01	4.0%	2.30	%9.6	0.93	3.8%	20.82	%9.98	Calcium Sulfate
19	1,162-1,317	Avon Park Fm., Oldsmar Fm./ L FLDN AQ	21.31	%8.69	7.36	24.1%	1.73	5.7%	2.32	7.7%	1.70	5.7%	26.03	%9.98	Calcium Sulfate

Table 6. Select molar ratios for water quality samples collected at the ROMP 119.5 well site in Marion County, Florida

Iff, feet; bls, below land surface; mol/L, moles per liter; CII-, chloride; SO42+, sulfate; Ca2+, calcium; HCO31-, bicarbonate; Mg2+, magnesium; Na1+, sodium; Ls., limestone; Fm., formation; U FLDN AQ, Lower Floridan aquifer; total alkalinity is used as HCO31- because CO32- and H2CO3 are considered negligible in groundwaters with pH less than 8.3 standard units; shaded records indicate samples collected from middle confining unit II; field and laboratory water quality data are in Appendix K]

Water Quality Sample Number	Open Interval (ft bls)	Geologic/ Hydrogeologic Unit	Cl¹::SO ₄ ²-	Ca²+:HCO₃¹-	SO ₄ ² -:HCO ₃ ¹ -	Ca²⁺:Mg²⁺	Cl¹-:HCO₃¹-	Na¹⁺:HCO₃¹-	Na⁴⁺;CI¹-
1	25-100	Ocala Ls./ U FLDN AQ	3.01	09.0	0.03	30.11	0.10	0.28	2.83
7	104-140	Avon Park Fm./ U FLDN AQ	12.32	0.56	0.00	13.26	90.0	90.0	1.10
3	197-220	Avon Park Fm./ U FLDN AQ	2.71	0.62	0.03	23.67	80.0	0.08	1.04
4	247-285	Avon Park Fm./ U FLDN AQ	56.91	0.61	0.00	15.37	0.05	90.0	1.10
S	321-365	Avon Park Fm./ U FLDN AQ	9.21	0.59	0.01	10.27	90.0	90.0	1.04
9	361-445	Avon Park Fm./ U FLDN AQ	2.20	0.61	0.03	8.00	0.07	0.07	0.92
7	456-505	Avon Park Fm./ U FLDN AQ	0.29	0.72	0.24	3.91	0.07	0.07	0.92
8	496-515	Avon Park Fm./ U FLDN AQ	0.13	1.17	0.76	4.71	0.10	0.10	66.0
6	506-535	Avon Park Fm./ U FLDN AQ	0.11	1.42	1.01	5.23	0.11	0.12	1.07
10	536-565	Avon Park Fm./ U FLDN AQ	0.09	2.34	2.19	4.64	0.20	0.19	66.0
11	209-995	Avon Park Fm./ U FLDN AQ	0.08	3.85	4.39	3.61	0.36	0.38	1.03
12	610-637	Avon Park Fm./ U FLDN AQ	0.07	4.25	4.92	3.21	0.32	0.34	1.06
13	656-740	Avon Park Fm./ MCU II	0.02	4.17	6.48	1.40	0.15	0.35	2.31
14	098-008	Avon Park Fm./ MCU II	90.0	5.74	7.00	3.13	0.41	0.48	1.19
15	980-1,010	Avon Park Fm./ L FLDN AQ	80.0	4.02	5.18	2.10	0.39	0.46	1.18
16	1,050-1,070	Avon Park Fm./ L FLDN AQ	0.07	4.46	6.14	1.97	0.41	0.44	1.09
17	1,105-1,130	Avon Park Fm./ L FLDN AQ	90.0	4.20	6.01	1.82	0.38	0.44	1.15
18	1,162-1,207	Avon Park Fm./ L FLDN AQ	60.0	3.86	4.53	2.82	0.40	0.44	1.10
19	1,162-1,317	Avon Park Fm., Oldsmar Fm./L FLDN AQ	0.13	4.58	5.60	2.89	0.73	0.74	1.02

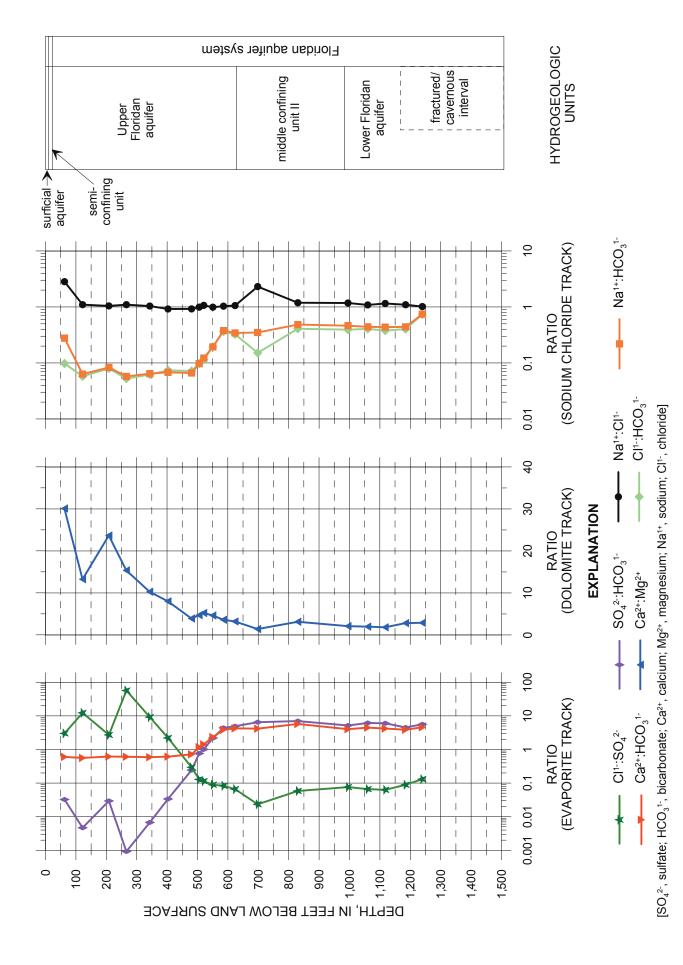


Figure 8. Select molar ratios with depth for groundwater samples collected from the ROMP 119.5 well site in Marion County, Florida. Depth represents the middle of the open interval at the time of sample collection.

and chloride concentrations below approximately 456 feet bls within the lower one-third of the Upper Floridan aquifer. These increases are generally sustained through the middle confining unit II and the underlying Lower Floridan aquifer (figure 8).

Upper Floridan Aquifer

Twelve groundwater samples were collected within the Upper Floridan aguifer that extends from 16 to 623 feet bls. Sample 12 from 610 to 637 ft bls straddles the boundary between the Upper Floridan aquifer and the middle confining unit II. Ion concentrations from 25 to 445 ft bls (samples 1 through 6) indicate that groundwater is potable with respect to secondary drinking water standards and relatively consistent with depth (appendix K, table K2 and figure 7). The average value of TDS in this interval (samples 1 through 6) is 162 mg/L. Concentrations of TDS, chloride, and sulfate in this interval range from 132 to 183 mg/L, 4.2 to 6.0 mg/L, and 0.2 to 6.9 mg/L, respectively (appendix K, table K2). Samples from this interval indicate a calcium bicarbonate water type (table 5) which is typical for limestone aguifers. Molar ratios of calcium to bicarbonate and sulfate to bicarbonate in this interval are relatively low and consistent indicating no significant interaction with evaporites (table 6 and figure 8). Molar ratios of calcium to magnesium in this interval show increasing dissolved magnesium cations with depth that coincide with increasing dolostones with depth (table 6 and figure 8). Molar ratios of sodium to bicarbonate, chloride to bicarbonate, and sodium to chloride ratios in this interval are relatively low and consistent indicating no significant influence by seawater (table 6 and figure 8). Above 100 feet bls (sample 1), however, sodium to bicarbonate and sodium to chloride concentrations are slightly elevated (0.28 and 2.83, respectively) relative to the rest of interval (samples 2 through 6) (table 6 and figure 8). Sodium-bearing clays such as montmorillanite, if present, in the unconsolidated clays from 5 to 16 feet bls, could be a source for excess sodium cations. This increase in sodium concentration is not large enough, however, to change the sample water type.

Ion concentrations from 456-535 feet bls (samples 7 through 9) indicate that groundwater is potable with respect to secondary drinking water standards but begins to show a transition to poorer quality water with depth (appendix K, table K2 and figure 7). The average value of TDS in this interval (samples 7 through 9) is 420 mg/L. Concentrations of TDS, chloride, and sulfate in this interval range from 297 to 493 mg/L, 5.7 to 9.0 mg/L, and 52.4 to 214.0 mg/L, respectively (appendix K, table K2). The interval from 456 to 505 ft bls (sample 7) is a calcium bicarbonate water type as the samples from above, but anion concentrations now indicate a transition toward sulfate as the major anion. Bicarbonate anions have decreased to 64.2 percent and sulfate anions have increased to 31.2 percent (table 5). The interval from 496 to 535 ft bls

(samples 8 and 9) have transitioned to a calcium sulfate water type with equivalent weights of 58.1 and 64.3 percent sulfate anions, respectively. Molar ratios of calcium to bicarbonate, sulfate to bicarbonate, and chloride to sulfate in this interval show minor increases in calcium and sulfate associated with evaporites (table 6 and figure 8). Molar ratios of calcium to magnesium in this interval reflect continued groundwater interaction with dolostones (table 6 and figure 8). Molar ratios of sodium to bicarbonate, chloride to bicarbonate, and sodium to chloride ratios in this interval show minor increases in sodium and chloride that suggest some influence by connate seawater (table 6 and figure 8).

Ion concentrations from 536 to 637 feet bls (samples 10 through 12) indicate groundwater is not potable with respect to secondary drinking water standards and is increasingly more mineralized primarily with sulfate (appendix K, table K2 and figure 7). The average value of TDS in this interval (samples 10 through 12) is 1,325 mg/L. Concentrations of TDS, chloride, and sulfate in this interval range from 834 to 1,660 mg/L, 14.7 to 26.9 mg/L, and 446 to 982 mg/L, respectively (appendix K, table K2). The water type for this interval is calcium sulfate water type with equivalent weights that range from 73.8 to 79.3 percent calcium cations and 78.6 to 88.1 percent sulfate anions (table 5). However, equivalent weights for magnesium cations in this interval increase from 17.1 to 23.0 percent. Molar ratios of calcium to bicarbonate, sulfate to bicarbonate, and chloride to sulfate in this interval show continued increases in calcium and sulfate associated with evaporites (table 6 and figure 8). Molar ratios of calcium to magnesium in this interval reflect continued groundwater interaction with dolostones (table 6 and figure 8). Molar ratios of sodium to bicarbonate, chloride to bicarbonate, and sodium to chloride ratios in this interval show continued increases in sodium and chloride that suggest influence by connate seawater (table 6 and figure 8).

Overall, laboratory results indicate a transition from bicarbonate to sulfate as the dominant anion that occurs in the lower one-third of the Upper Floridan aquifer. This transition is attributed to the dissolution of evaporitic sediments present in the underlying middle confining unit II that mixes with groundwater of the Upper Floridan aquifer over time. Also, increasing dissolved magnesium cations with depth attest to groundwater interactions with increasing dolostones with depth. Increasing sodium and chloride concentrations with depth suggests the increasing influence of connate seawater trapped in the low permeability middle confining unit II that is released through dissolution processes and mixes into the Upper Floridan aquifer over time.

One Upper Floridan aquifer sulfate monitor well (MW3) (table 1) was constructed to identify and monitor potential long-term (years) water quality changes within the Upper Floridan aquifer associated with groundwater interactions with the underlying middle confining unit II. The open interval of

this well (510-540 ft bls) was designed to isolate groundwater that is near, but does not exceed potable limits with respect to secondary drinking water standards. A groundwater sample was collected from the reverse-air discharge during development of this well on January 8, 2008. Concentrations of TDS, chloride, and sulfate from this sample are 326 mg/L, 7.4 mg/L, and 117 mg/L, respectively (appendix K, table K2).

During the 72-hour APT of the Upper Floridan aquifer, a groundwater sample was collected from the well head of the Upper Floridan production well (PW1) on May 7, 2009. The purpose of the sample was to evaluate potential effects of upconing mineralized water from the underlying middle confining unit II during pumping. The Upper Floridan aquifer production well is close to fully penetrating with an open interval from 55 to 601 feet bls, which is 22 feet above the middle confining unit II. The sample was collected after 70 hours of pumping at approximately 2,960 gpm. Concentrations of TDS, chloride, and sulfate from this sample are 511 mg/L, 11.4 mg/L, and 240.5 mg/L, respectively (appendix K, table K2).

Middle Confining Unit II

Two groundwater samples (13 and 14) were collected within the middle confining unit II that extends from 623 to 981 feet bls. Ion concentrations from 656 to 860 feet bls (samples 13 and 14) indicate groundwater is highly mineralized and not potable with respect to secondary drinking water standards (appendix K, table K2 and figure 7). The average value of TDS from the middle confining unit II (samples 13 and 14) is 2,925 mg/L. Concentrations of TDS, chloride, sulfate and sodium in this unit are 3,570 and 2,280 mg/L, 18.9 and 30.1 mg/L, 2,190 and 1,400 mg/L, and 28.30 and 23.20 mg/L, respectively (appendix K, table K2). The water type within the middle confining unit II is strongly calcium sulfate as a result of the dissolution of evaporitic sediments gypsum (CaSO₄*2H₂O) and anhydrite (CaSO₄) prevalent throughout this unit. Ion equivalent weights in this unit were 56.7 and 73.3 percent calcium cations and 91.8 and 90.9 percent sulfate anions (table 5). Molar ratios of sulfate and calcium to bicarbonate reach maximum levels within this unit that further reflect rock-water interaction with evaporitic sediments (table 6 and figure 8). The calcium to magnesium molar ratio reaches its lowest value of 1.40 from 656 to 740 ft bls (sample 13) indicating strong groundwater interaction with dolomite (table 6 and figure 8).

Lower Floridan Aquifer

Five groundwater samples (15 through 19) were collected within the Lower Floridan aquifer that extends from 981 to beyond the total depth of exploration of 1,466 feet bls. Ion concentrations from 980 to 1,317 feet bls (samples 15 through 19) indicate that groundwater is not potable with respect to

secondary drinking water standards but slightly less mineralized than the overlying middle confining unit II (appendix K, table K2 and figure 7). The average value of TDS from the Lower Floridan aguifer (samples 15 through 19) is 1,866 mg/L. Concentrations of TDS, chloride, and sulfate in the Lower Floridan range from 1,740 to 2,090 mg/L, 25.8 to 60.3 mg/L, and 1,000 to 1,250 mg/L, respectively (appendix K, table K2). The water type within the Lower Floridan aquifer is calcium sulfate (table 5) due to the influence of evaporites within the overlying middle confining unit II. Ion equivalent weights from the Lower Floridan range from 62.2 to 70.5 percent calcium cations and 86.6 to 89.7 percent sulfate anions (table 5). Although calcium and sulfate remain the dominant ions within the Lower Floridan aquifer, their equivalent weights are slightly less than the middle confining unit II as a result of minor increases in other ions (table 5). Molar ratios throughout the Lower Floridan aquifer are generally consistent with the trends of the middle confining unit II (figure 8). However, there is a notable increase in the abundance of sodium and chloride from 1,162 to 1,317 ft bls (sample 19) near the bottom of the core hole within the fractured/cavernous interval of the Lower Floridan (tables 5 and 6, figures 7 and 8). The molar ratio of sodium to chloride for this sample (19) shifts to approximately 1 which confirms the increases represent the influence of connate seawater (table 6).

The relative abundance of major cations and anions for all water quality samples are plotted graphically in percent milliequivalents using a Piper (1944) diagram (figure 9). Samples from the upper two-thirds of the Upper Floridan aguifer, from 25 to 445 ft bls (samples 1 through 6), plot in the bottom left vertices of both trilinear fields and the middle left vertex of the quadrilateral field which is typical for calciumbicarbonate water types with low ionic concentration. This vertex of the quadrilateral represents shallow freshwater considered unaffected by influences of deepwater or seawater mixing (Tihansky, 2005). Samples from the lower one-third of the Upper Floridan aguifer from 456 to 637 ft bls (samples 7 through 12), with progressive calcium-sulfate enrichment, plot along the path of the freshwater/deepwater mixing trend described by Tihansky (2005). The freshwater/deepwater mixing trend indicates increasing influence by a deepwater source that contains dissolved evaporite minerals. Calcium-sulfate enrichment is essentially complete in the middle confining unit II and Lower Floridan aquifer from 656 to 1,317 ft bls (samples 13 through 19) and plot in a cluster near the top vertex of the quadrilateral field at the deepwater end member of the mixing trend. However, the deepest sample from 1,162 to 1,317 ft bls (sample 19) shifts slightly to the right of the cluster as a result of minor sodium-chloride enrichment and apparently towards the deepwater/seawater mixing trend.

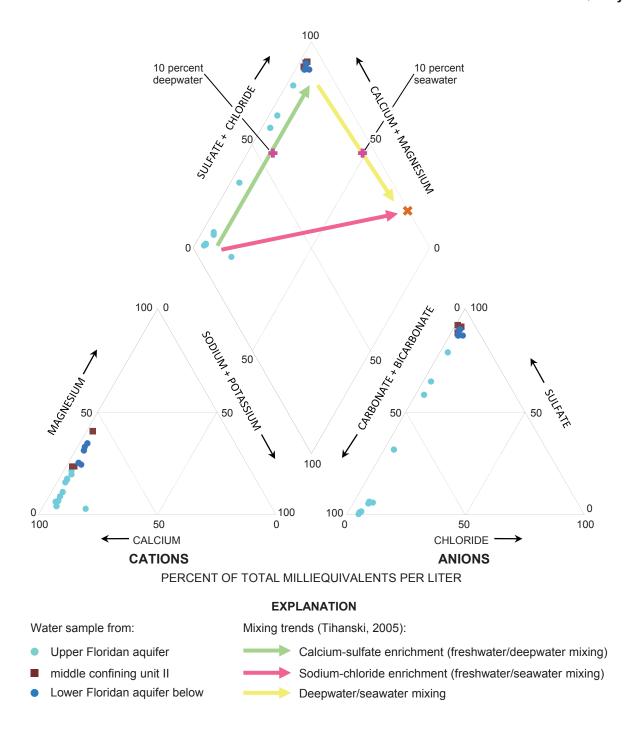


Figure 9. Piper Diagram of groundwater quality samples collected at the ROMP 119.5 well site in Marion County, Florida.

Summary

The ROMP 119.5 well site was completed as part of the ROMP 10-mile grid network and also supports the Northern District Water Resources Assessment Project. The monitorwell site is located within the District-owned Halpata Tastanaki Preserve in southwestern Marion County near the city of Dunnellon. The site investigation includes characterization of all aquifers and confining units to a depth of 1,466 ft bls including the geographic extent of middle confining units and the extent of potable groundwater. Phase 1 - shallow exploratory core drilling and testing from land surface to 1,207 feet bls began in March 2005 and ended in August 2005. Phase 2 – monitor-well construction began in September 2006 and ended in January 2008. Phase 3 – deep exploratory core drilling and testing from 1,160 to 1,466 feet bls began in April 2008 and ended in September 2008. Phase 4 – aquifer performance testing was conducted in May 2009.

The monitor-well site consists of five long-term monitor wells including a surficial aquifer monitor (SURF AQ MONITOR), an Upper Floridan aquifer monitor (U FLDN AQ MONITOR), an Upper Floridan sulfate monitor (U FLDN AQ SULFATE MONITOR), and a Lower Floridan aquifer below unit II monitor (L FLDN AQ MONITOR). One pre-existing Upper Floridan aguifer well was acquired by the District as part of the property purchase and is also used as a long-term monitor at the well site (U FLDN AQ MONITOR (Marion 1 Tract)). Three Upper Floridan aquifer temporary observation wells (U FLDN AQ OB1 TEMP, U FLDN AQ OB2 TEMP, and U FLDN AQ OB3 TEMP) and one Upper Floridan temporary production well (U FLDN AQ PROD TEMP) were installed for APT purposes only. A drilling water supply well (DRILLING WATER SUPPLY) was installed by the District to facilitate coring operations. Static water levels were recorded in the surficial aguifer monitor well from March through August 2005 but have been dry since.

Exploratory core drilling and testing phases included core collection and lithologic description, water quality sampling, hydraulic testing, and geophysical logging. The geologic units encountered at the well site include, in ascending order, the Oldsmar Formation, Avon Park Formation, Ocala Limestone, and the undifferentiated sands and clays. Active karstification of the Ocala Limestone causes the top of rock surface to be highly weathered and irregular evidenced by soft, poorly indurated limestones and dolostones extending to roughly 85 feet bls. The clayey sands overlying the limestone surface may be perforated by sand-filled dissolution channels creating preferred pathways for groundwater recharge. The hydrogeologic units delineated at the well site include, in descending order: the surficial aquifer; a semi-confining unit; and the Floridan aquifer system including the Upper Floridan aquifer, middle confining unit II, and the Lower Floridan aguifer below unit II.

The surficial aquifer is contained within sand present from land surface to 5 feet bls within the undifferentiated sand and clay deposits. The surficial aquifer is unconfined and its upper boundary is defined by the water table, but was dry for much of the period of investigation. Clayey sand sediments from 5 to 16 feet bls form a semi-confining unit that slows recharge to the Upper Floridan aquifer.

The Floridan aquifer system extends from 16 feet bls to beyond the total depth of exploration of 1,466 feet bls and consists of the Upper Floridan aquifer, the middle confining unit II, and the Lower Floridan aquifer below unit II. The top of the Upper Floridan aquifer coincides with the top of the Ocala Limestone and extends from 16 to 623 feet bls. Similar water levels recorded between the surficial and Upper Floridan aquifers for a brief period in 2005 suggest that discontinuities and/or perforations of the semi-confining unit may cause the Upper Floridan aquifer to at times exhibit apparent watertable conditions. However, occasional water level deviations between the aquifers during this period appeared to coincide with rainfall events. Therefore, in the context of regional studies, the Upper Floridan aquifer could be described as exhibiting unconfined to locally semi-confined conditions.

The uppermost 10 percent of the Upper Floridan aquifer from 16 to 75 feet corresponds with the Ocala Limestone and is substantially more permeable than the remainder of the aquifer. A constant-rate APT was conducted during May 2009 to estimate hydraulic parameters of the Upper Floridan aquifer in the vicinity of the well site. The Upper Floridan production well was pumped at an average rate of 2,960 gpm for 72 hours. APT results show the Upper Floridan aquifer is highly productive with an estimated value of transmissivity of 76,000 ft²/d. The estimated value of storativity was 0.003 and the estimated value of leakance was 0.005 day¹. This value of leakance is typical of a leaky or semi-confining unit. Diagnostic flow plots and derivative analyses of the Upper Floridan aquifer APT data also support local semi-confinement of the Upper Floridan aquifer.

The middle confining unit II extends from 623 to 981 feet bls within vertically persistent interstitial evaporites of the Avon Park Formation. Two slug tests were conducted within the middle confining unit II that yielded hydraulic conductivity estimates of 0.01 and 0.2 ft/d.

The Lower Floridan aquifer extends from 981 feet bls within the Avon Park Formation to beyond the total depth of exploration of 1,466 feet bls. Five slug tests were conducted within the Lower Floridan aquifer that yielded hydraulic conductivity estimates ranging from 14 to 140 ft/d. Below 1,164 feet bls, fracture and vugular porosity increases substantially and continues to increase to the total depth of exploration at 1,466 feet bls. This fractured and cavernous interval is herein identified informally as the "fractured/cavernous interval".

Two slug tests were conducted in this interval that yielded hydraulic conductivity estimates of 140 and 50 ft/d.

Based on secondary drinking water standards, groundwater is potable from land surface to approximately 535 feet bls, which is near the base of the Upper Floridan aquifer. Below 535 feet bls, the lower portion of the Upper Floridan aguifer, the middle confining unit II, and the Lower Floridan aquifer no longer meet secondary drinking water standards for sulfate and total dissolved solids. The poorest groundwater quality is in the middle confining unit II where an appreciable increase in sulfate concentration results from groundwater interaction with evaporitic sediments. To a lesser degree than sulfate, magnesium also increases with depth because of the increased groundwater interaction with dolostones in middle confining unit II and the Lower Floridan aguifer. A calcium bicarbonate water type results from land surface to approximately 505 feet bls and a calcium sulfate water type below 505 feet. Groundwater within the Lower Floridan aquifer is slightly fresher than is present in the middle confining unit II. The average concentration of TDS from samples within the Lower Floridan aguifer is 1,866 mg/L, whereas the average concentration from middle confining unit II is 2,925 mg/L.

On a piper diagram, water quality samples from the upper two-thirds of Upper Floridan aguifer plot in the area of the diagram representing shallow freshwater considered unaffected by influences of deepwater or seawater mixing. Water quality samples from the lower one-third of the Upper Floridan aquifer with progressive calcium-sulfate enrichment, plot along the path of the freshwater/deepwater mixing trend that indicates increasing influence by a deepwater source that contains dissolved evaporites. Water quality samples from the middle confining unit II and the Lower Floridan aguifer plot in a cluster at the deepwater end of the freshwater/deepwater mixing trend indicating maximum calcium-sulfate enrichment by a deepwater evaporite source. However, the deepest water quality sample appears to shift slightly toward the deepwater/ seawater mixing trend as a result of minor sodium-chloride enrichment.

Selected References

- Arthur, J.D., Fischler, Cindy, Kromhout, Clint, Clayton, James M., Kelley, G. Michael, Lee, Richard A., Li Li, O'Sullivan, Mike, Green, Richard C., and Werner, Christopher L., 2008, Hydrogeologic Framework of the Southwest Florida Water Management District: Florida Geological Survey Bulletin 68, 175 p.
- Bush, P. W., 1982, Predevelopment Flow in the Tertiary limestone aquifer, southeastern United States; A Regional Analysis from Digital Modeling: U.S. Geological Survey Water-Resources Investigations 82-905, 56 p.
- Collier, H.A., 1993, Borehole Geophysical Techniques for Determining the Water Quality and Reservoir Parameters of Fresh and Saline Water Aquifers in Texas: Dallas, University of Texas, Ph.D. Dissertation, 651 p.
- Dunham, R.J. 1962, Classification of Carbonate Rocks According to Texture, in Ham, W.E. (ed.), Classification of Carbonate Rocks. Amer. Assoc. Petroleum Geologists, Mem. No. 1, Tulsa, Okla., p. 108-121.
- Driscoll, Fletcher, G., 1986. Groundwater and Wells, 2d ed.: St. Paul, Minnesota, Johnson Division, 1,089 p.
- Duffield, Glenn M., 1996-2007, *AQTESOLV® for Windows®* 95/98/Me/NT/2000/XP/Vista Version 4.50 PROFES-SIONAL analytical solution software: HydroSOLVE, Inc. All rights reserved.
- Faulkner, Glen L., 1973, Geohydrology of the Cross-Florida
 Barge Canal Area with Special Reference to the Ocala
 Vicinity: U.S. Geological Survey Water-Resources Investigations Report 1-73, 116 p.
- Fetter, C.W., 1994, Applied Hydrogeology: Englewood Cliffs, New Jersey, Prentice Hall, 691 p.
- Florea, L.J., Hashimoto, T., Kelley, K., Miller, D., Mrykalo, R., 2003, Karst Geomorphology and Relation to the Phreatic Surface: Briar Cave, Marion County, Florida, in (L.J. Florea, H.L. Vacher, E.A. Oches, eds.) Karst Studies in West Central Florida, USF Seminar In Karst Environments 2003, p. 9-19.
- Helsel, D.R. and Gilroy E.J., 2006. Applied Environmental Statistics: unpublished manuscript (course guide)
- Hem, J.D., 1985, Study and Interpretation of the Chemical Characteristics of Natural Water (3 ed.): U.S. Geological Survey Water-Supply Paper 2254, 264 p.
- LaRoche, J.J., 2007, Hydrostratigraphy and Groundwater Migration within Surficial deposits at the North Lakes Wetland, Hillsborough County, Florida: Tampa, University of South Florida, M.S. thesis, 217 p.

- Laney, Robert L., and Davidson, Claire B., 1986, Aquifer-Nomenclature Guidelines: U.S. Geological Survey Open-File Report 86-534, 60 p.
- Miller, J. A., 1982, Geology and configuration of the base of the Tertiary limestone aquifer system, southeastern United States: U.S. Geological Survey Water-Resources Investigations 81-1176, 1 map sheet.
- Miller, J.A. 1986, Hydrogeologic Framework of the Floridan Aquifer System in Florida and in Parts of Georgia, Alabama, and South Carolina: U.S. Geological Survey Professional Paper 1403-B, 91 p.
- North American Commission on Stratigraphic Nomenclature, 2005, North American Stratigraphic Code: American Association of Petroleum Geologists Bulletin, v. 89, no. 11, p. 1547-1591.
- Parker, J.W., 1992, Surficial Aquifer Hydrogeology in a Covered Karst Terrane: Tampa, University of South Florida, M.S. thesis, 227 p.
- Piper, A.M., 1944, A graphic procedure in the geochemical interpretation of water analyses: American Geophysical Union Transactions, v. 25, p. 914-923.
- Reese, R.S., and Richardson, Emily, 2008, Synthesis of the Hydrogeologic Framework of the Floridan Aquifer System and Delineation of a Major Avon Park Permeable Zone in Central and Southern Florida: U.S. Geological Survey Scientific Investigations Report 2007-5207, 60 p., 4 pls., plus apps. (on CD).
- Southwest Florida Water Management District, 1987, Ground-water Resource Availability Inventory: Marion County, Florida, 166 p.
- Southwest Florida Water Management District, 2009, Quality Control for Southwest Florida Water Management District: Brooksville, Florida, Southwest Florida Water Management District, 125 p.
- Southwest Florida Water Management District, 2010a, Halpata Tastanaki Preserve Land Use Management Plan, 39 p.
- Southwest Florida Water Management District, 2010b, GIS Data Base Layer: Recharge to the Floridan Aquifer (inches per year).
- Stringfield, V.T., 1936, Artesian water in the Floridan peninsula: U.S. Geological Survey Water-Supply Paper 773-C, p. C115-C195.
- Stringfield, V. T., 1966, Artesian water in Tertiary limestone in the Southeastern States: U.S. Geological Survey Professional Paper 517, 226 p.

- Tihansky, A.B., 2005, Effects of Aquifer Heterogeneity on Ground-Water Flow and Chloride Concentrations in the Upper Floridan Aquifer near and within an Active Pumping Well Field, West-Central Florida: U.S. Geological Survey Scientific Investigations Report 2004-5268, 75 p.
- U.S. Environmental Protection Agency, 2009, 2009 Edition of the Drinking Water Standards and Health Advisories: U.S.
 Environmental Protection Agency Office of Water EPA 822-R-09-011, 18 p.
- U.S. Geological Survey, 2000, National Hydrography Dataset: Concept and Contents, 75 p., accessed on September 15, 2010 at http://nhd.usgs.gov/chapter1/chp1_data_users_guide.pdf
- White, W.A. 1970, The Geomorphology of the Florida Peninsula: Florida Geological Survey Geological Bulletin No. 51, 164 p.
- Winston, G.O. 1995, The Boulder Zone Dolomites of Florida, Paleogene & Upper Cretaceous Zones of the Southeastern Peninsula and the Keys: Miami Geological Society Report, v. 1, 113 p.

Appendix A. Methods of the Regional Observation and Monitor-well Program

The Southwest Florida Water Management District (District) collects the majority of the hydrogeologic data during the exploratory core drilling phase of the project. Lithologic samples will be collected during the core drilling process. Hydraulic and water quality data are collected primarily during packer tests as the core hole is advanced. Geophysical logging will be conducted on the core hole providing additional hydrogeologic data. After well construction, an aquifer pumping test (APT) will be conducted on each of the major freshwater aquifers or producing zones encountered at the project site. These data will be uploaded into the District's Water Management Information System (WMIS).

Collection of Lithologic Samples

The District conducts hydraulic rotary core drilling, referred to as diamond drilling, with a Central Mining Equipment (CME) 85 core drilling rig and the Universal Drilling Rigs (UDR) 200D LS. The basic techniques involved in hydraulic rotary core drilling are the same as in hydraulic rotary drilling (Shuter and Teasdale, 1989). The District applies a combination of HW and NW gauge working casings along with NQ core drilling rods, associated bits, and reaming shells from Boart Longyear®. The HW and NW working casings are set and advanced as necessary to maintain a competent core hole. The NQ size core bits produce a nominal 3-inch hole. The HW and NW working casings and NQ coring rods are removed at the end of the project. Details on the core drilling activities are recorded on daily drilling logs completed by the District's drilling crew and hydrologists.

Recovery of the core samples is accomplished using a wireline recovery system (fig. A1). The District's drilling crew uses the Boart Longyear® NQ wireline inner barrel assembly. This system allows a 1.87-inch by 5-foot section and a 1.99-inch by 10-foot section of core to be retrieved with the CME 85 rig and UDR 200D LS rig, respectively. The core is retrieved without having to remove the core rods from the core hole. Grab samples of core hole cuttings are collected and bagged where poor core recovery occurs because of drilling conditions or where the formation is unconsolidated or poorly indurated. The core samples are placed in core boxes, depths marked, and recovery estimates

SPEARPOINT

LANDING RING

The Southwest Florida Water Management District (District) collects the majority of the hydrogeologic data during the exploratory core drilling phase of the projects and the collected during REF ROF (Heilhilf process). Hydraulic and real the core hole is advanced. Geophysical logging will be conducted on the core hole providing additional hydrogeologic data. After well construction, an aquifer pumping test (APT) will be conducted for the major fiesh vater pupility of producing zones dinteringed at the project site CORESPARREWILL be upload OR FIRE ARRED DISTRICT'S Vater Management Information System (WMIS).

WIRELINE

NQ CORING RODS

Collection of Lithologic Samples

The District Animocoshley draulic rotary core drilling, referred to an diamensh drilling, with a Central Mining Equipment (CMIN) 8500 FERRITAKER'S AND HER Universal Drilling Pigs (LIDP) 200D LS. The basic techniques involved in

Figure A1. Boart Longyear® NQ Wireline Coring Apparatus.

calculated. Core descriptions are made in the field using standard description procedures. Rock color names are taken from the "Rock-Color Chart" of the National Research Council (Goddard and others, 1948). The textural terms used to characterize carbonate rocks are based on the classification system of Dunham (1962). The core samples are shipped to the Florida Geological Survey for detailed lithologic descriptions of core, cuttings, and unconsolidated sediments. All lithologic samples will be archived at the Florida Geological Survey in Tallahassee, Florida.

Unconsolidated Coring

Various methods exist for obtaining core of unconsolidated material, which is extremely difficult as compared to rock coring (Shuter and Teasdale, 1989). To ensure maximum sample recovery, the District drilling crew utilizes a punch shoe adapter on the bottom of the inner barrel along with an

unconsolidated core catcher. The punch shoe extends the inner barrel beyond the bit allowing collection of the sample prior to disturbance by the bit or drilling fluid. A variety of bottom-discharge bits are used during unconsolidated coring. A thin bentonite mud may be used to help stabilize the unconsolidated material.

Rock Coring

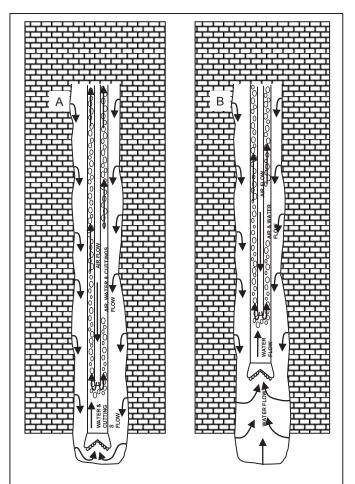
During rock coring, the District drilling crew utilizes HW and NW working casings as well as permanent casings to stabilize the core hole. NQ core drilling rods and associated products are employed during the core drilling process. Core drilling is conducted by direct-circulation rotary methods using fresh water for drilling fluid. Direct water is not effective in removing the cuttings from the core hole, therefore, a reverse-air (air-lift) discharge method (fig. A2) is used to develop the core hole every 20 feet or as necessary. The District typically uses face-discharge bits for well indurated rock core drilling.

Formation Packer Testing

Formation (off-bottom) packer testing allows discrete testing of water levels, water quality, and hydraulic parameters. A competent core hole is necessary for packer testing, meaning unconsolidated sediments and some of the shallow weathered limestone cannot be tested using this technique. The packer assembly (fig. A3) is employed by raising the NQ coring rods to a predetermined point, lowering the packer to the bottom of the rods by using a combination cable/air inflation line, and inflating the packer with nitrogen gas. This process isolates the test interval, which extends from the packer to the total depth of the core hole. Sometimes, the working casing may be used in place of the packer assembly. Test intervals are selected based on a regular routine of testing or at any distinct hydrogeologic change that warrants testing.

Collection of Water Level Data

Water level data is collected daily before core drilling. Additionally, water levels are recorded during each formation packer test after the necessary equilibration time. Equilibration is determined when the change in water level per unit time is negligible. Water levels are measured using a Solinst® water level meter. The water level is measured relative



Reverse-air drilling and water sampling procedure:

Reverse-air drilling allows cuttings to be removed without introduction of man-made drilling fluids. As air bubbles leave the airline and move up inside the rods, they expand and draw water with them, creating a suction at the bit. The water, which serves as the drilling fluid, comes from up-hole permeable zones and is natural formation water. Suction at the bit draws water and drill cuttings up the rods to be discharged at the surface (A). After cuttings are cleaned from the hole and the water clears up, a reverse-air discharge water quality sample can be collected at the surface. If a bottom-hole bailer (non-aerated) sample is desired, the rods are raised the length of a drill rod in preparation for adding another rod and airlifting is continued. This draws water from the lower portion of the hole into the wellbore (B). Airlifting is ceased and the drill rods are lowered back to bottom, filling the lower rod with bottom-hole water. After the airline is removed, the bailer is lowered inside the rods by wireline to the bottom to collect, theoretically, a bottom-hole water sample.

Figure A2. Reverse-air drilling and water sampling procedure.

to an arbitrary datum near land surface which is maintained throughout the project. These data provide a depiction of water level with core hole depth. However, these data are normally collected over several months and will include temporal variation.

Collection of Water Quality Data

Water quality samples are collected during each formation packer test. Sampling methods are consistent with the "Standard Operating Procedures for the Collection of Water Quality Samples" (Water Quality Monitoring Program, 2009). The procedure involves isolating the test interval with the off-bottom packer (fig. A3) as explained above, and air-lifting the water in the NQ coring rods. To ensure a representative sample is collected, three core hole volumes of water are removed and temperature, pH, and specific conductance are monitored for stabilization using a YSI® multi-parameter meter. Samples are collected either directly from the air-lift discharge point, with a wireline retrievable stainless steel bailer (fig. A4), or with a nested bailer. When sampling a poorly producing interval, the purge time may be substantial. The nested bailer is an alternative that is attached directly to the packer orifice thereby reducing the volume of water to be evacuated from the core hole because it collects water directly from the isolated interval through the orifice. Bailers may also be used to obtain non-aerated samples because aerated samples may have elevated pH and consequently iron precipitation.

Once the water samples are at the surface, they are transferred into a clean polypropylene beaker. A portion of the sample is bottled according to standard District procedure for laboratory analysis (SWFWMD, 2009). Two bottles, one 250 ml and one 500 ml, are filled with water filtered through a 0.45-micron filter. Another 500 ml bottle is filled with unfiltered water. A Masterflex® console pump is used to dispense the water into the bottles. The sample in the 250 ml bottle is acidified with nitric acid to a pH of 2 in order to preserve metals for analysis. The remainder is used to collect field parameters including specific conductance, temperature, pH, and chloride and sulfate concentrations. Temperature and specific conductance are measured using a YSI® multi-parameter handheld meter. Chloride and sulfate concentrations, and pH are analyzed with a YSI® 9000 photometer. The samples are delivered to the District's environmental chemistry laboratory for additional analysis. A "Standard Complete" analysis that includes pH, calcium, chloride, ion balance, iron, magnesium, potassium, silica, sodium, strontium, specific conductance, sulfate, total dissolved solids (TDS), and total alkalinity is performed on each set of samples (SWFWMD, 2009). Chain of Custody forms are used to track the samples.

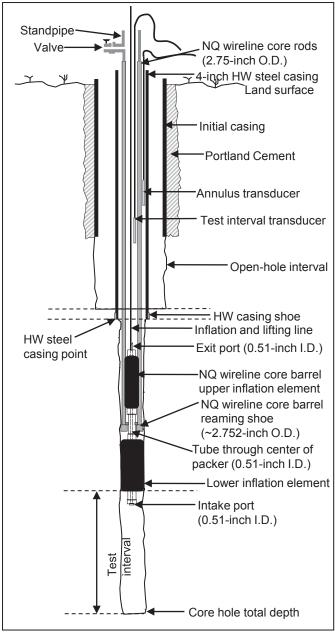


Figure A3. Formation (off-bottom) packer assembly deployed in the core hole.

The analysis of the water quality data includes the evaluation of relative ion abundance and ion or molar ratios, and the determination of water type(s). The laboratory data are used to calculate milliequivalents per liter (meg/L) and percent meg/L. Using the criteria of 50 percent or greater of relative abundance of cations and anions, the water type for each sample is determined (Hem, 1985). The data is plotted on a Piper diagram to give a graphical depiction of the relative abundance of ions in an individual sample (Domenico and Schwartz, 1998) as well as how the individual samples compare

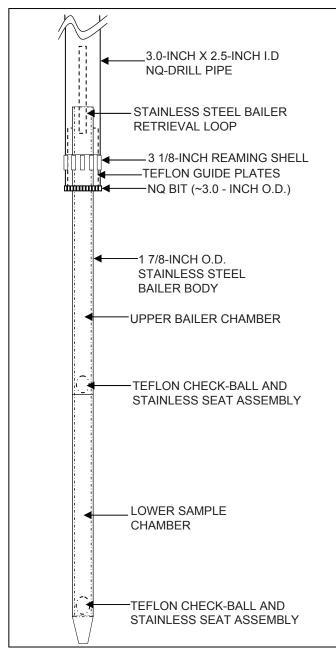


Figure A4. Diagram of the wireline retrievable bailer.

to each other. Select ion ratios are calculated for each sample to further evaluate chemical similarities or differences among waters and to help explain why certain ions change with depth. Field pH is used in analyses because it is more likely to represent the actual conditions in the water since pH is sensitive to environmental changes (Driscolll, 1986; Fetter, 2001). Additionally, total alkalinity is used as bicarbonate concentration because hydroxyl ions generally are insignificant in natural groundwater and carbonate ions typically are not present in groundwater with a pH less than 8.3 (Fetter, 2001).

Collection of Slug Test Data

Some hydraulic properties can be estimated by conducting a series of slug tests. During slug tests, the static water level in the test interval is suddenly displaced, either up or down, and the water level response is recorded as it returns to a static state. Typically, the slug tests are conducted using the off-bottom packer assembly to isolate test intervals as the core hole is advanced. KPSI® pressure transducers are used to measure the water level changes in the test interval and the annulus between the HW casing and the NQ coring rods. The annulus pressure transducer is used as a quality control device to detect water level changes indicative of a poorly seated packer or physical connection (i.e. fractures or very permeable rocks) within the formation. A third pressure transducer is used to measure air pressure during pneumatic slug testing. All pressure transducer output is recorded on a Campbell Scientific, Inc CR800 datalogger. Prior to all slug tests, the test interval is thoroughly developed.

Slug tests can be initiated several ways. The primary methods used by the District are the pneumatic slug method and the drop slug method. Core hole conditions and apparent formation properties dictate which method is used. The pneumatic slug method is used for moderate to high hydraulic conductivity formations due to the near instantaneous slug initiation. The pneumatic slug method uses a NQ rod modified to include a pressure gauge and regulator, and an electronic or manual valve. The opening is sealed with compression fittings. Air pressure is used to depress the static water level. The water level is monitored for equilibration and once it returns to the initial static water level the test is initiated. The electronic or manual valve is opened to release the air pressure causing the water level to rise (rising head test). The water level is recorded until it reaches the initial static water level. The drop slug method is used for low hydraulic conductivity formations due to the slow slug initiation. This test initiation method is slower than the pneumatic method because the water has to travel down the core hole before reaching the test interval. The drop slug method involves adding a predetermined volume of water into the NQ rods raising the static water level. A specially designed PVC funnel fitted with a ball valve placed over the NQ rods is used to deliver the water. The valve is opened releasing the water causing the water level to rise. The water level is recorded until the raised level falls (falling head test) back to static level.

Several quality assurance tests are conducted in the field in order to identify any potential sources of error in the slug test data. The quality assurance tests include evaluation of the discrepancy between the expected and observed initial displacements (Butler, 1998), evaluation of the normalized plots for head dependence and evolving skin effects, and the evaluation of the annulus water level for movement. Lastly, estimates of the hydraulic conductivity values are made based on the slug test data using AQTESOLVE® (Duffield, 2007) software by applying the appropriate analytical solution.

Slug tests in which the formation packer assembly is used all have one common source of error resulting from the orifice restriction (fig. A3). The water during the slug tests moves through NQ coring rods with an inner diameter of 2.38-inches, the orifice on the packer assembly that has an inner diameter of 0.75-inch, and the core hole that has a diameter of approximately 3-inches. The error associated with this restriction is evident as head dependence in the response data of multiple tests conducted on the same test interval with varying initial displacements. The error associated with the orifice restriction will result in an underestimation of the hydraulic conductivity values. In order to reduce the error associated with the orifice restriction, the District inserts a spacer within the zone of water level fluctuation thereby reducing the effective casing radius from 1.19 inches to 0.81 inch. A second technique used to minimize the effects caused by the orifice restrict is the use of initial displacements (slugs) of less than 1.5-feet in height. Also, if the working casing is used instead of the packer, the error is eliminated.

Geophysical Logging

Geophysical logs are useful in determining subsurface geologic and groundwater characteristics (Fetter, 2001). Geophysical logs provide three major types of information from water wells: hydrologic (water quality, aguifer characteristics, porosity, and flow zone detection), geologic (lithology, formation delineation), and physical characteristics (depth, diameter, casing depth, texture of well bore, packer points, and integrity of well construction).

Geophysical logging entails lowering the geophysical tool into the monitor well on a wireline and measuring the tool's response to the formations and water quality in and near the core hole during retrieval. Core hole geophysical logs are run during various stages of core drilling. When feasible, geophysical logs are run prior to casing advancements, while the core hole is still open to the formation.

The District uses Century[®] geophysical logging equipment. The three types of geophysical probes used are the caliper/gamma, induction, and multifunction. The multifunction tool measures natural gamma-ray [GAM (NAT)], spontaneous potential (SP), single-point resistivity (RES), short [RES(16N)], long [RES(64N)] normal resistivity. fluid temperature (TEMP) and fluid specific conductance (SP COND). Each log type is explained below.

Caliper (CAL)

Caliper logs are used to measure the diameter of the borehole. This log can identify deviations from the nominal borehole diameter and, in turn, locate cavities, washouts, and build-up. This log is useful for determining packer and casing placement because competent, well-indurated layers can be located.

Gamma [GAM(NAT)]

Natural gamma logs measure the amount of natural radiation emitted by rocks in the borehole. Radioactive elements present in certain types of geologic materials emit natural gamma radiation, thus specific rock materials can be identified from the log. Typically, clays contain high amounts of radioactive isotopes in contrast to more stable rock materials like carbonates and sands, therefore, can be identified easily. One advantage using natural gamma radiation is that it can be measured through PVC and steel casing, although it is subdued slightly by steel casing. Gamma is used chiefly to identify rock lithology and correlate stratigraphic units because it can be measured through casing and is relatively consistent.

Spontaneous Potential (SP)

Spontaneous potential logs measure the electrical potential (voltages) that result from chemical and physical changes at the contacts between different types of geological materials (Driscoll, 1986). They must be run in fluid-filled, uncased boreholes. They are useful in identifying contacts between different lithologies and stratigraphic correlation.

Single-Point Resistance (RES)

Single-point resistance logs measures the electrical resistance from rocks and fluids in the borehole to a point at land surface. Electrical resistance of the borehole materials is a measure of the current drop between the current electrode in the borehole and the electrode at land surface. The log must be run in a fluid-filled, uncased borehole.

Short-Normal [RES (16N)] and Long-Normal [RES (64N)]

Short-normal and long-normal resistivity logs measure the electrical resistivity of the borehole materials and the surrounding rocks and water by using two electrodes. The 16 and 64 refers to the space, in inches, between the potential electrodes on the logging probe. The short-normal curve indicates the resistivity of the zone close to the borehole and the long-normal has more spacing between the electrodes, therefore measures the resistivity of materials further away from the borehole (Fetter, 2001). Short-normal and long-normal logs are useful in locating highly resistive geologic materials such as limestone, dolostone, and pure, homogenous sand and low resistivity materials like clay or clayey, silty sand. Also, the logs indicate water quality changes because fresh water has high resistivity whereas poor quality water has low resistivity. Resistivity logs must be run in fluid-filled, open boreholes.

Temperature (TEMP)

Temperature logs record the water temperature in the borehole. Temperature variations may indicate water entering or exiting the borehole from different aquifers. Thus, the log is useful in locating permeable zones. The log must be run in fluid-filled boreholes.

Specific Conductance (SP COND)

Specific Conductance logs measure the capacity of borehole fluid to conduct an electrical current with depth. The log indicates the total dissolved solids concentration of the borehole fluid. The specific conductance log may be useful in determining permeable zones because zones of increased inflow or outflow may show a change in water quality.

Aquifer Pumping Tests

An APT is a controlled field experiment conducted to determine the hydraulic properties of water-bearing (aquifers) units (Stallman, 1976). APTs can be either single-well or multi-well and may partially or fully penetrate the aquifer. An APT involves pumping the aquifer at a known rate and monitoring the water level response. The general procedure, applied by the District, for conducting an APT involves design, field observation, and data analysis. Test design is based on the geologic and hydraulic setting of the site, such as knowledge of the aquifer thickness, probable range in transmissivity and storage, the presence of uncontrolled boundaries (sources/sinks), and any practical limitations imposed by equipment. Field observations of the discharge and water levels are recorded to ensure a successful test. The District measures the discharge rate using an impeller meter and circular orifice weir. The District measures water levels using pressure transducers and an electric tape. All the recording devices are calibrated and traceable to the National Institute of Standards and Technology.

Data analysis includes first making estimates of drawdown observed during the test and then using analytical and numerical methods to estimate hydraulic properties of the aquifer and adjacent confining units. Diagnostic radial flow plots and derivative analyses of APT data are utilized and are valuable tools in characterizing the type of aquifer present and specific boundary conditions that may be acting on the system during an APT.

Single-Well Aquifer Pumping Test

Single-well APTs includes one test (pumped) well within the production zone used for both pumping and monitoring the water level response. A single-well APT may include monitoring the background water level in the test well for a duration of at least twice the pumping period (Stallman, 1976). Background data collection may not be necessary if the duration of the single-well test is short and the on-site hydrogeologist does not consider background data necessary. After background data collection is complete and it is determined that a successful test can be accomplished, pumping is started. During the test, the discharge rate is monitored and controlled to less than 10 percent fluctuation to ensure a constant rate test. The water level is recorded in the test well during the drawdown (pumping) and recovery phases. Other wells outside of the production zone may be monitored in order to provide additional information on the flow system. The response data are used to estimate drawdown and then analyzed using analytical methods to estimate the hydraulic properties of the aquifer and adjacent confining units. Typically, response data is analyzed using AQTESOLVE® (Duffield, 2007) software by applying the appropriate analytical solution.

Multi-Well Aquifer Pumping Test

Multi-well APTs involve a test (pumped) well and at least one observation well for monitoring the water level response in the production zone. Background water level data is collected for a period of at least twice the planned pumping period (Stallman, 1976). The background data allows for the determination of whether a successful test can be conducted and permits the estimation of drawdown. After the background data collection period is complete and it is determined that a successful test can be completed, pumping is started. During the test, the discharge rate is monitored and controlled to less than 10 percent fluctuation. The water level response is recorded in both the test well and the observation well(s) during the drawdown (pumping) and recovery phases. Other wells outside of the production zone may be monitored in order to provide additional information on the flow system. The response data are used to estimate drawdown and then analyzed using analytical or numerical methods to estimate the hydraulic properties of the aquifer and adjacent confining units. Typically, response data is analyzed using AQTESOLVE® (Duffield, 2007) software by applying the appropriate analytical solution.

References

- Butler, J.J. 1998, The Design, Performance, and Analysis of Slug Testing: Boca Raton, Florida, Lewis Publishers, 252 p.
- Domenico, P.A., and Schwartz, F.A. 1998, Physical and Chemical Hydrogeology (2d ed.): New York, John Wiley & Sons, Inc., 528 p.
- Driscolli, Fletcher G., 1986, Groundwater and Wells (2d ed.): St. Paul, Minnesota, Johnson Division, 1089 p.

- Duffield, G. M., 2007, AQTESOLV for Windows, Professional Version 4.5 [software]: Reston, VA, HydroSOLV, Inc.
- Dunham, R. J., 1962, Classification of carbonate rocks according to depositional texture, in Ham, W. E. ed., Classification of carbonate rocks: American Association of Petroleum Geologists Memoir 1, p. 108-121.
- Fetter, C.W. 2001, Applied Hydrogeology: Upper Saddle River, New Jersey, Prentice Hall, 598 p.
- Goddard, E.N., and others, 1948, Rock-Color Chart: Washington, D.C., National Research Council, 6p. (Republished by Geological Society of America, 1951; reprinted 1963, 1970, 1975).
- Hem, J. D. 1989, Study and interpretation of the chemical characteristics of natural water (3d ed.): U.S. Geological Survey Water-Supply Paper 2254.
- Shuter, Eugene, and Teasdale, W.E. 1989, Applications of Drilling, Coring, and Sampling Techniques to Test Holes and Wells: U.S. Geological Survey Techniques of Water-Resources Investigations Report 02-F1.
- Southwest Florida Water Management District (SWFWMD), 2009, Quality Control for Southwest Florida Water Management District: Brooksville, Florida, Southwest Florida Water Management District, 125 p.
- Stallman, 1976, Aquifer-Test Design, Observation and Data Analysis: U.S. Geological Survey Techniques of Water-Resource Investigations Report 03-B1.
- Water Quality Monitoring Program, 2009, Standard Operating Procedures for the Collection of Water Quality Samples (rev. 8): Brooksville, FL., Southwest Florida Water Management District. 54 p.

Appendix B. Well As-Built Diagrams for the ROMP 119.5 Well Site in Marion County, Florida

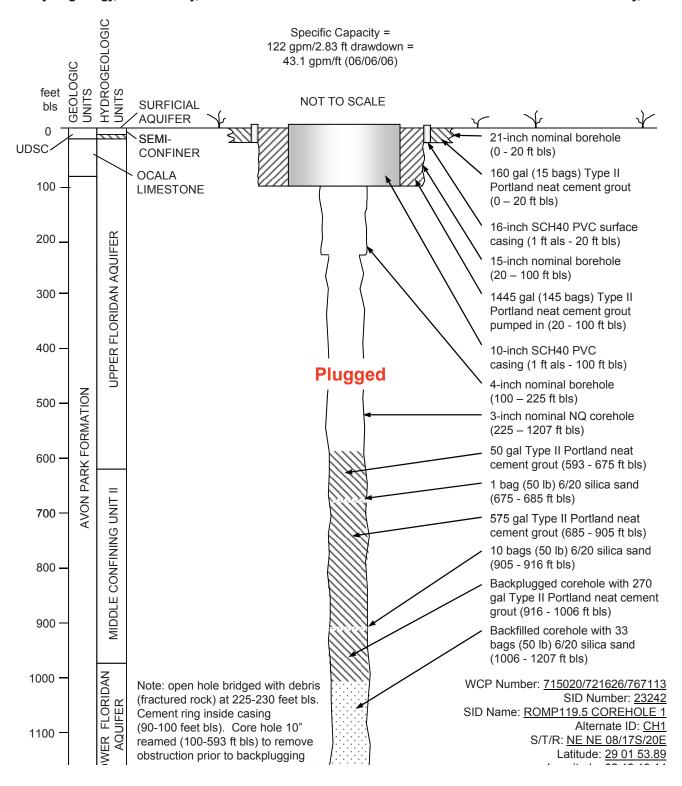


Figure B1. Well as-built diagram for core hole 1 at the ROMP 119.5 well site in Marion County, Florida.

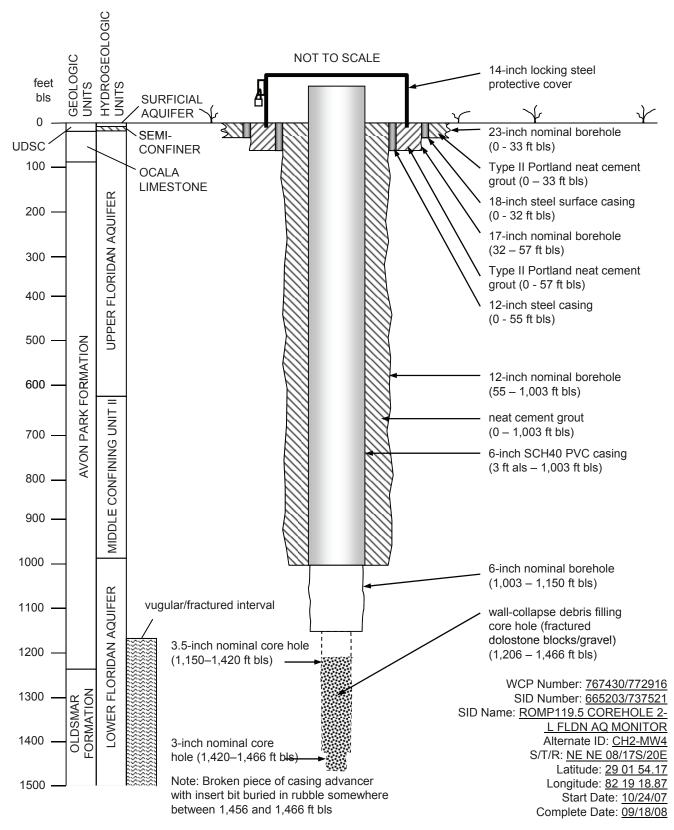


Figure B2. Well as-built diagram for the core hole 2/Lower Floridan aquifer monitor at the ROMP 119.5 well site in Marion County, Florida.

44 Hydrogeology, Water Quality, and Well Construction at the ROMP 119.5 - Ross Pond Site in Marion County, Florida

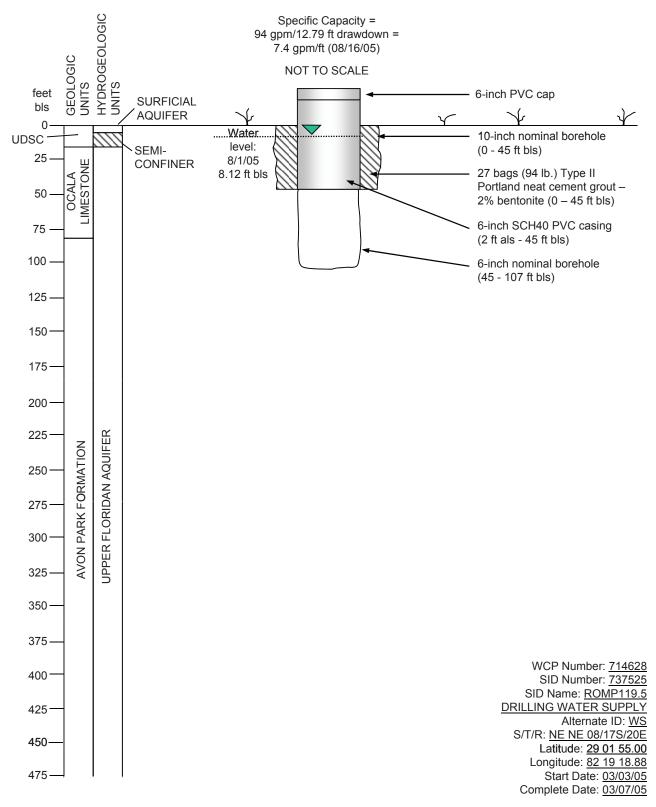
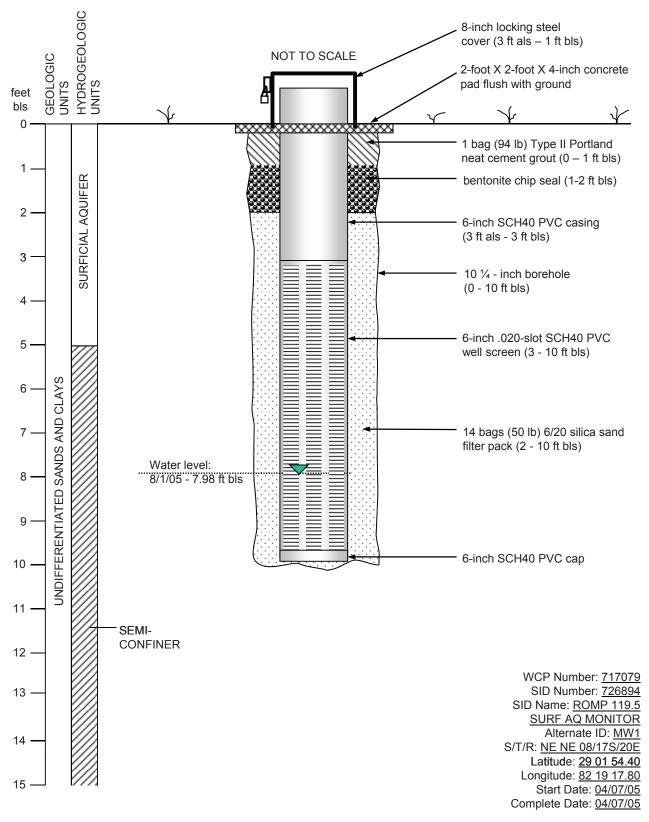


Figure B3. Well as-built diagram for the drilling water supply well at the ROMP 119.5 well site in Marion County, Florida.



[bls, below land surface; ft, feet; als, above land surface; lb, pounds; SCH, schedule; PVC, polyvinyl chloride; WCP, well construction permit; SID, Site identification; S/T/R, section/township/range]

Figure B4. Well as-built diagram for the surficial aquifer monitor at the ROMP 119.5 well site in Marion County, Florida.

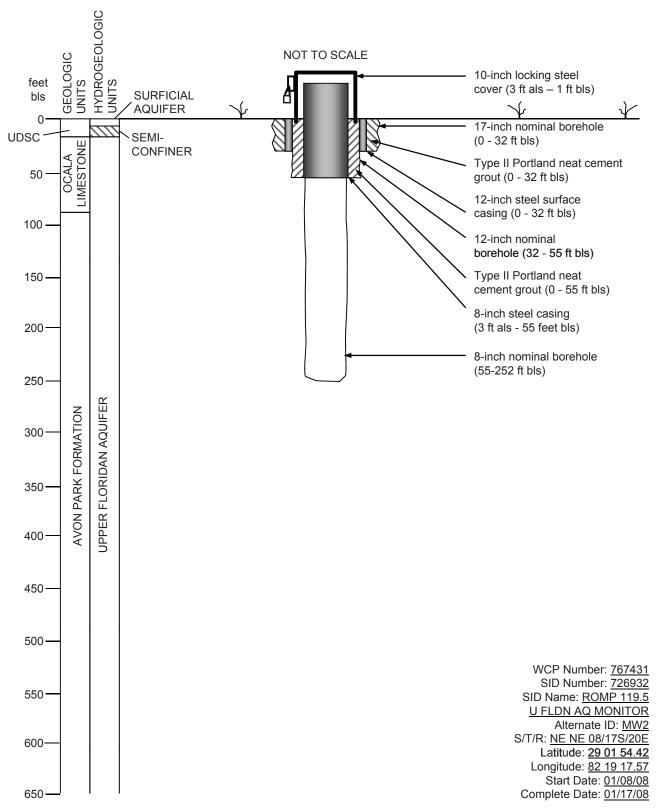


Figure B5. Well as-built diagram for the Upper Floridan aquifer monitor at the ROMP 119.5 well site in Marion County, Florida.

.

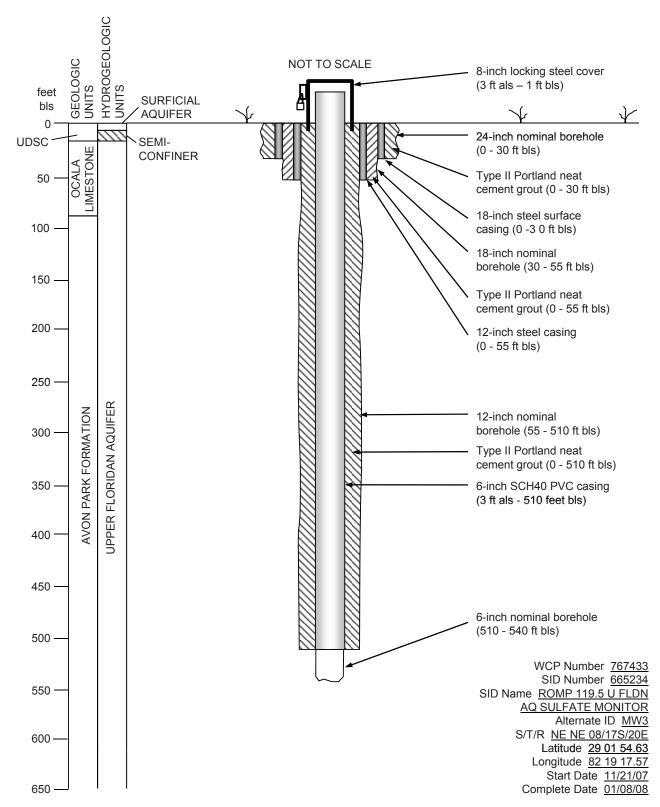


Figure B6. Well as-built diagram for the Upper Floridan aquifer sulfate monitor at the ROMP 119.5 well site in Marion County, Florida.




Figure B7. Well as-built diagram for the Upper Floridan aquifer monitor (Marion 1 Tract) at the ROMP 119.5 well site in Marion County, Florida.

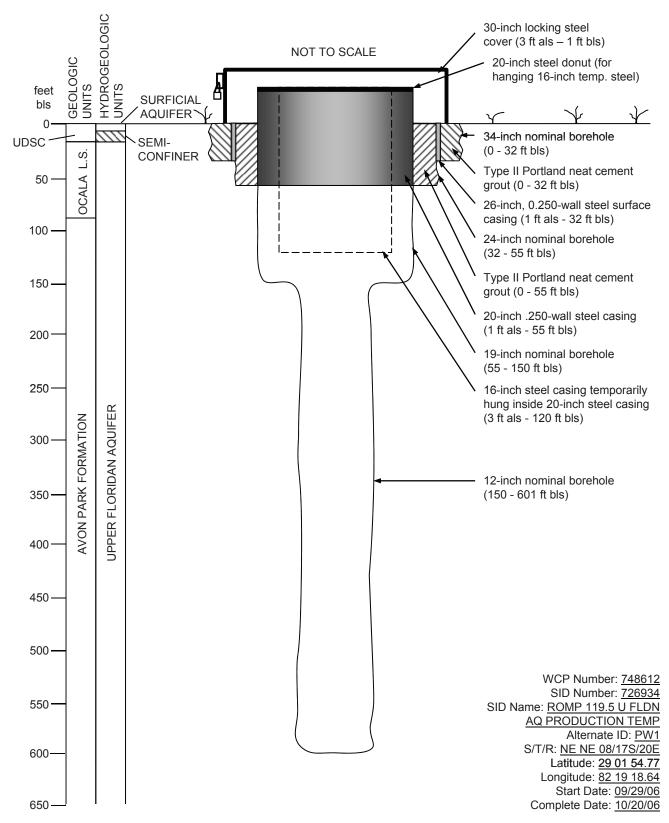


Figure B8. Well as-built diagram for the Upper Floridan aquifer temporary production well at the ROMP 119.5 well site in Marion County, Florida.

Figure B9. Well as-built diagram for the Upper Floridan aquifer temporary observation well (OB1) at the ROMP 119.5 well site in Marion County, Florida.

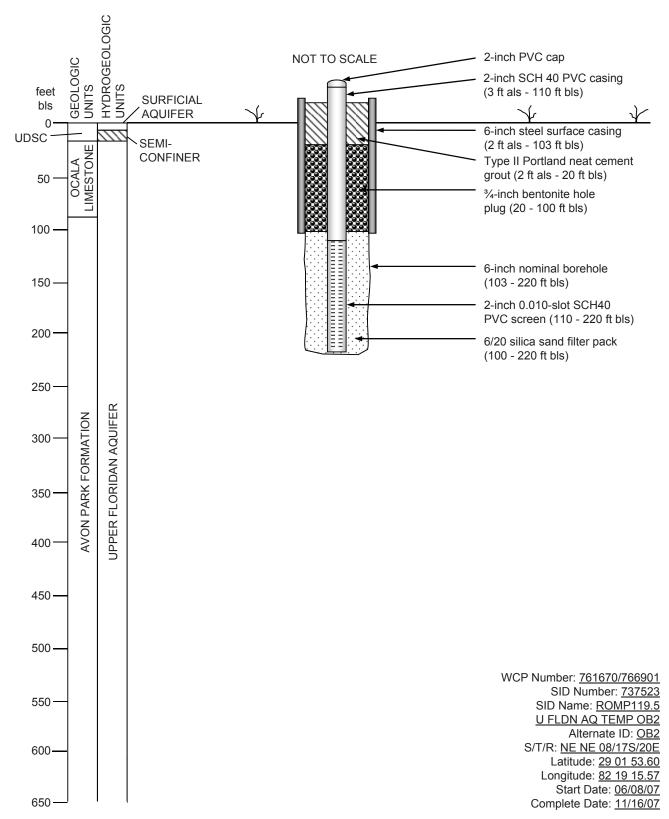


Figure B10. Well as-built diagram for the Upper Floridan aquifer temporary observation well (OB2) at the ROMP 119.5 well site in Marion County, Florida.

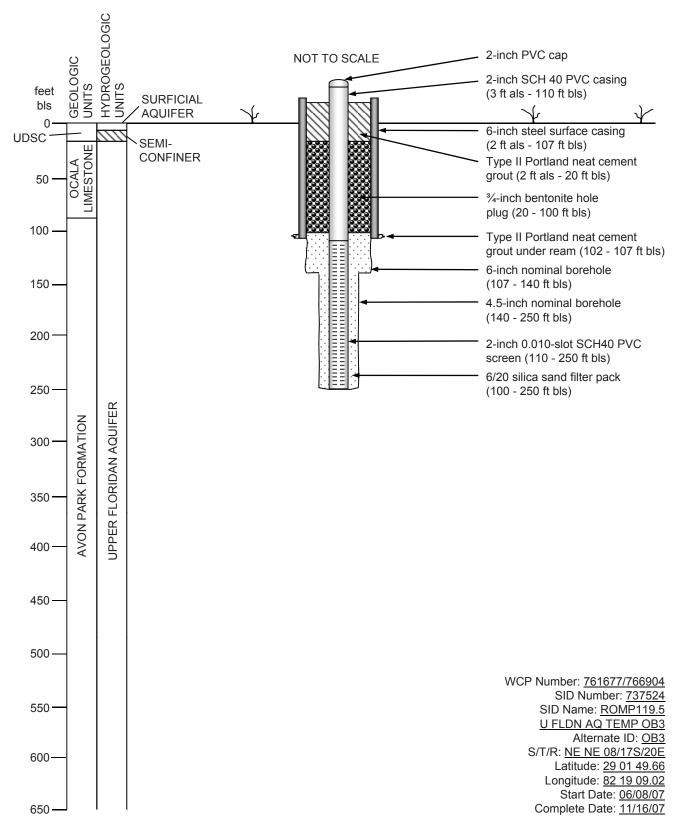


Figure B11. Well as-built diagram for the Upper Floridan aquifer temporary observation well (OB3) at the ROMP 119.5 well site in Marion County, Florida.

Appendix C1. Lithologic Log for Core Hole 1 at the ROMP 119.5 Well Site in Marion County, Florida

54 Hydrogeology, Water Quality, and Well Construction at the ROMP 119.5 – Ross Pond Site in Marion County, Florida

LITHOLOGIC WELL LOG PRINTOUT SOURCE - FGS

WELL NUMBER: W-18798 COUNTY - MARION

TOTAL DEPTH: 1207 FT. LOCATION: T.17S R.20E S. 8

SAMPLES - NONE LAT = 29D 01M 53S

LON = 82D 19M 17S

COMPLETION DATE: N/A ELEVATION: 60 FT

OTHER TYPES OF LOGS AVAILABLE - NONE

OWNER/DRILLER:

WORKED BY:Nick John (0-400, 794-1160); Josue Gallegos (400-549); Michelle Ladle (549-794, 1160-1207) ROMP 119.5

Samples Described 2009

0.0 - 15.0 090UDSC UNDIFFERENTIATED SAND AND CLAY

15.0 - 70.0 1240CAL OCALA GROUP 70.0 - 1207.0 124AVPK AVON PARK FM.

- 0 5 SAND; YELLOWISH GRAY TO LIGHT OLIVE GRAY
 30% POROSITY: INTERGRANULAR
 GRAIN SIZE: FINE; RANGE: FINE TO COARSE
 ROUNDNESS: ROUNDED TO SUB-ANGULAR; MEDIUM SPHERICITY
 UNCONSOLIDATED
 ACCESSORY MINERALS: LIMONITE-03%, PLANT REMAINS-01%
 CLAY-02%, SILT-02%
- 5 6.7 SAND; YELLOWISH GRAY
 25% POROSITY: INTERGRANULAR, INTRAGRANULAR
 GRAIN SIZE: FINE; RANGE: VERY FINE TO MEDIUM
 ROUNDNESS: SUB-ANGULAR TO SUB-ROUNDED; MEDIUM SPHERICITY
 UNCONSOLIDATED
 ACCESSORY MINERALS: CLAY-20%, LIMONITE-01%
- 6.7- 10 SAND; YELLOWISH GRAY
 25% POROSITY: INTERGRANULAR, INTRAGRANULAR
 GRAIN SIZE: FINE; RANGE: VERY FINE TO MEDIUM
 ROUNDNESS: SUB-ANGULAR TO SUB-ROUNDED; MEDIUM SPHERICITY
 UNCONSOLIDATED
 ACCESSORY MINERALS: CLAY-20%, LIMONITE-01%
 LESS THAN 1% HEAVY MINERALS. INTERVAL HAS HIGHER INDURATION
 THAN PREVIOUS INTERVAL ONLY WHEN DRY; WHEN CORE IS WET, THE
 CLAY BREAKS UP. CONTAINS SOME CLAY LENSES RANGING IN
 THICKNESS FROM 1-2MM AND LENGTH FROM 2-20MM. IRON STAINING
 ON SURFACE.
- 10 15.2 SAND; YELLOWISH GRAY
 25% POROSITY: INTERGRANULAR, INTRAGRANULAR
 GRAIN SIZE: FINE; RANGE: VERY FINE TO MEDIUM
 ROUNDNESS: SUB-ANGULAR TO SUB-ROUNDED; HIGH SPHERICITY
 UNCONSOLIDATED
 ACCESSORY MINERALS: CLAY-20%
 COMPLETELY BREAKS APART WHEN WET AND IS COMPLETELY
 UNINDURATED. IRON STAINING ON SURFACE.
- 15.2- 17.5 PACKSTONE; YELLOWISH GRAY
 20% POROSITY: INTERGRANULAR
 GRAIN TYPE: SKELTAL CAST, SKELETAL, CRYSTALS

85% ALLOCHEMICAL CONSTITUENTS
GRAIN SIZE: FINE; RANGE: VERY FINE TO COARSE
POOR INDURATION
CEMENT TYPE(S): CALCILUTITE MATRIX
OTHER FEATURES: MEDIUM RECRYSTALLIZATION
FOSSILS: BENTHIC FORAMINIFERA, ECHINOID, FOSSIL FRAGMENTS
MOSTLY COMPRISED OF SKELETAL FRAGMENTS WHICH ARE DIFFICULT
TO ID. CALCITE CRYSTALS ARE GENERALLY SUBHEDRAL (10%).
CONTAINS ECHINOID SPINES. CONTAINS AMPHISTEGINA PINARENSIS
COSDENI. 60% RECOVERY (15-20 FT).

17.5- 20 AS ABOVE

- 20 22.5 PACKSTONE; YELLOWISH GRAY
 20% POROSITY: INTERGRANULAR, PIN POINT VUGS, MOLDIC
 GRAIN TYPE: SKELTAL CAST, SKELETAL, CRYSTALS
 60% ALLOCHEMICAL CONSTITUENTS
 GRAIN SIZE: FINE; RANGE: VERY FINE TO COARSE
 POOR INDURATION
 CEMENT TYPE(S): CALCILUTITE MATRIX
 FOSSILS: BENTHIC FORAMINIFERA, ECHINOID, MOLLUSKS
 40% RECOVERY (20-25 FT). CONTAINS MILIOLIDS. CONTAINS
 EITHER NUMMULITES V. OR AMPHISTEGINA PINARENSIS COSDENI(
 CAN'T SPECIFY DUE TO PRESERVATION). ECHINOID SPINES
 PRESENT.
- 22.5- 28 PACKSTONE; YELLOWISH GRAY
 15% POROSITY: INTERGRANULAR, PIN POINT VUGS
 GRAIN TYPE: SKELTAL CAST, SKELETAL
 75% ALLOCHEMICAL CONSTITUENTS
 GRAIN SIZE: FINE; RANGE: VERY FINE TO VERY COARSE
 POOR INDURATION
 CEMENT TYPE(S): CALCILUTITE MATRIX
 FOSSILS: BENTHIC FORAMINIFERA, ECHINOID, MOLLUSKS
 13% RECOVERY (25-30 FT). CONTAINS MILIOLIDS. CONTAINS
 EITHER NUMMULITES V. OR AMPHISTEGINA PINARENSIS COSDENI(
 CAN'T SPECIFY DUE TO PRESERVATION). ECHINOID SPINES
 PRESENT.
- 28 30 GRAINSTONE; YELLOWISH GRAY
 30% POROSITY: INTERGRANULAR, INTRAGRANULAR
 GRAIN TYPE: SKELTAL CAST, SKELETAL, CRYSTALS
 UNCONSOLIDATED
 OTHER FEATURES: DOLOMITIC, GRANULAR
 MEDIUM RECRYSTALLIZATION
 FOSSILS: BENTHIC FORAMINIFERA, FOSSIL FRAGMENTS
 LOW DOLOMITIC ALTERATION EVIDENCED BY RELATIVELY SLOW
 RESPONSE TO ALIZARIN RED AND LOW REACTION TO HCL.
 NUMMULITES V. COMPRISES 70% OF LOOSE CARBONATE GRAVEL.
 REMAINING 30% OF SAMPLE IS MOSTLY SAND & GRAVEL SIZE
 GRAINSTONE CLASTS.
- 30 35 GRAINSTONE; YELLOWISH GRAY
 15% POROSITY: INTERGRANULAR, PIN POINT VUGS
 GRAIN TYPE: SKELETAL, SKELTAL CAST
 95% ALLOCHEMICAL CONSTITUENTS
 GRAIN SIZE: FINE; RANGE: VERY FINE TO GRANULE
 POOR INDURATION
 CEMENT TYPE(S): CALCILUTITE MATRIX
 OTHER FEATURES: MEDIUM RECRYSTALLIZATION

FOSSILS: BENTHIC FORAMINIFERA
NUMMULITES VANDERSTOKI. 6% RECOVERY (30-35 FT).

- 35 40 PACKSTONE; YELLOWISH GRAY
 20% POROSITY: INTERGRANULAR
 GRAIN TYPE: SKELETAL, SKELTAL CAST, CRYSTALS
 50% ALLOCHEMICAL CONSTITUENTS
 GRAIN SIZE: MEDIUM; RANGE: VERY FINE TO VERY COARSE
 POOR INDURATION
 CEMENT TYPE(S): CALCILUTITE MATRIX
 FOSSILS: ECHINOID, BENTHIC FORAMINIFERA, FOSSIL FRAGMENTS
 CONTAINS ECHINOID SPINES. CONTAINS NUMMULITES VANDERSTOKI.
 10% RECOVERY (35-40 FT)
- 40 45 AS ABOVE 10% RECOVERY (40-45 FT).
- 45 50 GRAINSTONE; YELLOWISH GRAY
 20% POROSITY: INTERGRANULAR, INTRAGRANULAR, MOLDIC
 GRAIN TYPE: SKELTAL CAST, PELLET, CRYSTALS
 95% ALLOCHEMICAL CONSTITUENTS
 GRAIN SIZE: FINE; RANGE: VERY FINE TO GRAVEL
 POOR INDURATION
 CEMENT TYPE(S): CALCILUTITE MATRIX
 OTHER FEATURES: MEDIUM RECRYSTALLIZATION
 FOSSILS: FOSSIL FRAGMENTS, BENTHIC FORAMINIFERA, BRYOZOA
 ECHINOID
 8% RECOVERY (45-50 FT).
- 50 52 PACKSTONE; LIGHT GRAY TO YELLOWISH GRAY
 20% POROSITY: INTERGRANULAR, INTRAGRANULAR, MOLDIC
 GRAIN TYPE: SKELTAL CAST, PELLET
 80% ALLOCHEMICAL CONSTITUENTS
 GRAIN SIZE: MEDIUM; RANGE: VERY FINE TO VERY COARSE
 POOR INDURATION
 CEMENT TYPE(S): CALCILUTITE MATRIX, DOLOMITE CEMENT
 OTHER FEATURES: DOLOMITIC
 FOSSILS: BENTHIC FORAMINIFERA, FOSSIL FRAGMENTS
 FOSSIL MOLDS
 33% RECOVERY (50-55 FT). CONTAINS MILIOLIDS. GRAY COLOR
 MAKES SAMPLE LOOK LIKE DOLOSTONE. HOWEVER SAMPLE REACTS
 STRONGLY TO HCL AND RAPIDLY CHANGES TO PINK WITH
 APPLICATION OF ALIZARIN RED.
- 55 DOLOSTONE; LIGHT GRAY TO YELLOWISH GRAY
 15% POROSITY: MOLDIC, VUGULAR, INTERGRANULAR
 50-90% ALTERED; ANHEDRAL
 GRAIN SIZE: MICROCRYSTALLINE
 RANGE: MICROCRYSTALLINE TO VERY FINE; MODERATE INDURATION
 CEMENT TYPE(S): DOLOMITE CEMENT, CALCILUTITE MATRIX
 FOSSILS: BENTHIC FORAMINIFERA, ECHINOID, MOLLUSKS
 FOSSIL MOLDS
 CONTAINS MILIOLIDS. CORE IS NOT COMPLETELY DOLOMITIZED.
 REACTS MODERATELY STRONG TO HCL AND CHANGES MODERATELY FAST
 TO PINK WITH APPLICATION OF ALIZARIN RED. HAS TEXTURE OF A
 PACKSTONE. HIGH PELLET CONTENT (~30%).
- 55 60 DOLOSTONE; LIGHT GRAY TO YELLOWISH GRAY
 20% POROSITY: MOLDIC, VUGULAR, INTERGRANULAR
 50-90% ALTERED; ANHEDRAL

GRAIN SIZE: MICROCRYSTALLINE
RANGE: MICROCRYSTALLINE TO VERY FINE; POOR INDURATION
CEMENT TYPE(S): DOLOMITE CEMENT, CALCILUTITE MATRIX
FOSSILS: BENTHIC FORAMINIFERA, ECHINOID, MOLLUSKS
FOSSIL MOLDS, CORAL
25% RECOVERY (55-60 FT). CONTAINS MILIOLIDS. CORE IS NOT
COMPLETELY DOLOMITIZED. REACTS MODERATELY STRONG TO HCL AND
CHANGES MODERATELY FAST TO PINK WITH APPLICATION OF
ALIZARIN RED. HAS TEXTURE OF A PACKSTONE TO GRAINSTONE.
HIGH PELLET CONTENT (~30%).

- 60 65 AS ABOVE
- 65 70 AS ABOVE
- 70 75 PACKSTONE; LIGHT GRAY TO YELLOWISH GRAY 25% POROSITY: INTERGRANULAR, INTRAGRANULAR, MOLDIC GRAIN TYPE: SKELTAL CAST, PELLET 80% ALLOCHEMICAL CONSTITUENTS GRAIN SIZE: MEDIUM; RANGE: VERY FINE TO VERY COARSE POOR INDURATION CEMENT TYPE(S): CALCILUTITE MATRIX, DOLOMITE CEMENT OTHER FEATURES: DOLOMITIC FOSSILS: BENTHIC FORAMINIFERA, ECHINOID, MOLLUSKS FOSSIL MOLDS, FOSSIL FRAGMENTS SOME SECTIONS ARE COMPRISED OF LOOSE GRAVEL OF DESCRIBED. CONTAINS MILIOLIDS. GRAY COLOR MAKES SAMPLE LOOK LIKE DOLOSTONE. HOWEVER SAMPLE REACTS STRONGLY TO HCL AND RAPIDLY CHANGES TO PINK WITH APPLICATION OF ALIZARIN RED. 25% RECOVERY (70-75 FT). AMPHISTEGINA PINARENSIS COSDENI PRESENT.
- 75 75.8 DOLOSTONE; LIGHT GRAY TO YELLOWISH GRAY
 25% POROSITY: INTERGRANULAR, INTRAGRANULAR, MOLDIC
 50-90% ALTERED; SUBHEDRAL
 GRAIN SIZE: MICROCRYSTALLINE
 RANGE: MICROCRYSTALLINE TO VERY FINE; MODERATE INDURATION
 CEMENT TYPE(S): DOLOMITE CEMENT, CALCILUTITE MATRIX
 FOSSILS: BENTHIC FORAMINIFERA, MOLLUSKS, FOSSIL MOLDS
 30% RECOVERY (75-80 FT). CONTAINS MILIOLIDS. CORE IS NOT
 COMPLETELY DOLOMITIZED. REACTS MODERATELY STRONG TO HCL AND
 CHANGES MODERATELY FAST TO PINK WITH APPLICATION OF
 ALIZARIN RED. HAS TEXTURE OF A PACKSTONE. HIGH PELLET
 CONTENT (~30%). CONTAINS DICTYOCONUS AMERICANUS.
- 75.8- 80 DOLOSTONE; LIGHT GRAY TO VERY LIGHT GREEN
 25% POROSITY: INTERGRANULAR, INTRAGRANULAR, PIN POINT VUGS
 50-90% ALTERED; SUBHEDRAL
 GRAIN SIZE: MICROCRYSTALLINE
 RANGE: MICROCRYSTALLINE TO VERY FINE; MODERATE INDURATION
 CEMENT TYPE(S): DOLOMITE CEMENT, CALCILUTITE MATRIX
 FOSSILS: BENTHIC FORAMINIFERA, MOLLUSKS, ECHINOID, CONES
 CORE IS NOT COMPLETELY DOLOMITIZED. REACTS MODERATELY
 STRONG TO HCL AND CHANGES MODERATELY FAST TO PINK WITH
 APPLICATION OF ALIZARIN RED. HAS TEXTURE OF A PACKSTONE.
 HIGH PELLET CONTENT (~30%). CONTAINS DICTYOCONUS
 AMERICANUS. 35% RECOVERY (80-85).
- 80 81.7 DOLOSTONE; LIGHT GRAY TO YELLOWISH GRAY
 25% POROSITY: INTERGRANULAR, INTRAGRANULAR, PIN POINT VUGS

50-90% ALTERED; SUBHEDRAL
GRAIN SIZE: MICROCRYSTALLINE
RANGE: MICROCRYSTALLINE TO MEDIUM; POOR INDURATION
CEMENT TYPE(S): DOLOMITE CEMENT, CALCILUTITE MATRIX
ACCESSORY MINERALS: PYRITE-02%
FOSSILS: BENTHIC FORAMINIFERA, CONES
CORE IS NOT COMPLETELY DOLOMITIZED. REACTS MODERATELY
STRONG TO HCL AND CHANGES MODERATELY FAST TO PINK WITH
APPLICATION OF ALIZARIN RED. HAS TEXTURE OF A PACKSTONE.
HIGH PELLET CONTENT (~30%). CONTAINS DICTYOCONUS
AMERICANUS.

81.7- 85 GRAINSTONE; YELLOWISH GRAY TO VERY LIGHT ORANGE 20% POROSITY: INTERGRANULAR GRAIN TYPE: INTRACLASTS, SKELETAL 01% ALLOCHEMICAL CONSTITUENTS GRAIN SIZE: COARSE; RANGE: VERY FINE TO GRANULE POOR INDURATION CEMENT TYPE(S): CALCILUTITE MATRIX, CLAY MATRIX ACCESSORY MINERALS: CLAY-20% OTHER FEATURES: MUDDY FOSSILS: FOSSIL FRAGMENTS

85 - 86 DOLOSTONE; YELLOWISH GRAY
02% POROSITY: INTERGRANULAR, MOLDIC, PIN POINT VUGS
50-90% ALTERED; SUBHEDRAL
GRAIN SIZE: MICROCRYSTALLINE
RANGE: MICROCRYSTALLINE TO VERY FINE; MODERATE INDURATION
CEMENT TYPE(S): DOLOMITE CEMENT
ACCESSORY MINERALS: CLAY-05%, PYRITE-03%, ORGANICS-01%
OTHER FEATURES: SPECKLED
FOSSILS: FOSSIL MOLDS
IN SOME ZONES: SPECKLED WITH FINE TO MEDIUM PYRITE. 57%
RECOVERY (85-90 FT).

86 - 90 DOLOSTONE; YELLOWISH GRAY
01% POROSITY: MOLDIC, PIN POINT VUGS; 50-90% ALTERED
SUBHEDRAL
GRAIN SIZE: VERY FINE; RANGE: MICROCRYSTALLINE TO FINE
GOOD INDURATION
CEMENT TYPE(S): DOLOMITE CEMENT
ACCESSORY MINERALS: ORGANICS-03%
OTHER FEATURES: SPECKLED
FOSSILS: FOSSIL MOLDS, MOLLUSKS

- 90 91 AS ABOVE
- 91 91.9 DOLOSTONE; YELLOWISH GRAY
 02% POROSITY: INTERGRANULAR, MOLDIC, PIN POINT VUGS
 50-90% ALTERED; SUBHEDRAL
 GRAIN SIZE: MICROCRYSTALLINE
 RANGE: MICROCRYSTALLINE TO MICROCRYSTALLINE
 MODERATE INDURATION
 CEMENT TYPE(S): DOLOMITE CEMENT
 ACCESSORY MINERALS: ORGANICS-02%
 OTHER FEATURES: SPECKLED
 FOSSILS: FOSSIL MOLDS
- 91.9- 93.8 DOLOSTONE; YELLOWISH GRAY
 02% POROSITY: PIN POINT VUGS, MOLDIC; 50-90% ALTERED

SUBHEDRAL

GRAIN SIZE: VERY FINE; RANGE: MICROCRYSTALLINE TO FINE

GOOD INDURATION

ACCESSORY MINERALS: ORGANICS-01%

OTHER FEATURES: SPECKLED FOSSILS: FOSSIL MOLDS

93.8- 94.5 SILT-SIZE DOLOMITE; LIGHT OLIVE GRAY
15% POROSITY: INTERGRANULAR; POOR INDURATION
CEMENT TYPE(S): DOLOMITE CEMENT, CLAY MATRIX
ACCESSORY MINERALS: CLAY-20%
OTHER FEATURES: MUDDY
BECOMES STICKY/SLICK MUD WHEN WET.

94.5- 95 DOLOSTONE; YELLOWISH GRAY TO YELLOWISH GRAY
03% POROSITY: MOLDIC, INTERGRANULAR, PIN POINT VUGS
50-90% ALTERED; SUBHEDRAL
GRAIN SIZE: FINE; RANGE: MICROCRYSTALLINE TO FINE
GOOD INDURATION

CEMENT TYPE(S): DOLOMITE CEMENT, CALCILUTITE MATRIX

ACCESSORY MINERALS: ORGANICS-01%

OTHER FEATURES: FOSSILIFEROUS

FOSSILS: BENTHIC FORAMINIFERA, FOSSIL FRAGMENTS FOSSIL MOLDS

SOME SKELETAL PARTS ARE NOT COMPLETELY DOLOMITIZED AND REACTS MODERATELY WELL TO HCL. HIGH MILIOLID CONTENT. INTERVAL HAS PACKSTONE TO GRAINSTONE TEXTURE, WITH VAST MAJORITY OF ALLOCHEMS COMPRISED OF FORAMS. MANY FORAMS DIFFICULT TO ID DUE TO HIGH RECRYSTALLIZATION.

95 - 98.6 MUDSTONE; YELLOWISH GRAY

15% POROSITY: INTERGRANULAR

GRAIN TYPE: SKELETAL; 01% ALLOCHEMICAL CONSTITUENTS

GRAIN SIZE: FINE; RANGE: VERY FINE TO FINE

POOR INDURATION

CEMENT TYPE(S): CALCILUTITE MATRIX

OTHER FEATURES: CHALKY FOSSILS: FOSSIL FRAGMENTS

98.6- 100 DOLOSTONE; YELLOWISH GRAY

05% POROSITY: INTERGRANULAR, PIN POINT VUGS, MOLDIC

50-90% ALTERED; SUBHEDRAL

GRAIN SIZE: VERY FINE

RANGE: MICROCRYSTALLINE TO VERY FINE

ACCESSORY MINERALS: ORGANICS-01%

OTHER FEATURES: SPECKLED

100 - 102.5 DOLOSTONE; YELLOWISH GRAY

15% POROSITY: INTERGRANULAR, PIN POINT VUGS, MOLDIC

50-90% ALTERED; SUBHEDRAL

GRAIN SIZE: VERY FINE

RANGE: MICROCRYSTALLINE TO VERY FINE; GOOD INDURATION

CEMENT TYPE(S): DOLOMITE CEMENT

ACCESSORY MINERALS: ORGANICS-62%

OTHER FEATURES: SPECKLED

FOSSILS: FOSSIL MOLDS, MOLLUSKS

60% RECOVERY (100-105 FT).

102.5- 105.3 DOLOSTONE; YELLOWISH GRAY

15% POROSITY: INTERGRANULAR, PIN POINT VUGS, MOLDIC

50-90% ALTERED; SUBHEDRAL

GRAIN SIZE: VERY FINE

RANGE: MICROCRYSTALLINE TO VERY FINE; GOOD INDURATION

CEMENT TYPE(S): DOLOMITE CEMENT

ACCESSORY MINERALS: ORGANICS-03%

VUG & MOLD CONTENT IS VARIABLE THROUGHOUT INTERVAL. ALTERNATES BETWEEN LARGER, MORE CONCENTRATED ZONES OF VUGS/MOLDS & ZONES OF LOW VUG/MOLD CONTENT. MOTTLED WITH COARSE TO GRANULAR SIZED, DARK, ORGANIC SECTIONS. SOME SKELETAL FRAGMENTS ARE NOT COMPLETELY DOLOMITIZED. THESE

FRAGMENTS ARE CREAMY WHITE, CONTRASTING WITH THE BROWN

SUGAR LIKE COLOR OF THE DOLOSTONE.

105.3- 107.5 WACKESTONE; YELLOWISH GRAY

15% POROSITY: INTERGRANULAR, PIN POINT VUGS, MOLDIC

GRAIN TYPE: SKELTAL CAST, CRYSTALS

15% ALLOCHEMICAL CONSTITUENTS

GRAIN SIZE: FINE; RANGE: VERY FINE TO VERY COARSE

MODERATE INDURATION

CEMENT TYPE(S): CALCILUTITE MATRIX, DOLOMITE CEMENT

ACCESSORY MINERALS: DOLOMITE-30%

OTHER FEATURES: HIGH RECRYSTALLIZATION, DOLOMITIC

FOSSILS: FOSSIL MOLDS, BENTHIC FORAMINIFERA

FORAMS ARE DIFFICULT TO ID DUE TO HIGH RECRYSTALLIZATION.

MANY ARE MOLDS & CASTS. POSSIBLY LEPIDOCYCLINA SP.

107.5- 108.8 GRAINSTONE; YELLOWISH GRAY TO YELLOWISH GRAY

20% POROSITY: INTERGRANULAR

GRAIN TYPE: SKELTAL CAST, CRYSTALS

05% ALLOCHEMICAL CONSTITUENTS

GRAIN SIZE: MEDIUM; RANGE: VERY FINE TO MEDIUM

POOR INDURATION

CEMENT TYPE(S): CALCILUTITE MATRIX, DOLOMITE CEMENT

CLAY MATRIX

ACCESSORY MINERALS: DOLOMITE-30%, CLAY-10%, ORGANICS-01%

OTHER FEATURES: HIGH RECRYSTALLIZATION, DOLOMITIC

FOSSILS: FOSSIL FRAGMENTS, WORM TRACES

108.8- 110.6 DOLOSTONE; YELLOWISH GRAY

15% POROSITY: INTERGRANULAR, PIN POINT VUGS, MOLDIC

50-90% ALTERED; SUBHEDRAL

GRAIN SIZE: VERY FINE

RANGE: MICROCRYSTALLINE TO VERY FINE; MODERATE INDURATION

CEMENT TYPE(S): DOLOMITE CEMENT

ACCESSORY MINERALS: ORGANICS-01%

FOSSILS: FOSSIL MOLDS

PP VUGS COMPRISE ~5% OF SAMPLE VOLUME.

110.6- 111 AS ABOVE

BETTER INDURATED THAN ABOVE INTERVAL BUT CAN STILL BREAK

SOME PARTS OF CORE WITH PICK.

111 - 113.5 DOLOSTONE; YELLOWISH GRAY 20% POROSITY: INTERGRANULAR, PIN POINT VUGS, MOLDIC

50-90% ALTERED; SUBHEDRAL

GRAIN SIZE: VERY FINE

RANGE: MICROCRYSTALLINE TO VERY FINE; GOOD INDURATION

CEMENT TYPE (S): DOLOMITE CEMENT

ACCESSORY MINERALS: ORGANICS-01%

FOSSILS: FOSSIL MOLDS, BENTHIC FORAMINIFERA

PP VUGS AND FORAM MOLDS AND CASTS COMPRISE $\sim 10\%$ OF SAMPLE VOLUME. FORAMS ARE NOT IDENTIFIABLE DUE TO HIGH ALTERATION AND RECRYSTALLIZATION.

113.5
116.6 DOLOSTONE; YELLOWISH GRAY TO DARK GRAYISH YELLOW
04% POROSITY: PIN POINT VUGS, VUGULAR, MOLDIC
50-90% ALTERED; SUBHEDRAL
GRAIN SIZE: MICROCRYSTALLINE
RANGE: MICROCRYSTALLINE TO VERY FINE; MODERATE INDURATION
CEMENT TYPE(S): DOLOMITE CEMENT, ANHYDRITE CEMENT
ACCESSORY MINERALS: ORGANICS-02%
OTHER FEATURES: HIGH RECRYSTALLIZATION, CALCAREOUS
SUCROSIC
FOSSILS: FOSSIL MOLDS, FOSSIL FRAGMENTS
BENTHIC FORAMINIFERA
~50 RECOVERY FOR SAMPLE INTERVAL 115 - 120 FT. EFFERVESCES
MODERATELY WITH APPLICATION OF HCL. UNABLE TO ID FOSSIL
MOLDS OR FRAGMENTS DUE TO RECRYSTALLIZATION. POSSIBLY SOME
MILIOLIDS PRESENT.

116.6- 119.4 WACKESTONE; YELLOWISH GRAY

06% POROSITY: INTERGRANULAR, PIN POINT VUGS, MOLDIC
GRAIN TYPE: SKELETAL, SKELTAL CAST
30% ALLOCHEMICAL CONSTITUENTS
GRAIN SIZE: COARSE; RANGE: VERY FINE TO VERY COARSE
POOR INDURATION
CEMENT TYPE(S): CALCILUTITE MATRIX, DOLOMITE CEMENT
OTHER FEATURES: DOLOMITIC, MEDIUM RECRYSTALLIZATION
FOSSILS: BENTHIC FORAMINIFERA
CONTAINS MILIOLIDS (15%). UNABLE TO ID ANY OTHER FOSSILS
DUE TO RECRYSTALLIZATION.

119.4- 122.5 DOLOSTONE; YELLOWISH GRAY TO DARK GRAYISH YELLOW 04% POROSITY: PIN POINT VUGS, VUGULAR, MOLDIC 50-90% ALTERED; SUBHEDRAL GRAIN SIZE: MICROCRYSTALLINE RANGE: MICROCRYSTALLINE TO VERY FINE; MODERATE INDURATION CEMENT TYPE(S): DOLOMITE CEMENT, ANHYDRITE CEMENT ACCESSORY MINERALS: ORGANICS-01% OTHER FEATURES: HIGH RECRYSTALLIZATION, SUCROSIC CALCAREOUS FOSSILS: FOSSIL MOLDS, FOSSIL FRAGMENTS INTERCRYSTALLINE POROSITY. UNABLE TO ID ANY OTHER FOSSILS DUE TO RECRYSTALLIZATION.

122.5- 125 AS ABOVE

125 - 127 DOLOSTONE; YELLOWISH GRAY TO DARK GRAYISH YELLOW
06% POROSITY: MOLDIC, VUGULAR, PIN POINT VUGS
90-100% ALTERED; SUBHEDRAL
GRAIN SIZE: VERY FINE; RANGE: MICROCRYSTALLINE TO MEDIUM
MODERATE INDURATION
CEMENT TYPE(S): DOLOMITE CEMENT
OTHER FEATURES: HIGH RECRYSTALLIZATION, SUCROSIC
FOSSILS: FOSSIL MOLDS, BENTHIC FORAMINIFERA
CONTAINS MILIOLID CASTS AND MOLDS.UNABLE TO ID ANY OTHER
FOSSILS DUE TO RECRYSTALLIZATION. INTERCRYSTALLINE
POROSITY.

127 - 129 DOLOSTONE; YELLOWISH GRAY TO DARK GRAYISH YELLOW

07% POROSITY: VUGULAR, MOLDIC, PIN POINT VUGS 90-100% ALTERED; SUBHEDRAL

GRAIN SIZE: VERY FINE

RANGE: MICROCRYSTALLINE TO VERY FINE; MODERATE INDURATION

CEMENT TYPE(S): DOLOMITE CEMENT ACCESSORY MINERALS: ORGANICS-01%

OTHER FEATURES: HIGH RECRYSTALLIZATION, SUCROSIC

FOSSILS: FOSSIL MOLDS, BENTHIC FORAMINIFERA

MILIOLIDS PRESENT. INDURATION IS GENERALLY MODERATE BUT

RANGES LOCALLY BETWEEN POOR AND MODERATE. INTERCRYSTALLINE

POROSITY.

129 - 133.5 DOLOSTONE; YELLOWISH GRAY TO DARK GRAYISH YELLOW 05% POROSITY: PIN POINT VUGS, MOLDIC, VUGULAR 90-100% ALTERED; SUBHEDRAL

GRAIN SIZE: VERY FINE

RANGE: MICROCRYSTALLINE TO VERY FINE; MODERATE INDURATION

CEMENT TYPE(S): DOLOMITE CEMENT

SEDIMENTARY STRUCTURES: STREAKED

ACCESSORY MINERALS: ORGANICS-01%

OTHER FEATURES: HIGH RECRYSTALLIZATION, SUCROSIC

FOSSILS: FOSSIL MOLDS, BENTHIC FORAMINIFERA, ECHINOID 38% RECOVERY FOR SAMPLE INTERVAL 130-135 FT. MINOR ORGANIC STREAKING. ALSO INTERCRYSTALLINE POROSITY. CONTAINS

MILIOLIDS. POSSIBLE ECHINOIDS. UNABLE TO ID OTHER FOSSIL

MOLDS OR FRAGMENTS DUE TO RECRYSTALLIZATION.

133.5- 134.8 DOLOSTONE; YELLOWISH GRAY

02% POROSITY: PIN POINT VUGS, INTERCRYSTALLINE

50-90% ALTERED; SUBHEDRAL

GRAIN SIZE: MICROCRYSTALLINE

RANGE: MICROCRYSTALLINE TO MEDIUM; GOOD INDURATION

CEMENT TYPE(S): DOLOMITE CEMENT, SPARRY CALCITE CEMENT

ACCESSORY MINERALS: CALCITE-30%

OTHER FEATURES: HIGH RECRYSTALLIZATION

FOSSILS: BENTHIC FORAMINIFERA

MILIOLIDS (> 50%). TEXTURAL EQUIVALENT OF PACKSTONE.

134.8- 136.7 DOLOSTONE; YELLOWISH GRAY TO DARK GRAYISH YELLOW 07% POROSITY: PIN POINT VUGS, VUGULAR, MOLDIC

90-100% ALTERED; SUBHEDRAL

GRAIN SIZE: VERY FINE

RANGE: MICROCRYSTALLINE TO VERY FINE; MODERATE INDURATION

CEMENT TYPE(S): DOLOMITE CEMENT

ACCESSORY MINERALS: ORGANICS-01%

OTHER FEATURES: HIGH RECRYSTALLIZATION, SUCROSIC

FOSSILS: FOSSIL MOLDS, BENTHIC FORAMINIFERA, ECHINOID INTERCRYSTALLINE POROSITY. SEVERAL FRAGMENTS OF ECHINOID

MOLDS OR CASTS, POSSIBLY NEOLAGANUM DALLI. MILIOLID MOLDS

AND CASTS PRESENT.

136.7- 139 DOLOSTONE; YELLOWISH GRAY TO DARK GRAYISH YELLOW

05% POROSITY: PIN POINT VUGS, VUGULAR, MOLDIC

90-100% ALTERED; SUBHEDRAL

GRAIN SIZE: VERY FINE

RANGE: MICROCRYSTALLINE TO VERY FINE; MODERATE INDURATION

CEMENT TYPE (S): PHOSPHATE CEMENT

ACCESSORY MINERALS: ORGANICS-01%

OTHER FEATURES: HIGH RECRYSTALLIZATION, SUCROSIC

FOSSILS: FOSSIL MOLDS, BENTHIC FORAMINIFERA, ECHINOID

INTERCRYSTALLINE POROSITY. SEVERAL FRAGMENTS OF ECHINOID MOLDS OR CASTS, POSSIBLY NEOLAGANUM DALLI. MILIOLID MOLDS AND CASTS PRESENT.

- 139 140.7 DOLOSTONE; YELLOWISH GRAY TO DARK GRAYISH YELLOW
 05% POROSITY: PIN POINT VUGS, VUGULAR, MOLDIC
 90-100% ALTERED; SUBHEDRAL
 GRAIN SIZE: VERY FINE
 RANGE: MICROCRYSTALLINE TO VERY FINE; MODERATE INDURATION
 CEMENT TYPE(S): DOLOMITE CEMENT
 OTHER FEATURES: HIGH RECRYSTALLIZATION, SUCROSIC
 FOSSILS: FOSSIL MOLDS, ECHINOID
 INTERCRYSTALLINE POROSITY. SEVERAL FRAGMENTS OF ECHINOID
 MOLDS OR CASTS, POSSIBLY NEOLAGANUM DALLI.
- 140.7- 142.6 DOLOSTONE; YELLOWISH GRAY TO DARK GRAYISH YELLOW
 10% POROSITY: VUGULAR, PIN POINT VUGS, MOLDIC
 90-100% ALTERED; SUBHEDRAL
 GRAIN SIZE: VERY FINE
 RANGE: MICROCRYSTALLINE TO VERY FINE; MODERATE INDURATION
 CEMENT TYPE(S): DOLOMITE CEMENT
 OTHER FEATURES: HIGH RECRYSTALLIZATION, SUCROSIC
 FOSSILS: FOSSIL MOLDS, ECHINOID
 618798 ZINTERCRYSTALLINE POROSITY. SEVERAL FRAGMENTS
 OF ECHINOID MOLDS OR CASTS, POSSIBLY NEOLAGANUM DALLI.
- 142.6- 145.5 DOLOSTONE; YELLOWISH GRAY TO DARK GRAYISH YELLOW
 05% POROSITY: PIN POINT VUGS, VUGULAR, MOLDIC
 90-100% ALTERED; SUBHEDRAL
 GRAIN SIZE: VERY FINE
 RANGE: MICROCRYSTALLINE TO VERY FINE; MODERATE INDURATION
 CEMENT TYPE(S): DOLOMITE CEMENT
 OTHER FEATURES: HIGH RECRYSTALLIZATION, SUCROSIC
- 145.5- 148.5 AS ABOVE
- 148.5- 150 DOLOSTONE; YELLOWISH GRAY TO DARK GRAYISH YELLOW
 05% POROSITY: PIN POINT VUGS, VUGULAR, MOLDIC
 90-100% ALTERED; SUBHEDRAL
 GRAIN SIZE: VERY FINE
 RANGE: MICROCRYSTALLINE TO VERY FINE; GOOD INDURATION
 CEMENT TYPE(S): DOLOMITE CEMENT
 OTHER FEATURES: HIGH RECRYSTALLIZATION, SUCROSIC
 FOSSILS: FOSSIL MOLDS, ECHINOID, MOLLUSKS
 INTERCRYSTALLINE POROSITY. ABUNDANT ECHINOID MOLDS OF
 NEOLAGANUM DALLI. CONTAINS GASTROPOD MOLDS.
- 150 152.5 AS ABOVE

 MODERATE INDURATION LOCALLY AND INTERCRYSTALLINE POROSITY.

 ABUNDANT ECHINOID MOLDS OF NEOLAGANUM DALLI. CONTAINS

 GASTROPOD MOLDS.
- 152.5- 157 DOLOSTONE; YELLOWISH GRAY TO DARK GRAYISH YELLOW
 06% POROSITY: PIN POINT VUGS, VUGULAR, MOLDIC
 90-100% ALTERED; SUBHEDRAL
 GRAIN SIZE: VERY FINE
 RANGE: MICROCRYSTALLINE TO VERY FINE; MODERATE INDURATION
 CEMENT TYPE(S): DOLOMITE CEMENT
 OTHER FEATURES: HIGH RECRYSTALLIZATION, SUCROSIC
 FOSSILS: FOSSIL MOLDS, ECHINOID, MOLLUSKS

INTERCRYSTALLINE POROSITY. ABUNDANT ECHINOID MOLDS OF NEOLAGANUM DALLI. CONTAINS GASTROPOD MOLDS.

157 - 160 AS ABOVE

160 - 160.8 PACKSTONE; YELLOWISH GRAY TO YELLOWISH GRAY 08% POROSITY: INTERGRANULAR, PIN POINT VUGS GRAIN TYPE: SKELTAL CAST, CALCILUTITE 60% ALLOCHEMICAL CONSTITUENTS GRAIN SIZE: FINE; RANGE: VERY FINE TO MEDIUM POOR INDURATION

CEMENT TYPE(S): CALCILUTITE MATRIX, DOLOMITE CEMENT

ACCESSORY MINERALS: DOLOMITE-30%

OTHER FEATURES: MEDIUM RECRYSTALLIZATION, DOLOMITIC

160.8- 163 MUDSTONE; YELLOWISH GRAY

15% POROSITY: INTERGRANULAR, INTERCRYSTALLINE GRAIN TYPE: SKELTAL CAST; 05% ALLOCHEMICAL CONSTITUENTS GRAIN SIZE: COARSE; RANGE: VERY FINE TO GRANULE

POOR INDURATION

CEMENT TYPE(S): CALCILUTITE MATRIX OTHER FEATURES: DOLOMITIC, CHALKY

FOSSILS: FOSSIL FRAGMENTS

VERY LOW DOLOMITIC ALTERATION. FINE SIZED DOLOMITE CRYSTALS AND SILT PRESENT.

163 - 163.9 MUDSTONE; YELLOWISH GRAY TO YELLOWISH GRAY

15% POROSITY: INTERGRANULAR

GRAIN TYPE: SKELTAL CAST; 04% ALLOCHEMICAL CONSTITUENTS

GRAIN SIZE: COARSE; RANGE: VERY FINE TO COARSE

POOR INDURATION

CEMENT TYPE(S): CALCILUTITE MATRIX, DOLOMITE CEMENT

ACCESSORY MINERALS: ORGANICS-01% OTHER FEATURES: DOLOMITIC, CHALKY

FOSSILS: FOSSIL FRAGMENTS

INDURATION IS SLIGHTLY HIGHER THAN ABOVE INTERVAL, HOWEVER STILL POOR INDURATION.

163.9- 165 MUDSTONE; YELLOWISH GRAY

15% POROSITY: INTERGRANULAR, INTERCRYSTALLINE

GRAIN TYPE: SKELTAL CAST; 05% ALLOCHEMICAL CONSTITUENTS

GRAIN SIZE: COARSE; RANGE: VERY FINE TO GRANULE

POOR INDURATION

CEMENT TYPE(S): CALCILUTITE MATRIX

OTHER FEATURES: DOLOMITIC, CHALKY

FOSSILS: FOSSIL FRAGMENTS

VERY LOW DOLOMITIC ALTERATION. FINE SIZED DOLOMITE CRYSTALS AND SILT PRESENT.

165 - 166 MUDSTONE; YELLOWISH GRAY

20% POROSITY: INTERGRANULAR, INTRAGRANULAR

GRAIN TYPE: CALCILUTITE, SKELTAL CAST

02% ALLOCHEMICAL CONSTITUENTS

GRAIN SIZE: MEDIUM; RANGE: VERY FINE TO MEDIUM

POOR INDURATION

CEMENT TYPE(S): CALCILUTITE MATRIX, CLAY MATRIX

ACCESSORY MINERALS: CLAY-30%

FOSSILS: BENTHIC FORAMINIFERA

CONTAINS MILIOLIDS. BECOMES STICKY AND MUDDY WHEN WET.

166 - 168 WACKESTONE; YELLOWISH GRAY
15% POROSITY: INTERGRANULAR
GRAIN TYPE: SKELETAL, SKELTAL CAST
15% ALLOCHEMICAL CONSTITUENTS
GRAIN SIZE: FINE; RANGE: VERY FINE TO COARSE
POOR INDURATION
CEMENT TYPE(S): CALCILUTITE MATRIX
ACCESSORY MINERALS: ORGANICS-01%
OTHER FEATURES: CHALKY
FOSSILS: BENTHIC FORAMINIFERA, ECHINOID
CONTAINS MILIOLIDS AND ECHINOID SPINES.

168 - 169.5 PACKSTONE; YELLOWISH GRAY
10% POROSITY: INTERGRANULAR, PIN POINT VUGS
GRAIN TYPE: SKELETAL, SKELTAL CAST, CRYSTALS
70% ALLOCHEMICAL CONSTITUENTS
GRAIN SIZE: VERY FINE; RANGE: VERY FINE TO COARSE
POOR INDURATION
CEMENT TYPE(S): CALCILUTITE MATRIX, DOLOMITE CEMENT
ACCESSORY MINERALS: DOLOMITE-20%, ORGANICS-01%
OTHER FEATURES: DOLOMITIC
FOSSILS: BENTHIC FORAMINIFERA, ECHINOID
CONTAINS MILIOLIDS AND ECHINOID SPINES.

169.5- 170 WACKESTONE; YELLOWISH GRAY
10% POROSITY: INTERGRANULAR
GRAIN TYPE: SKELETAL, SKELTAL CAST
20% ALLOCHEMICAL CONSTITUENTS
GRAIN SIZE: VERY FINE; RANGE: VERY FINE TO MEDIUM
POOR INDURATION
CEMENT TYPE(S): CALCILUTITE MATRIX
FOSSILS: FOSSIL FRAGMENTS

170 - 171 PACKSTONE; YELLOWISH GRAY
10% POROSITY: INTERGRANULAR, INTRAGRANULAR
GRAIN TYPE: SKELETAL, SKELTAL CAST, CRYSTALS
70% ALLOCHEMICAL CONSTITUENTS
GRAIN SIZE: VERY FINE; RANGE: VERY FINE TO COARSE
POOR INDURATION
CEMENT TYPE(S): CALCILUTITE MATRIX, DOLOMITE CEMENT
ACCESSORY MINERALS: DOLOMITE-10%
OTHER FEATURES: DOLOMITIC
FOSSILS: BENTHIC FORAMINIFERA
CONTAINS MILIOLIDS AND AT LEAST ONE DICTYOCONUS AMERICANUS.
VERY FINE DOLOMITE CRYSTALS.

171 - 175 PACKSTONE; YELLOWISH GRAY
10% POROSITY: INTERGRANULAR, INTRAGRANULAR
GRAIN TYPE: SKELETAL, SKELTAL CAST
80% ALLOCHEMICAL CONSTITUENTS
GRAIN SIZE: VERY FINE; RANGE: VERY FINE TO GRAVEL
POOR INDURATION
CEMENT TYPE(S): CALCILUTITE MATRIX, DOLOMITE CEMENT
ACCESSORY MINERALS: DOLOMITE-10%
OTHER FEATURES: CHALKY, DOLOMITIC
FOSSILS: FOSSIL MOLDS, MOLLUSKS, BENTHIC FORAMINIFERA
FOSSIL FRAGMENTS
CONTAINS MILIOLIDS AND GASTROPOD MOLDS AND CASTS. MAJORITY
OF ALLOCHEMS ARE VERY FINE TO FINE SKELETAL FRAGMENTS.

- 175 177.5 AS ABOVE
- 177.5- 181.3 AS ABOVE
- 181.3- 183.1 DOLOSTONE; YELLOWISH GRAY 05% POROSITY: PIN POINT VUGS, INTERGRANULAR INTERCRYSTALLINE; 50-90% ALTERED; SUBHEDRAL GRAIN SIZE: MICROCRYSTALLINE RANGE: MICROCRYSTALLINE TO VERY FINE; MODERATE INDURATION CEMENT TYPE(S): DOLOMITE CEMENT, CALCILUTITE MATRIX SEDIMENTARY STRUCTURES: INTERBEDDED, BEDDED OTHER FEATURES: CALCAREOUS, SUCROSIC FOSSILS: FOSSIL MOLDS, ECHINOID CONTAINS A STEEPLY DIPPING, NORMAL FAULT WITH 0.8 CM DISPLACEMENT. THIS INTERVAL IS COMPRISED OF INTERBEDDED LITHOLOGIES INCLUDING A LESS DOLOMITIC, FINE GRAINED LIGHT YELLOWISH GRAY PACKSTONE, WITH 30% VERY FINE, CLEAR DOLOMITE CRYSTALS. THERE ARE ALSO SHARP TEXTURAL CHANGES WITHIN DOLOSTONE. ECHINOID MOLD SECTIONS GIVE SECTION A FURTHER "BEDDED" LOOK.
- 183.1- 185 DOLOSTONE; YELLOWISH GRAY
 02% POROSITY: INTERCRYSTALLINE, PIN POINT VUGS, VUGULAR
 90-100% ALTERED; SUBHEDRAL
 GRAIN SIZE: MICROCRYSTALLINE
 RANGE: MICROCRYSTALLINE TO VERY FINE; MODERATE INDURATION
 CEMENT TYPE(S): DOLOMITE CEMENT
 OTHER FEATURES: SUCROSIC, HIGH RECRYSTALLIZATION
- 185 186 DOLOSTONE; YELLOWISH GRAY TO DARK GRAYISH YELLOW
 05% POROSITY: INTERCRYSTALLINE, VUGULAR, PIN POINT VUGS
 90-100% ALTERED; SUBHEDRAL
 GRAIN SIZE: VERY FINE; RANGE: MICROCRYSTALLINE TO MEDIUM
 MODERATE INDURATION
 CEMENT TYPE(S): DOLOMITE CEMENT
 OTHER FEATURES: SUCROSIC, HIGH RECRYSTALLIZATION
 FOSSILS: FOSSIL MOLDS, ECHINOID
 CONTAINS ECHINOID MOLDS POSSIBLY NEOLAGANUM DALLI. MOLDIC
 POROSITY.
- 186 187.2 DOLOSTONE; YELLOWISH GRAY TO DARK GRAYISH YELLOW
 04% POROSITY: INTERCRYSTALLINE, PIN POINT VUGS, VUGULAR
 90-100% ALTERED; SUBHEDRAL
 GRAIN SIZE: MICROCRYSTALLINE
 RANGE: MICROCRYSTALLINE TO MEDIUM; MODERATE INDURATION
 CEMENT TYPE(S): DOLOMITE CEMENT
 SEDIMENTARY STRUCTURES: BEDDED
 OTHER FEATURES: SUCROSIC, HIGH RECRYSTALLIZATION
 FOSSILS: FOSSIL MOLDS, ECHINOID
 CONTAINS ECHINOID MOLDS POSSIBLY NEOLAGANUM DALLI. MOLDIC
 POROSITY. BEDDING OCCURS AS ALTERATIONS IN TEXTURAL
 DIFFERENCES IN DOLOSTONE FROM THAT OF HIGHER VUGULAR
 POROSITY AND GENERALLY LARGER DOLOMITE CRYSTALS, THAN
 CONTRASTING BEDS.
- 187.2- 188.2 DOLOSTONE; YELLOWISH GRAY
 02% POROSITY: INTERCRYSTALLINE, PIN POINT VUGS
 50-90% ALTERED; SUBHEDRAL
 GRAIN SIZE: MICROCRYSTALLINE
 RANGE: MICROCRYSTALLINE TO MICROCRYSTALLINE

MODERATE INDURATION
CEMENT TYPE(S): DOLOMITE CEMENT
SEDIMENTARY STRUCTURES: BEDDED
BEDDING OCCURS AS FAINT COLOR CONTRASTS WITH LITTLE
NOTICEABLE COMPOSITIONAL OR TEXTURAL VARIATIONS. CONTAINS
STEEPLY DIPPING, NORMAL FAULT WITH 0.3 CM DISPLACEMENT.

- DOLOSTONE; YELLOWISH GRAY TO DARK GRAYISH YELLOW
 07% POROSITY: PIN POINT VUGS, INTERCRYSTALLINE, VUGULAR
 90-100% ALTERED; SUBHEDRAL
 GRAIN SIZE: MICROCRYSTALLINE
 RANGE: MICROCRYSTALLINE TO VERY FINE; POOR INDURATION
 CEMENT TYPE(S): DOLOMITE CEMENT
 ACCESSORY MINERALS: ORGANICS-02%
 OTHER FEATURES: HIGH RECRYSTALLIZATION
 FOSSILS: ECHINOID
 HAS COARSE TEXTURE, LIKELY THE RESULT OF RECRYSTALLIZED/
 DOLOMITE ALTERED COARSE GRANULAR ALLOCHEMS. CONTAINS
 NEOLAGANUM DALLI (SKELETAL AND MOLD FOSSILS).
- 190 192 DOLOSTONE; YELLOWISH GRAY
 06% POROSITY: INTERCRYSTALLINE, PIN POINT VUGS, VUGULAR
 90-100% ALTERED; SUBHEDRAL
 GRAIN SIZE: VERY FINE
 RANGE: MICROCRYSTALLINE TO VERY FINE; MODERATE INDURATION
 CEMENT TYPE(S): DOLOMITE CEMENT
 OTHER FEATURES: HIGH RECRYSTALLIZATION
 FOSSILS: FOSSIL MOLDS, MOLLUSKS
 MOLDIC POROSITY PRESENT. MOLDS ARE MOLLUSK MOLDS.
- 192 195.3 DOLOSTONE; YELLOWISH GRAY
 03% POROSITY: VUGULAR, PIN POINT VUGS, MOLDIC
 90-100% ALTERED; SUBHEDRAL
 GRAIN SIZE: MICROCRYSTALLINE
 RANGE: MICROCRYSTALLINE TO MICROCRYSTALLINE
 GOOD INDURATION
 CEMENT TYPE(S): DOLOMITE CEMENT
 OTHER FEATURES: HIGH RECRYSTALLIZATION
 FOSSILS: FOSSIL MOLDS, MOLLUSKS
- 195.3- 197.5 DOLOSTONE; YELLOWISH GRAY
 02% POROSITY: PIN POINT VUGS, INTERCRYSTALLINE
 90-100% ALTERED; SUBHEDRAL
 GRAIN SIZE: MICROCRYSTALLINE
 RANGE: MICROCRYSTALLINE TO MICROCRYSTALLINE
 GOOD INDURATION
 CEMENT TYPE(S): DOLOMITE CEMENT
 OTHER FEATURES: HIGH RECRYSTALLIZATION
 FOSSILS: NO FOSSILS
- 197.5- 198.4 AS ABOVE
- 198.4- 200 DOLOSTONE; YELLOWISH GRAY
 04% POROSITY: VUGULAR, MOLDIC, PIN POINT VUGS
 50-90% ALTERED; SUBHEDRAL
 GRAIN SIZE: MICROCRYSTALLINE
 RANGE: MICROCRYSTALLINE TO MICROCRYSTALLINE
 MODERATE INDURATION
 CEMENT TYPE(S): DOLOMITE CEMENT
 OTHER FEATURES: HIGH RECRYSTALLIZATION, FOSSILIFEROUS

FOSSILS: FOSSIL MOLDS, ECHINOID, BENTHIC FORAMINIFERA FOSSIL FRAGMENTS ECHINOID MOLDS OF NEOLAGANUM DALLI. MILIOLIDS PRESENT.

200 - 200.8 DOLOSTONE; YELLOWISH GRAY

10% POROSITY: VUGULAR, INTERCRYSTALLINE, MOLDIC 90-100% ALTERED; SUBHEDRAL GRAIN SIZE: MICROCRYSTALLINE RANGE: MICROCRYSTALLINE TO VERY FINE; POOR INDURATION CEMENT TYPE (S): DOLOMITE CEMENT OTHER FEATURES: HIGH RECRYSTALLIZATION FOSSILS: FOSSIL MOLDS, ECHINOID, MOLLUSKS ECHINOID MOLDS OF NEOLAGANUM DALLI.

ABUNDANT MOLDS AND SKELETAL FRAGMENTS.

200.8- 202.6 DOLOSTONE; YELLOWISH GRAY

03% POROSITY: VUGULAR, MOLDIC, INTERCRYSTALLINE 90-100% ALTERED; SUBHEDRAL GRAIN SIZE: MICROCRYSTALLINE RANGE: MICROCRYSTALLINE TO VERY FINE; MODERATE INDURATION CEMENT TYPE(S): DOLOMITE CEMENT SEDIMENTARY STRUCTURES: BIOTURBATED OTHER FEATURES: HIGH RECRYSTALLIZATION FOSSILS: FOSSIL MOLDS, ECHINOID, MOLLUSKS ABUNDANT MOLDS, UNIDENTIFIABLE DUE TO RECRYSTALLIZATION.

202.6- 204 DOLOSTONE; YELLOWISH GRAY

04% POROSITY: PIN POINT VUGS, VUGULAR, INTERCRYSTALLINE 90-100% ALTERED; SUBHEDRAL GRAIN SIZE: MICROCRYSTALLINE RANGE: MICROCRYSTALLINE TO VERY FINE; MODERATE INDURATION CEMENT TYPE(S): DOLOMITE CEMENT SEDIMENTARY STRUCTURES: BIOTURBATED ACCESSORY MINERALS: ORGANICS-01% OTHER FEATURES: HIGH RECRYSTALLIZATION

204 - 205.7 DOLOSTONE; YELLOWISH GRAY

08% POROSITY: INTERCRYSTALLINE, VUGULAR, PIN POINT VUGS 50-90% ALTERED; SUBHEDRAL GRAIN SIZE: MICROCRYSTALLINE RANGE: MICROCRYSTALLINE TO VERY FINE; MODERATE INDURATION CEMENT TYPE(S): DOLOMITE CEMENT OTHER FEATURES: HIGH RECRYSTALLIZATION, CALCAREOUS

205.7- 207.3 DOLOSTONE; YELLOWISH GRAY 04% POROSITY: INTERCRYSTALLINE, VUGULAR, PIN POINT VUGS 50-90% ALTERED; SUBHEDRAL GRAIN SIZE: MICROCRYSTALLINE RANGE: MICROCRYSTALLINE TO VERY FINE; MODERATE INDURATION CEMENT TYPE(S): DOLOMITE CEMENT OTHER FEATURES: HIGH RECRYSTALLIZATION, CALCAREOUS FOSSILS: FOSSIL FRAGMENTS, MOLLUSKS

PELECYPOD AND GASTROPOD MOLDS/CASTS.

207.3- 208.4 DOLOSTONE; YELLOWISH GRAY

12% POROSITY: MOLDIC, INTERCRYSTALLINE, VUGULAR 90-100% ALTERED; SUBHEDRAL GRAIN SIZE: MICROCRYSTALLINE RANGE: MICROCRYSTALLINE TO MICROCRYSTALLINE MODERATE INDURATION

CEMENT TYPE(S): DOLOMITE CEMENT ACCESSORY MINERALS: ORGANICS-01%

OTHER FEATURES: FOSSILIFEROUS, HIGH RECRYSTALLIZATION

FOSSILS: FOSSIL MOLDS, MOLLUSKS

208.4- 210 DOLOSTONE; YELLOWISH GRAY

10% POROSITY: INTERCRYSTALLINE, PIN POINT VUGS

50-90% ALTERED; SUBHEDRAL GRAIN SIZE: MICROCRYSTALLINE

RANGE: MICROCRYSTALLINE TO MICROCRYSTALLINE

MODERATE INDURATION

CEMENT TYPE(S): DOLOMITE CEMENT SEDIMENTARY STRUCTURES: BIOTURBATED OTHER FEATURES: HIGH RECRYSTALLIZATION

210 - 215 DOLOSTONE; YELLOWISH GRAY

20% POROSITY: VUGULAR, MOLDIC, PIN POINT VUGS

90-100% ALTERED; SUBHEDRAL GRAIN SIZE: MICROCRYSTALLINE

RANGE: MICROCRYSTALLINE TO VERY FINE; GOOD INDURATION

CEMENT TYPE(S): DOLOMITE CEMENT

OTHER FEATURES: FOSSILIFEROUS, HIGH RECRYSTALLIZATION

FOSSILS: FOSSIL MOLDS, MOLLUSKS

POOR SAMPLE RECOVERY (25%) FOR INTERVAL 210-215 FT.

POROSITY COULD BE HIGHER THAN ESTIMATED BASED ON ASSUMPTION THAT HIGH VUG/FRACTURE CONTENT WAS RESPONSIBLE FOR POOR

RECOVERY.

215 - 217.5 DOLOSTONE; YELLOWISH GRAY

15% POROSITY: VUGULAR, PIN POINT VUGS, MOLDIC

90-100% ALTERED; SUBHEDRAL

GRAIN SIZE: MICROCRYSTALLINE

RANGE: MICROCRYSTALLINE TO FINE; GOOD INDURATION

CEMENT TYPE(S): DOLOMITE CEMENT ACCESSORY MINERALS: PYRITE-01%

OTHER FEATURES: HIGH RECRYSTALLIZATION

FOSSILS: FOSSIL MOLDS, MOLLUSKS

217.5- 220 AS ABOVE

220 - 222.5 DOLOSTONE; YELLOWISH GRAY

05% POROSITY: VUGULAR, PIN POINT VUGS; 90-100% ALTERED

SUBHEDRAL

GRAIN SIZE: MICROCRYSTALLINE

RANGE: MICROCRYSTALLINE TO FINE; GOOD INDURATION

CEMENT TYPE(S): DOLOMITE CEMENT

OTHER FEATURES: HIGH RECRYSTALLIZATION

222.5- 225 AS ABOVE

225 - 228 DOLOSTONE; YELLOWISH GRAY

08% POROSITY: INTERCRYSTALLINE, PIN POINT VUGS, VUGULAR

90-100% ALTERED; SUBHEDRAL GRAIN SIZE: MICROCRYSTALLINE

RANGE: MICROCRYSTALLINE TO FINE; GOOD INDURATION

CEMENT TYPE(S): DOLOMITE CEMENT ACCESSORY MINERALS: ORGANICS-02%

OTHER FEATURES: HIGH RECRYSTALLIZATION

FOSSILS: FOSSIL MOLDS, ECHINOID

NEOLAGANUM DALLI MOLDS. POSSIBLE BIOTURBATION (HIGH

RECRYSTALLIZATION).

- 228 230.5 DOLOSTONE; YELLOWISH GRAY
 05% POROSITY: MOLDIC, PIN POINT VUGS, VUGULAR
 50-90% ALTERED; SUBHEDRAL
 GRAIN SIZE: MICROCRYSTALLINE
 RANGE: MICROCRYSTALLINE TO VERY FINE; GOOD INDURATION
 CEMENT TYPE(S): DOLOMITE CEMENT
 OTHER FEATURES: HIGH RECRYSTALLIZATION, FOSSILIFEROUS
 FOSSILS: FOSSIL MOLDS, MOLLUSKS, BENTHIC FORAMINIFERA
 ABUNDANT MOLLUSK MOLDS. CONTAINS MILIOLIDS.
- 230.5- 232.5 DOLOSTONE; YELLOWISH GRAY

 05% POROSITY: INTERCRYSTALLINE, PIN POINT VUGS, VUGULAR
 50-90% ALTERED; SUBHEDRAL

 GRAIN SIZE: MICROCRYSTALLINE

 RANGE: MICROCRYSTALLINE TO VERY FINE; MODERATE INDURATION

 CEMENT TYPE(S): DOLOMITE CEMENT

 SEDIMENTARY STRUCTURES: BEDDED

 ACCESSORY MINERALS: ORGANICS-01%

 OTHER FEATURES: HIGH RECRYSTALLIZATION
- 232.5- 235 DOLOSTONE; YELLOWISH GRAY TO DARK GRAYISH YELLOW 04% POROSITY: INTERCRYSTALLINE, PIN POINT VUGS 50-90% ALTERED; SUBHEDRAL GRAIN SIZE: MICROCRYSTALLINE RANGE: MICROCRYSTALLINE TO VERY FINE; MODERATE INDURATION CEMENT TYPE(S): DOLOMITE CEMENT SEDIMENTARY STRUCTURES: LAMINATED, CROSS-BEDDED ACCESSORY MINERALS: ORGANICS-02%, SILT-10% CONTAINS CROSS LAMINATIONS.
- 235 236.3 DOLOSTONE; YELLOWISH GRAY TO DARK GRAYISH YELLOW
 05% POROSITY: INTERCRYSTALLINE, PIN POINT VUGS
 50-90% ALTERED; SUBHEDRAL
 GRAIN SIZE: MICROCRYSTALLINE
 RANGE: MICROCRYSTALLINE TO VERY FINE; MODERATE INDURATION
 CEMENT TYPE(S): DOLOMITE CEMENT
 SEDIMENTARY STRUCTURES: BEDDED
 ACCESSORY MINERALS: ORGANICS-02%, SILT-10%
- 236.3- 240 DOLOSTONE; YELLOWISH GRAY
 10% POROSITY: INTERCRYSTALLINE, VUGULAR, PIN POINT VUGS
 50-90% ALTERED; SUBHEDRAL
 GRAIN SIZE: MICROCRYSTALLINE
 RANGE: MICROCRYSTALLINE TO VERY FINE; MODERATE INDURATION
 CEMENT TYPE(S): DOLOMITE CEMENT
- 240 240.3 GRAVEL; YELLOWISH GRAY
 30% POROSITY: INTERGRANULAR, INTRAGRANULAR, PIN POINT VUGS
 DOLOSTONE GRAVEL
- 240.3- 245 DOLOSTONE; YELLOWISH GRAY
 15% POROSITY: INTERCRYSTALLINE, INTERGRANULAR
 PIN POINT VUGS; 50-90% ALTERED; SUBHEDRAL
 GRAIN SIZE: MICROCRYSTALLINE
 RANGE: MICROCRYSTALLINE TO VERY FINE; MODERATE INDURATION
 CEMENT TYPE(S): DOLOMITE CEMENT
 ACCESSORY MINERALS: SILT-05%
 FOSSILS: FOSSIL MOLDS, MOLLUSKS

245 - 242 DOLOSTONE; YELLOWISH GRAY

10% POROSITY: INTERGRANULAR, PIN POINT VUGS

50-90% ALTERED; ANHEDRAL

GRAIN SIZE: MICROCRYSTALLINE

RANGE: MICROCRYSTALLINE TO MICROCRYSTALLINE

MODERATE INDURATION

CEMENT TYPE(S): DOLOMITE CEMENT

SEDIMENTARY STRUCTURES: BEDDED

OTHER FEATURES: CALCAREOUS

FOSSILS: NO FOSSILS

EFFERVESCES WEAKLY WITH APPLICATION OF HCL. TURNS PURPLE AT

MODERATE RATE WITH ALIZARIN RED.

242 - 244.2 DOLOSTONE; YELLOWISH GRAY TO YELLOWISH GRAY

08% POROSITY: INTERGRANULAR, PIN POINT VUGS

50-90% ALTERED; ANHEDRAL

GRAIN SIZE: MICROCRYSTALLINE

RANGE: MICROCRYSTALLINE TO MICROCRYSTALLINE

MODERATE INDURATION

CEMENT TYPE(S): DOLOMITE CEMENT

SEDIMENTARY STRUCTURES: BEDDED

OTHER FEATURES: CALCAREOUS

FOSSILS: NO FOSSILS

SLIGHTLY HIGHER INDURATION THAN ABOVE INTERVAL.

ZEFFERVESCES WEAKLY WITH APPLICATION OF HCL. TURNS PURPLE

AT MODERATE RATE WITH ALIZARIN RED.

244.2- 252 PACKSTONE; YELLOWISH GRAY

20% POROSITY: INTERGRANULAR, PIN POINT VUGS, VUGULAR

GRAIN TYPE: SKELETAL, SKELTAL CAST

70% ALLOCHEMICAL CONSTITUENTS

GRAIN SIZE: FINE; RANGE: VERY FINE TO MEDIUM

POOR INDURATION

CEMENT TYPE(S): CALCILUTITE MATRIX, DOLOMITE CEMENT

OTHER FEATURES: DOLOMITIC, MEDIUM RECRYSTALLIZATION

FOSSILIFEROUS

FOSSILS: FOSSIL MOLDS, MOLLUSKS

MOST FOSSIL FRAGMENTS AND MOLDS DIFFICULT TO ID DUE TO HIGH

RECRYSTALLIZATIION AND DISSOLUTION.

252 - 255 AS ABOVE

255 - 259.2 PACKSTONE; YELLOWISH GRAY

15% POROSITY: INTERGRANULAR, MOLDIC, PIN POINT VUGS

GRAIN TYPE: SKELETAL, SKELTAL CAST

70% ALLOCHEMICAL CONSTITUENTS

GRAIN SIZE: FINE; RANGE: VERY FINE TO GRANULE

POOR INDURATION

CEMENT TYPE(S): CALCILUTITE MATRIX, DOLOMITE CEMENT

SEDIMENTARY STRUCTURES: LAMINATED

OTHER FEATURES: DOLOMITIC, MEDIUM RECRYSTALLIZATION

FOSSILS: FOSSIL MOLDS, BENTHIC FORAMINIFERA

CONTAINS FABULARIS VAUGHANI.

259.2- 260.4 DOLOSTONE; YELLOWISH GRAY

05% POROSITY: PIN POINT VUGS; 50-90% ALTERED; ANHEDRAL

GRAIN SIZE: MICROCRYSTALLINE

RANGE: MICROCRYSTALLINE TO MICROCRYSTALLINE

GOOD INDURATION

CEMENT TYPE(S): DOLOMITE CEMENT CORE IS PRESENT AS FRAGMENTS AND GRAVEL. 40% RECOVERY (259-260 FT).

260.4- 265 DOLOSTONE; YELLOWISH GRAY 20% POROSITY: INTERGRANULAR, PIN POINT VUGS, MOLDIC 50-90% ALTERED; ANHEDRAL GRAIN SIZE: MICROCRYSTALLINE RANGE: MICROCRYSTALLINE TO MICROCRYSTALLINE MODERATE INDURATION CEMENT TYPE(S): DOLOMITE CEMENT OTHER FEATURES: MEDIUM RECRYSTALLIZATION, FOSSILIFEROUS

FOSSILS: FOSSIL MOLDS, MOLLUSKS 17% RECOVERY (260-265 FT). INTERVAL IS MOSTLY GRAVEL.

UNIDENTIFIED FORAMS PRESENT. CONTAINS FABULARIS VAUGHANI.

265 - 269.1 DOLOSTONE; YELLOWISH GRAY 15% POROSITY: INTERGRANULAR, MOLDIC, PIN POINT VUGS 50-90% ALTERED; ANHEDRAL GRAIN SIZE: MICROCRYSTALLINE RANGE: MICROCRYSTALLINE TO MICROCRYSTALLINE MODERATE INDURATION CEMENT TYPE (S): DOLOMITE CEMENT OTHER FEATURES: MEDIUM RECRYSTALLIZATION, FOSSILIFEROUS FOSSILS: FOSSIL MOLDS, MOLLUSKS, BENTHIC FORAMINIFERA

269.1- 270 DOLOSTONE; YELLOWISH GRAY 20% POROSITY: MOLDIC, INTERGRANULAR, PIN POINT VUGS 50-90% ALTERED; ANHEDRAL GRAIN SIZE: MICROCRYSTALLINE RANGE: MICROCRYSTALLINE TO VERY FINE; MODERATE INDURATION CEMENT TYPE(S): DOLOMITE CEMENT OTHER FEATURES: MEDIUM RECRYSTALLIZATION, FOSSILIFEROUS FOSSILS: FOSSIL MOLDS, MOLLUSKS, BENTHIC FORAMINIFERA CONTAINS FABULARIS VAUGHANI. SIMILAR LITHOLOGY AS PREVIOUS INTERVAL, EXCEPT HIGH MOLD VOLUME (MOSTLY PELECYPODS).

270 - 275 AS ABOVE RECOVERY 10% (270-275 FT).

275 - 278 DOLOSTONE; YELLOWISH GRAY 10% POROSITY: INTERGRANULAR, MOLDIC, VUGULAR 50-90% ALTERED; ANHEDRAL GRAIN SIZE: MICROCRYSTALLINE RANGE: MICROCRYSTALLINE TO MICROCRYSTALLINE MODERATE INDURATION CEMENT TYPE(S): DOLOMITE CEMENT, CLAY MATRIX SEDIMENTARY STRUCTURES: BEDDED OTHER FEATURES: CALCAREOUS, MEDIUM RECRYSTALLIZATION FOSSILS: FOSSIL FRAGMENTS, MOLLUSKS

278 - 279.1 DOLOSTONE; YELLOWISH GRAY 04% POROSITY: INTERGRANULAR, PIN POINT VUGS, MOLDIC 50-90% ALTERED; ANHEDRAL GRAIN SIZE: MICROCRYSTALLINE RANGE: MICROCRYSTALLINE TO MICROCRYSTALLINE MODERATE INDURATION CEMENT TYPE (S): DOLOMITE CEMENT FOSSILS: FOSSIL FRAGMENTS, MOLLUSKS

279.1- 285 DOLOSTONE; YELLOWISH GRAY 15% POROSITY: INTERGRANULAR, INTERCRYSTALLINE 50-90% ALTERED; SUBHEDRAL GRAIN SIZE: MICROCRYSTALLINE RANGE: MICROCRYSTALLINE TO VERY FINE; POOR INDURATION CEMENT TYPE(S): DOLOMITE CEMENT, CLAY MATRIX OTHER FEATURES: CALCAREOUS, MEDIUM RECRYSTALLIZATION FOSSILS: FOSSIL MOLDS, MOLLUSKS 33% RECOVERY FOR DRILL INTERVAL 280-285 FT. CONTAINS GRAVEL SIZED CLASTS OF MODERATELY INDURATED DOLOSTONE. CONTAINS PELECYPOD MOLDS. OTHER MOLDS PRESENT ARE DIFFICULT TO ID

285 - 290 AS ABOVE

23% RECOVERY FOR DRILL INTERVAL 285-290 FT.

290 - 295 DOLOSTONE; YELLOWISH GRAY TO YELLOWISH GRAY 05% POROSITY: PIN POINT VUGS, VUGULAR, MOLDIC 50-90% ALTERED; ANHEDRAL GRAIN SIZE: MICROCRYSTALLINE RANGE: MICROCRYSTALLINE TO MICROCRYSTALLINE MODERATE INDURATION CEMENT TYPE (S): DOLOMITE CEMENT FOSSILS: FOSSIL MOLDS, MOLLUSKS 30% RECOVERY FOR DRILL INTERVAL 290-295 FT. HIGH

DUE TO HIGH RECRYSTALLIZATION.

295 - 300 DOLOSTONE; YELLOWISH GRAY

RECRYSTALLIZATION.

10% POROSITY: INTERGRANULAR, MOLDIC, INTERCRYSTALLINE 50-90% ALTERED; SUBHEDRAL GRAIN SIZE: MICROCRYSTALLINE RANGE: MICROCRYSTALLINE TO VERY FINE; POOR INDURATION CEMENT TYPE(S): DOLOMITE CEMENT SEDIMENTARY STRUCTURES: STREAKED ACCESSORY MINERALS: ORGANICS-01% OTHER FEATURES: CALCAREOUS, MEDIUM RECRYSTALLIZATION FOSSILS: FOSSIL MOLDS TEXTURAL EQUIVALENT OF PACKSTONE. 30% RECOVERY FOR INTERVAL

295-300 FT. CONTAINS BROWN TO BLACK ORGANIC STREAKING.

300 - 305 DOLOSTONE; YELLOWISH GRAY

05% POROSITY: INTERGRANULAR, PIN POINT VUGS, MOLDIC 50-90% ALTERED; ANHEDRAL GRAIN SIZE: MICROCRYSTALLINE RANGE: MICROCRYSTALLINE TO MICROCRYSTALLINE MODERATE INDURATION CEMENT TYPE(S): DOLOMITE CEMENT SEDIMENTARY STRUCTURES: LAMINATED

OTHER FEATURES: MEDIUM RECRYSTALLIZATION

FOSSILS: FOSSIL MOLDS

25% RECOVERY FOR DRILL INTERVAL 300-305 FT.

305 - 307 DOLOSTONE; YELLOWISH GRAY

10% POROSITY: INTERGRANULAR, PIN POINT VUGS, VUGULAR 50-90% ALTERED; ANHEDRAL GRAIN SIZE: MICROCRYSTALLINE RANGE: MICROCRYSTALLINE TO MICROCRYSTALLINE POOR INDURATION

CEMENT TYPE(S): DOLOMITE CEMENT, CALCILUTITE MATRIX OTHER FEATURES: CALCAREOUS, MEDIUM RECRYSTALLIZATION FOSSILS: ALGAE

POSSIBLE ALGAL LAMINATIONS.

307 - 310 WACKESTONE; YELLOWISH GRAY

08% POROSITY: INTERGRANULAR, MOLDIC, PIN POINT VUGS

GRAIN TYPE: SKELETAL, SKELTAL CAST

40% ALLOCHEMICAL CONSTITUENTS

GRAIN SIZE: MEDIUM; RANGE: VERY FINE TO COARSE

MODERATE INDURATION

CEMENT TYPE(S): CALCILUTITE MATRIX, DOLOMITE CEMENT

OTHER FEATURES: DOLOMITIC, CHALKY

FOSSILS: FOSSIL MOLDS

310 - 311.3 DOLOSTONE; YELLOWISH GRAY

04% POROSITY: PIN POINT VUGS; 90-100% ALTERED; ANHEDRAL

GRAIN SIZE: MICROCRYSTALLINE

RANGE: MICROCRYSTALLINE TO MICROCRYSTALLINE

GOOD INDURATION

CEMENT TYPE(S): DOLOMITE CEMENT

38% RECOVERY FOR DRILL INTERVAL 310-315 FT. INTERVAL

COMPRISED OF DOLOSTONE GRAVEL.

311.3- 315.4 DOLOSTONE; YELLOWISH GRAY

10% POROSITY: MOLDIC, PIN POINT VUGS, INTERGRANULAR

50-90% ALTERED; ANHEDRAL

GRAIN SIZE: MICROCRYSTALLINE

RANGE: MICROCRYSTALLINE TO MICROCRYSTALLINE

MODERATE INDURATION

CEMENT TYPE(S): DOLOMITE CEMENT

OTHER FEATURES: FOSSILIFEROUS, MEDIUM RECRYSTALLIZATION

FOSSILS: FOSSIL MOLDS, BENTHIC FORAMINIFERA CONTAINS MILIOLIDS AND FABULARIA VAUGHANI.

315.4- 316.2 AS ABOVE

316.2- 320.1 DOLOSTONE; YELLOWISH GRAY

05% POROSITY: PIN POINT VUGS, INTERGRANULAR

50-90% ALTERED; ANHEDRAL

GRAIN SIZE: MICROCRYSTALLINE

RANGE: MICROCRYSTALLINE TO MICROCRYSTALLINE

MODERATE INDURATION

CEMENT TYPE(S): DOLOMITE CEMENT

OTHER FEATURES: MEDIUM RECRYSTALLIZATION

FOSSILS: FOSSIL MOLDS HIGH RECRYSTALLIZATION.

320.1- 320.4 DOLOSTONE; YELLOWISH GRAY

10% POROSITY: MOLDIC, PIN POINT VUGS, INTERGRANULAR

50-90% ALTERED; ANHEDRAL

GRAIN SIZE: MICROCRYSTALLINE

RANGE: MICROCRYSTALLINE TO MICROCRYSTALLINE

MODERATE INDURATION

CEMENT TYPE(S): DOLOMITE CEMENT

OTHER FEATURES: MEDIUM RECRYSTALLIZATION, FOSSILIFEROUS

FOSSILS: FOSSIL MOLDS

320.4- 322.6 WACKESTONE; YELLOWISH GRAY

06% POROSITY: INTERGRANULAR, VUGULAR

GRAIN TYPE: SKELETAL, SKELTAL CAST

40% ALLOCHEMICAL CONSTITUENTS

GRAIN SIZE: MEDIUM; RANGE: VERY FINE TO COARSE POOR INDURATION
CEMENT TYPE(S): CALCILUTITE MATRIX, DOLOMITE CEMENT SEDIMENTARY STRUCTURES: LAMINATED
OTHER FEATURES: DOLOMITIC
FOSSILS: FOSSIL FRAGMENTS, ALGAE
POSSIBLE ALGAL LAMINATIONS.

322.6- 325 MUDSTONE; YELLOWISH GRAY
20% POROSITY: INTERGRANULAR
GRAIN TYPE: SKELETAL, SKELTAL CAST
02% ALLOCHEMICAL CONSTITUENTS
GRAIN SIZE: FINE; RANGE: VERY FINE TO FINE
POOR INDURATION
CEMENT TYPE(S): CALCILUTITE MATRIX
OTHER FEATURES: CHALKY, DOLOMITIC
FOSSILS: FOSSIL FRAGMENTS

325 - 327 DOLOSTONE; YELLOWISH GRAY
06% POROSITY: VUGULAR, MOLDIC, PIN POINT VUGS
50-90% ALTERED; SUBHEDRAL
GRAIN SIZE: VERY FINE
RANGE: MICROCRYSTALLINE TO VERY FINE; GOOD INDURATION
CEMENT TYPE(S): DOLOMITE CEMENT
FOSSILS: FOSSIL MOLDS, MOLLUSKS, BENTHIC FORAMINIFERA
45% RECOVERY FOR DRILL INTERVAL 325-330 FT. MOLLUSK MOLDS
PRESENT. POSSIBLY CONTAINS FABULARIS VAUGHANI.

327 - 330 MUDSTONE; YELLOWISH GRAY
15% POROSITY: INTERGRANULAR
GRAIN TYPE: SKELETAL, SKELTAL CAST
02% ALLOCHEMICAL CONSTITUENTS
GRAIN SIZE: FINE; RANGE: VERY FINE TO MEDIUM
POOR INDURATION
CEMENT TYPE(S): CALCILUTITE MATRIX, DOLOMITE CEMENT
OTHER FEATURES: DOLOMITIC, CHALKY
FOSSILS: FOSSIL FRAGMENTS

330 - 332 MUDSTONE; YELLOWISH GRAY
20% POROSITY: INTERGRANULAR
GRAIN TYPE: SKELETAL, SKELTAL CAST
02% ALLOCHEMICAL CONSTITUENTS
GRAIN SIZE: FINE; RANGE: VERY FINE TO FINE
POOR INDURATION
CEMENT TYPE(S): CALCILUTITE MATRIX
OTHER FEATURES: DOLOMITIC, CHALKY
FOSSILS: FOSSIL FRAGMENTS
55% RECOVERY (330-335 FT).

332 - 335 DOLOSTONE; YELLOWISH GRAY TO VERY LIGHT GRAY
25% POROSITY: INTERGRANULAR, VUGULAR, PIN POINT VUGS
50-90% ALTERED; ANHEDRAL
GRAIN SIZE: MICROCRYSTALLINE
RANGE: MICROCRYSTALLINE TO MICROCRYSTALLINE
POOR INDURATION
CEMENT TYPE(S): DOLOMITE CEMENT, CALCILUTITE MATRIX
OTHER FEATURES: FOSSILIFEROUS, CALCAREOUS
FOSSILS: FOSSIL MOLDS, MOLLUSKS

336.5- 340.6 MUDSTONE; YELLOWISH GRAY

20% POROSITY: INTERGRANULAR

GRAIN TYPE: SKELTAL CAST; 04% ALLOCHEMICAL CONSTITUENTS

GRAIN SIZE: COARSE; RANGE: VERY FINE TO COARSE

POOR INDURATION

CEMENT TYPE(S): CALCILUTITE MATRIX

OTHER FEATURES: DOLOMITIC

FOSSILS: FOSSIL FRAGMENTS, MOLLUSKS

340.6- 342.6 DOLOSTONE; YELLOWISH GRAY

15% POROSITY: INTERGRANULAR, PIN POINT VUGS, MOLDIC

50-90% ALTERED; ANHEDRAL

GRAIN SIZE: MICROCRYSTALLINE

RANGE: MICROCRYSTALLINE TO MICROCRYSTALLINE

MODERATE INDURATION

CEMENT TYPE(S): DOLOMITE CEMENT, CALCILUTITE MATRIX

OTHER FEATURES: CALCAREOUS

FOSSILS: FOSSIL MOLDS, BENTHIC FORAMINIFERA

CONTAINS FABULARIS VAUGHANI MOLDS.

342.6- 345 MUDSTONE; YELLOWISH GRAY

20% POROSITY: INTERGRANULAR

GRAIN TYPE: SKELTAL CAST; 02% ALLOCHEMICAL CONSTITUENTS

GRAIN SIZE: MEDIUM; RANGE: VERY FINE TO COARSE

POOR INDURATION

CEMENT TYPE(S): CALCILUTITE MATRIX, DOLOMITE CEMENT

OTHER FEATURES: DOLOMITIC

FOSSILS: FOSSIL MOLDS, BENTHIC FORAMINIFERA

CONTAINS FABULARIS VAUGHANI MOLDS.

345 - 342.5 MUDSTONE; YELLOWISH GRAY TO YELLOWISH GRAY

20% POROSITY: INTERGRANULAR

GRAIN TYPE: SKELTAL CAST; 09% ALLOCHEMICAL CONSTITUENTS

GRAIN SIZE: MEDIUM; RANGE: VERY FINE TO MEDIUM

POOR INDURATION

CEMENT TYPE(S): CALCILUTITE MATRIX

FOSSILS: FOSSIL MOLDS

342.5- 350 DOLOSTONE; YELLOWISH GRAY TO VERY LIGHT GRAY

05% POROSITY: INTERGRANULAR, VUGULAR; 50-90% ALTERED

ANHEDRAL

GRAIN SIZE: MICROCRYSTALLINE

RANGE: MICROCRYSTALLINE TO MICROCRYSTALLINE

MODERATE INDURATION

CEMENT TYPE(S): DOLOMITE CEMENT

350 - 352.3 DOLOSTONE; LIGHT GRAY

03% POROSITY: VUGULAR, PIN POINT VUGS, INTERGRANULAR

50-90% ALTERED; SUBHEDRAL

GRAIN SIZE: MICROCRYSTALLINE

RANGE: MICROCRYSTALLINE TO MICROCRYSTALLINE

MODERATE INDURATION

CEMENT TYPE(S): DOLOMITE CEMENT

FOSSILS: FOSSIL MOLDS, MOLLUSKS

352.3- 355.1 DOLOSTONE; YELLOWISH GRAY

15% POROSITY: INTERGRANULAR, PIN POINT VUGS, NOT OBSERVED

50-90% ALTERED; ANHEDRAL

GRAIN SIZE: MICROCRYSTALLINE

RANGE: MICROCRYSTALLINE TO MICROCRYSTALLINE
MODERATE INDURATION
CEMENT TYPE(S): DOLOMITE CEMENT, CALCILUTITE MATRIX
OTHER FEATURES: CALCAREOUS
FOSSILS: FOSSIL MOLDS, MOLLUSKS, WORM TRACES
INDURATION RANGES FROM POOR TO MODERATE. GASTROPOD &

355.1- 357.1 DOLOSTONE; VERY LIGHT GRAY TO YELLOWISH GRAY
30% POROSITY: VUGULAR, INTERCRYSTALLINE, INTERGRANULAR
50-90% ALTERED; ANHEDRAL
GRAIN SIZE: MICROCRYSTALLINE
RANGE: MICROCRYSTALLINE TO MICROCRYSTALLINE
POOR INDURATION
CEMENT TYPE(S): DOLOMITE CEMENT, CALCILUTITE MATRIX
OTHER FEATURES: CALCAREOUS
FOSSILS: FOSSIL MOLDS, MOLLUSKS, WORM TRACES

PELECYPOD MOLDS PRESENT.

- 357.1- 357.3 MUDSTONE; YELLOWISH GRAY
 20% POROSITY: INTERGRANULAR, PIN POINT VUGS
 GRAIN TYPE: SKELTAL CAST; 03% ALLOCHEMICAL CONSTITUENTS
 GRAIN SIZE: FINE; RANGE: VERY FINE TO MEDIUM
 POOR INDURATION
 CEMENT TYPE(S): CALCILUTITE MATRIX
 OTHER FEATURES: CALCAREOUS
- 357.3- 360 PACKSTONE; YELLOWISH GRAY
 20% POROSITY: PIN POINT VUGS, VUGULAR, INTERGRANULAR
 GRAIN TYPE: SKELTAL CAST; 85% ALLOCHEMICAL CONSTITUENTS
 GRAIN SIZE: MEDIUM; RANGE: VERY FINE TO COARSE
 MODERATE INDURATION
 CEMENT TYPE(S): DOLOMITE CEMENT, CALCILUTITE MATRIX
 OTHER FEATURES: FOSSILIFEROUS, DOLOMITIC
 FOSSILS: FOSSIL MOLDS, FOSSIL FRAGMENTS, MOLLUSKS
 INDURATION VARIES FROM POOR TO MODERATE.
- 360 361.5 AS ABOVE
- 361.5- 364.2 MUDSTONE; YELLOWISH GRAY TO YELLOWISH GRAY
 20% POROSITY: INTERGRANULAR, PIN POINT VUGS
 GRAIN TYPE: SKELTAL CAST; 02% ALLOCHEMICAL CONSTITUENTS
 GRAIN SIZE: MEDIUM; RANGE: VERY FINE TO MEDIUM
 MODERATE INDURATION
 CEMENT TYPE(S): CALCILUTITE MATRIX, DOLOMITE CEMENT
 OTHER FEATURES: DOLOMITIC
- 364.2- 367.4 DOLOSTONE; YELLOWISH GRAY TO VERY LIGHT GRAY
 15% POROSITY: INTERGRANULAR, VUGULAR, PIN POINT VUGS
 50-90% ALTERED; ANHEDRAL
 GRAIN SIZE: MICROCRYSTALLINE
 RANGE: MICROCRYSTALLINE TO MICROCRYSTALLINE
 MODERATE INDURATION
 CEMENT TYPE(S): DOLOMITE CEMENT, CALCILUTITE MATRIX
 OTHER FEATURES: CALCAREOUS
 FOSSILS: FOSSIL MOLDS, MOLLUSKS
 CONTAINS INTERBEDDED LIGHT YELLOWISH GRAY AND LIGHT GRAY
 BEDS. TEXTURAL EQUIVALENT OF PACKSTONE.
- 367.4- 369.1 MUDSTONE; YELLOWISH GRAY 15% POROSITY: INTERGRANULAR

GRAIN TYPE: SKELTAL CAST; 03% ALLOCHEMICAL CONSTITUENTS GRAIN SIZE: MEDIUM; RANGE: VERY FINE TO MEDIUM MODERATE INDURATION CEMENT TYPE(S): CALCILUTITE MATRIX OTHER FEATURES: DOLOMITIC 369.1- 375 PACKSTONE; YELLOWISH GRAY GRAIN TYPE: SKELTAL CAST; 70% ALLOCHEMICAL CONSTITUENTS GRAIN SIZE: MEDIUM; RANGE: VERY FINE TO COARSE POOR INDURATION CEMENT TYPE(S): CALCILUTITE MATRIX OTHER FEATURES: DOLOMITIC FOSSILS: FOSSIL MOLDS, FOSSIL FRAGMENTS 20% RECOVERY FOR DRILL INTERVAL 370-375 FT. 375 - 380 AS ABOVE 380 - 382.5 AS ABOVE 50% RECOVERY FOR DRILL INTERVAL 380-381 FT. 382.5- 385 AS ABOVE 50% RECOVERY FOR DRILL INTERVAL 381-385 FT. 385 - 390 AS ABOVE 80% RECOVERY FOR DRILL INTERVAL 385-390 FT. 390 - 394 DOLOSTONE; VERY LIGHT GRAY 10% POROSITY: PIN POINT VUGS, VUGULAR, INTERGRANULAR 50-90% ALTERED; ANHEDRAL GRAIN SIZE: MICROCRYSTALLINE RANGE: MICROCRYSTALLINE TO MICROCRYSTALLINE MODERATE INDURATION CEMENT TYPE(S): DOLOMITE CEMENT OTHER FEATURES: CALCAREOUS WEAKLY REACTS TO HCL 394 - 400 MUDSTONE; YELLOWISH GRAY 15% POROSITY: INTERGRANULAR GRAIN TYPE: SKELTAL CAST; 02% ALLOCHEMICAL CONSTITUENTS GRAIN SIZE: MEDIUM; RANGE: FINE TO MEDIUM; POOR INDURATION CEMENT TYPE(S): CALCILUTITE MATRIX OTHER FEATURES: CHALKY 38% RECOVERY FOR DRILL INTERVAL 395-400 FT. 400 - 405 NO SAMPLES 405 - 405.5 MUDSTONE; YELLOWISH GRAY 10% POROSITY: PIN POINT VUGS, VUGULAR, INTERGRANULAR GRAIN TYPE: SKELTAL CAST; 02% ALLOCHEMICAL CONSTITUENTS GRAIN SIZE: MEDIUM; RANGE: FINE TO MEDIUM OTHER FEATURES: CHALKY, DOLOMITIC 405.5- 410 MUDSTONE; WHITE TO YELLOWISH GRAY 07% POROSITY: INTERGRANULAR, MOLDIC GRAIN TYPE: SKELTAL CAST; 05% ALLOCHEMICAL CONSTITUENTS GRAIN SIZE: FINE; RANGE: VERY FINE TO GRAVEL POOR INDURATION CEMENT TYPE (S): CALCILUTITE MATRIX, DOLOMITE CEMENT OTHER FEATURES: DOLOMITIC, GRANULAR FOSSILS: FOSSIL MOLDS

MODERATELY DOLOMITIC, WITH MOLDIC POROSITY. THIN VEINS OF ORGANIC MATERIAL. MOLDIC POROSITY IS ON AVERAGE FINE TO VERY FINE; CAN RANGE UP COARSE GRAIN PORE SIZE.

410 - 411.9 MUDSTONE; WHITE TO YELLOWISH GRAY

25% POROSITY: MOLDIC

GRAIN TYPE: SKELTAL CAST; 02% ALLOCHEMICAL CONSTITUENTS

GRAIN SIZE: COARSE; RANGE: MEDIUM TO VERY COARSE

MODERATE INDURATION

CEMENT TYPE(S): DOLOMITE CEMENT

OTHER FEATURES: DOLOMITIC

FOSSILS: BENTHIC FORAMINIFERA

INCREASE IN MOLDIC POROSITY AND MOLDIC POROSITY SIZE; PORE SIZE IS ON AVERAGE COARSE. MOLDS ARE PRIMARILY FABULARIA

SIZE IS ON AVERAGE CUARSE. MULDS ARE PRIMARILY FABULARIA

VAUGHANI. HIGH RECRYSTALLIZATION. MODERATELY DOLOMITIZED.

411.9- 413.3 MUDSTONE; YELLOWISH GRAY

10% POROSITY: INTERGRANULAR

GRAIN TYPE: SKELETAL; 05% ALLOCHEMICAL CONSTITUENTS

GRAIN SIZE: GRAVEL; RANGE: MEDIUM TO GRAVEL

POOR INDURATION

CEMENT TYPE(S): CALCILUTITE MATRIX, DOLOMITE CEMENT

OTHER FEATURES: GRANULAR

FOSSILS: FOSSIL FRAGMENTS, FOSSIL MOLDS

SLIGHTLY WEATHERED WITH MINOR IRON STAINING. VERY POORLY

INDURATED. MODERATELY DOLOMITIZED.

413.3- 415 WACKESTONE; YELLOWISH GRAY

15% POROSITY: INTERGRANULAR, MOLDIC

GRAIN TYPE: SKELETAL, SKELTAL CAST

30% ALLOCHEMICAL CONSTITUENTS

GRAIN SIZE: GRAVEL; RANGE: MEDIUM TO GRAVEL

POOR INDURATION

CEMENT TYPE(S): CALCILUTITE MATRIX, DOLOMITE CEMENT

OTHER FEATURES: GRANULAR

FOSSILS: FOSSIL FRAGMENTS, FOSSIL MOLDS, MOLLUSKS

BIVALVE AND GASTROPOD MOLDS AND CASTS. MODERATELY

DOLOMITIZED. MODERATELY WEATHERED WITH ABUNDANT VEINS OF

IRON STAINING RUNNING THROUGH CORE AND FOSSIL CASTS.

415 - 416.6 MUDSTONE; YELLOWISH GRAY

10% POROSITY: INTERGRANULAR, MOLDIC

GRAIN SIZE: MICROCRYSTALLINE

RANGE: MICROCRYSTALLINE TO MICROCRYSTALLINE

POOR INDURATION

CEMENT TYPE(S): CALCILUTITE MATRIX, DOLOMITE CEMENT

OTHER FEATURES: GRANULAR

SLIGHT WEATHERING WITH MINOR IRON STAINING. MODERATELY

DOLOMITIZED. POROSITY HIGHLY VARIABLE. RANGE OF 05% TO 15%.

ORGANIC MATTER PRESENT.

416.6- 420 WACKESTONE; YELLOWISH GRAY

25% POROSITY: MOLDIC, INTERGRANULAR

GRAIN TYPE: SKELETAL, SKELTAL CAST

15% ALLOCHEMICAL CONSTITUENTS

GRAIN SIZE: GRAVEL; RANGE: VERY COARSE TO GRAVEL

MODERATE INDURATION

CEMENT TYPE(S): CALCILUTITE MATRIX, DOLOMITE CEMENT

FOSSILS: FOSSIL FRAGMENTS, FOSSIL MOLDS, MOLLUSKS

BENTHIC FORAMINIFERA

POROSITY IS DOMINANTLY MOLDIC; COMPRISED MAINLY OF FABULARIA VAUGHANI MOLDS. GRAVEL SIZE GASTROPOD MOLDS AND CASTS PRESENT. THOUGH POROSITY IS HIGH, PERMEABILITY IS VERY LOW.

420 - 422.2 MUDSTONE; YELLOWISH GRAY

25% POROSITY: MOLDIC, INTERGRANULAR GRAIN TYPE: SKELETAL, SKELTAL CAST 02% ALLOCHEMICAL CONSTITUENTS

GRAIN SIZE: GRAVEL; RANGE: VERY COARSE TO GRAVEL

MODERATE INDURATION

CEMENT TYPE(S): CALCILUTITE MATRIX, DOLOMITE CEMENT

ACCESSORY MINERALS: ORGANICS-07%

OTHER FEATURES: GRANULAR

MODERATELY DOLOMITIC. HIGH MOLDIC POROSITY WITH FINE TO MEDIUM PORE SIZE.

422.2- 424.4 MUDSTONE; YELLOWISH GRAY

20% POROSITY: INTERGRANULAR, MOLDIC

GRAIN SIZE: MICROCRYSTALLINE

RANGE: MICROCRYSTALLINE TO MICROCRYSTALLINE

POOR INDURATION

CEMENT TYPE(S): CALCILUTITE MATRIX, DOLOMITE CEMENT

OTHER FEATURES: GRANULAR

424.4- 428.5 WACKESTONE; YELLOWISH GRAY

25% POROSITY: MOLDIC, VUGULAR, POSSIBLY HIGH PERMEABILITY GRAIN TYPE: SKELETAL, SKELTAL CAST 30% ALLOCHEMICAL CONSTITUENTS GRAIN SIZE: COARSE; RANGE: MEDIUM TO GRAVEL MODERATE INDURATION CEMENT TYPE(S): CALCILUTITE MATRIX, DOLOMITE CEMENT ACCESSORY MINERALS: ORGANICS-05% FOSSILS: FOSSIL FRAGMENTS, FOSSIL MOLDS, MOLLUSKS

BENTHIC FORAMINIFERA

MODERATELY DOLOMITIC. HIGHLY POROUS. SOME MOLDS OF FABULARIA VAUGHANI. POSSIBLE ECHINOID FRAGMENTS.

428.5- 430 MUDSTONE; WHITE

05% POROSITY: MOLDIC, INTERGRANULAR

GRAIN TYPE: SKELETAL; 02% ALLOCHEMICAL CONSTITUENTS

GRAIN SIZE: COARSE; RANGE: MEDIUM TO COARSE

MODERATE INDURATION

CEMENT TYPE(S): CALCILUTITE MATRIX, DOLOMITE CEMENT MODERATELY DOLOMITIC.

430 - 433.1 WACKESTONE; YELLOWISH GRAY

15% POROSITY: MOLDIC

GRAIN TYPE: SKELETAL, SKELTAL CAST, INTRACLASTS

40% ALLOCHEMICAL CONSTITUENTS

GRAIN SIZE: COARSE; RANGE: MEDIUM TO VERY COARSE

GOOD INDURATION

CEMENT TYPE(S): CALCILUTITE MATRIX, DOLOMITE CEMENT

FOSSILS: FOSSIL MOLDS, FOSSIL FRAGMENTS

BENTHIC FORAMINIFERA, MOLLUSKS, ALGAE

THIN BED OF MEDIUM TO COARSE GRAINED PACKSTONE AT TOP OF SECTION. MODERATELY DOLOMITIC. CORALINE ALGAE & FABULARI VAUGHANI AND GASTROPOD MOLDS PRESENT.

433.1- 435 MUDSTONE; YELLOWISH GRAY

05% POROSITY: INTERGRANULAR

GRAIN TYPE: SKELETAL, SKELTAL CAST

05% ALLOCHEMICAL CONSTITUENTS

GRAIN SIZE: COARSE; RANGE: MEDIUM TO GRAVEL

POOR INDURATION

CEMENT TYPE(S): CALCILUTITE MATRIX, DOLOMITE CEMENT

435 - 440 MUDSTONE; YELLOWISH GRAY

20% POROSITY: MOLDIC, INTERGRANULAR

GRAIN TYPE: SKELETAL, SKELTAL CAST

05% ALLOCHEMICAL CONSTITUENTS

GRAIN SIZE: GRAVEL; RANGE: MEDIUM TO GRAVEL

MODERATE INDURATION

CEMENT TYPE(S): CALCILUTITE MATRIX, DOLOMITE CEMENT

OTHER FEATURES: GRANULAR

FOSSILS: FOSSIL MOLDS, FOSSIL FRAGMENTS

MODERATELY DOLOMITIC. HIGHLY RECRYSTALLIZED IN CERTAIN

PORTIONS OF CORE. MOLDIC POROSITY PRESENT THROUGHOUT CORE

BEING ON AVERAGE OF MEDIUM SIZE. MOLDIC POROSITY % IS

VARIABLE, RANGING FROM 15 TO 20% COMMONLY, BUT CAN GO AS

LOW AS 5% IN CERTAIN SECTIONS.

440 - 441.6 MUDSTONE; YELLOWISH GRAY

10% POROSITY: INTERGRANULAR

GRAIN SIZE: MICROCRYSTALLINE

RANGE: MICROCRYSTALLINE TO MICROCRYSTALLINE

POOR INDURATION

CEMENT TYPE(S): CALCILUTITE MATRIX, DOLOMITE CEMENT

SLIGHTLY DOLOMITIC.

441.6- 445 MUDSTONE; YELLOWISH GRAY

25% POROSITY: MOLDIC, INTERGRANULAR

GRAIN TYPE: SKELTAL CAST; 01% ALLOCHEMICAL CONSTITUENTS

GRAIN SIZE: COARSE; RANGE: MEDIUM TO GRAVEL

MODERATE INDURATION

CEMENT TYPE(S): CALCILUTITE MATRIX, DOLOMITE CEMENT

OTHER FEATURES: GRANULAR, DOLOMITIC

ABUNDANT FABULARIA VAUGHANI MOLDS AT TOP OF SECTION. VERY

GRANULAR. MOLDIC POROSITY IS DOMINANT POROSITY TYPE.

445 - 450 MUDSTONE; YELLOWISH GRAY

20% POROSITY: MOLDIC, INTERGRANULAR

GRAIN TYPE: SKELTAL CAST; 05% ALLOCHEMICAL CONSTITUENTS

GRAIN SIZE: VERY COARSE; RANGE: MEDIUM TO GRAVEL

MODERATE INDURATION

CEMENT TYPE(S): CALCILUTITE MATRIX, DOLOMITE CEMENT

OTHER FEATURES: GRANULAR

FOSSILS: FOSSIL MOLDS

MOLDIC POROSITY IS DOMINANT. ABUNDANT FABULARIA VAUGHANI

MOLDS THROUGHOUT SECTION.

450 - 451 MUDSTONE; YELLOWISH GRAY

10% POROSITY: INTERGRANULAR, MOLDIC

GRAIN TYPE: SKELTAL CAST; 07% ALLOCHEMICAL CONSTITUENTS

GRAIN SIZE: GRAVEL; RANGE: GRAVEL TO GRAVEL

MODERATE INDURATION

CEMENT TYPE(S): CALCILUTITE MATRIX, DOLOMITE CEMENT

OTHER FEATURES: DOLOMITIC, GRANULAR

FOSSILS: FOSSIL MOLDS

BRYOZOAN, GASTROPD, & BIVALVE MOLDS PRESENT. FOSSIL CONTENT

IS HIGHEST AT TOP, DECREASES WITH DEPTH. INTERGRANULAR POROSITY DOMINANT.

451 - 455 MUDSTONE; YELLOWISH GRAY

10% POROSITY: INTERGRANULAR, MOLDIC

GRAIN TYPE: SKELTAL CAST; 03% ALLOCHEMICAL CONSTITUENTS

GRAIN SIZE: COARSE; RANGE: MEDIUM TO COARSE

POOR INDURATION

CEMENT TYPE(S): CALCILUTITE MATRIX, DOLOMITE CEMENT

OTHER FEATURES: DOLOMITIC FOSSILS: FOSSIL MOLDS

455 - 460 MUDSTONE; YELLOWISH GRAY

10% POROSITY: INTERGRANULAR, MOLDIC

GRAIN TYPE: SKELTAL CAST, SKELETAL

01% ALLOCHEMICAL CONSTITUENTS

GRAIN SIZE: GRAVEL; RANGE: GRAVEL TO GRAVEL

POOR INDURATION

CEMENT TYPE(S): CALCILUTITE MATRIX, DOLOMITE CEMENT

ACCESSORY MINERALS: ORGANICS-02%

OTHER FEATURES: DOLOMITIC, GRANULAR

FOSSILS: FOSSIL FRAGMENTS, FOSSIL MOLDS

SOME ORGANIC MATERIAL - APPEARS TO BE PLANT FRAGMENTS. VERY

POORLY INDURATED.

460 - 465 MUDSTONE; YELLOWISH GRAY

10% POROSITY: INTERGRANULAR, MOLDIC

GRAIN TYPE: SKELETAL, SKELTAL CAST

05% ALLOCHEMICAL CONSTITUENTS

GRAIN SIZE: GRAVEL; RANGE: COARSE TO GRAVEL

POOR INDURATION

CEMENT TYPE(S): CALCILUTITE MATRIX, DOLOMITE CEMENT

ACCESSORY MINERALS: ORGANICS-01%

FOSSILS: BENTHIC FORAMINIFERA, FOSSIL MOLDS

FOSSIL FRAGMENTS

SLIGHTLY DOLOMITIC. OVERALL A MUDSTONE WITH LITTLE FOSSIL

CONTENT. HOWEVER SECTION HAS ZONES OF ABUNDANT FOSSILS

INTERSPERSED THROUGHOUT THE SECTION. IN THESE ZONES, FOSSIL

CONTENT IS AT A MAX 09%. FOSSILS ARE DOMINANTLY CASTS.

FABULARIA VAUGHANI MOLDS PRESENT.

465 - 470 MUDSTONE; YELLOWISH GRAY

25% POROSITY: MOLDIC

GRAIN TYPE: SKELTAL CAST; 03% ALLOCHEMICAL CONSTITUENTS

GRAIN SIZE: GRAVEL; RANGE: COARSE TO GRAVEL

MODERATE INDURATION

CEMENT TYPE(S): CALCILUTITE MATRIX, DOLOMITE CEMENT

OTHER FEATURES: DOLOMITIC, GRANULAR

INDURATION RANGES BETWEEN GOOD AND POOR. MODERATELY

DOLOMITIC.

470 - 475 MUDSTONE; WHITE TO YELLOWISH GRAY

15% POROSITY: INTERGRANULAR

GRAIN SIZE: MICROCRYSTALLINE

RANGE: MICROCRYSTALLINE TO MICROCRYSTALLINE

POOR INDURATION

CEMENT TYPE(S): CALCILUTITE MATRIX

SEDIMENTARY STRUCTURES: LAMINATED

OTHER FEATURES: DOLOMITIC

COMPLETE LACK OF FOSSILS. VERY SLIGHTLY DOLOMITIC. THIN

LAMINATIONS OF PALE YELLOWISH BROWN, CALCITIC, SILT & CLAY PRESENT AT TOP OF SECTION. BENEATH THESE LAMINATIONS ARE ROUGHLY VERTICAL SEGMENTS OF BROWN CLAY & SILT WITH LARGE COARSE SIZED CALCITE CRYSTALS - POSSIBLY REMAINS OF BURROWS. TOWARD BOTTOM OF SECTION THERE IS A ~1 INCH BED OF PALE YELLOWISH BROWN CALCITIC SILT/CLAY WITH FINE LAMINATIONS.

475 - 476.3 WACKESTONE; YELLOWISH GRAY

25% POROSITY: MOLDIC

GRAIN TYPE: SKELTAL CAST; 10% ALLOCHEMICAL CONSTITUENTS

GRAIN SIZE: GRAVEL; RANGE: COARSE TO GRAVEL

POOR INDURATION

CEMENT TYPE(S): CALCILUTITE MATRIX, DOLOMITE CEMENT

OTHER FEATURES: DOLOMITIC, GRANULAR

FOSSILS: FOSSIL MOLDS, ALGAE, BRYOZOA, MOLLUSKS

BENTHIC FORAMINIFERA

POROSITY DUE PRIMARILY TO FABULARIA VAUGHANI MOLDS. MOLDS

TYPICALLY COARSE TO VERY COARSE IN SIZE.

476.3- 481.5 MUDSTONE; WHITE TO YELLOWISH GRAY

07% POROSITY: INTERGRANULAR

GRAIN TYPE: SKELTAL CAST; 01% ALLOCHEMICAL CONSTITUENTS

GRAIN SIZE: GRAVEL; RANGE: GRAVEL TO GRAVEL

MODERATE INDURATION

CEMENT TYPE(S): CALCILUTITE MATRIX

OTHER FEATURES: DOLOMITIC

POOR TO MODERATE INDURATION. SLIGHTLY DOLOMITIC. POSSIBLE

PLANT FRAGMENTS. MOTTLING AND BURROWS PRESENT.

MOTTLES/BURROWS ARE COMPRISED OF BLUE-GRAY SEDIMENT.

481.5- 485 MUDSTONE; WHITE TO YELLOWISH GRAY

15% POROSITY: MOLDIC, INTERGRANULAR

GRAIN TYPE: SKELTAL CAST, SKELETAL

03% ALLOCHEMICAL CONSTITUENTS

GRAIN SIZE: COARSE; RANGE: COARSE TO COARSE

MODERATE INDURATION

CEMENT TYPE(S): CALCILUTITE MATRIX, DOLOMITE CEMENT PRIMARILY MUDSTONE WITH THIN FRAGMENTS & LAMINATIONS OF WEATHERED ORGANIC MATERIAL. POROSITY VARIABLE, RANGING FROM 05-20%. BASE OF SECTION COMPOSED OF WACKESTONE WITH 20% POROSITY. PORES ARE PRIMARILY MOLDIC, WITH SPARRY CALCITE

GROWING ON THE INSIDE.

485 - 490 MUDSTONE; WHITE

10% POROSITY: INTERGRANULAR

GRAIN SIZE: MICROCRYSTALLINE

RANGE: MICROCRYSTALLINE TO MICROCRYSTALLINE

POOR INDURATION

CEMENT TYPE(S): CALCILUTITE MATRIX, DOLOMITE CEMENT

OTHER FEATURES: DOLOMITIC

MODERATELY DOLOMITIC. VERY THIN FRAGMENTS AND "VEIN" LIKE

FRAGMENTS OF ORGANICS.

490 - 493 MUDSTONE; WHITE

10% POROSITY: INTERGRANULAR, MOLDIC

GRAIN SIZE: MICROCRYSTALLINE

RANGE: MICROCRYSTALLINE TO MICROCRYSTALLINE

POOR INDURATION

CEMENT TYPE(S): CALCILUTITE MATRIX, DOLOMITE CEMENT

OTHER FEATURES: DOLOMITIC
VERY SLIGHTLY DOLOMITIC. SOME MANGANESE OXIDE STAINING.

493 - 495 MUDSTONE; YELLOWISH GRAY TO DARK YELLOWISH BROWN
POROSITY: INTERGRANULAR
GRAIN SIZE: MICROCRYSTALLINE
RANGE: MICROCRYSTALLINE TO MICROCRYSTALLINE
MODERATE INDURATION
CEMENT TYPE(S): CALCILUTITE MATRIX, DOLOMITE CEMENT
ACCESSORY MINERALS: CLAY-45%, ORGANICS-15%
OTHER FEATURES: DOLOMITIC
MUDSTONE IS INTERBEDDED WITH DARK BROWN TO BLACK CLAY
SEAMS. CLAY IS ALSO PRESENT IN MATRIX. VERY HETEROGENEOUS
SECTION. CLAY CONTENT IS HIGH. SLIGHTLY DOLOMITIC. BLACK
ORGANIC, ANGULAR, COARSE TO VERY COARSE SIZED FRAGMENTS
PRESENT IN BOTTOM HALF OF SECTION. POROSITY DIFFICULT TO

ESTIMATE GIVEN THE HETEROGENEITY OF THE SECTION.

495 - 498.3 MUDSTONE; YELLOWISH GRAY

05% POROSITY: INTERGRANULAR, INTERCRYSTALLINE
GRAIN SIZE: MICROCRYSTALLINE
RANGE: MICROCRYSTALLINE TO MICROCRYSTALLINE
MODERATE INDURATION
CEMENT TYPE(S): CALCILUTITE MATRIX, DOLOMITE CEMENT
SEDIMENTARY STRUCTURES: LAMINATED
OTHER FEATURES: DOLOMITIC, MUDDY
HIGHLY DOLOMITIC (~45% ALTERATION). LAMINATIONS TO VERY
THIN BEDS OF DARK BROWN MUD INTERSPERSED THROUGH OUT
SECTION. INTRACLASTS (WHICH APPEAR TO BE RIPUP CLASTS)
BURROWS, & SOFT SEDIMENT DEFORMATION OFTEN ASSOCIATED WITH
THESE CLAY LAMINATIONS AND BEDS. AT VERY BASE OF SECTION
CORE BECOMES PALE YELLOWISH BROWN, COMPLETELY
RECRYSTALLIZED CALCITE (NO DOLOMITE) WITH BURROWS INFILLED
WITH WHITE UN-RECRYSTALLIZED CALCITE.

- 498.3- 499 CLAY; GRAYISH BROWN
 42% POROSITY: INTERGRANULAR; UNCONSOLIDATED
 SEDIMENTARY STRUCTURES: FISSILE
 CONTAINS FRAGMENTS OF WHITE LIMESTONE.
- 499 502 MUDSTONE; YELLOWISH GRAY
 05% POROSITY: INTERGRANULAR, INTERCRYSTALLINE
 GRAIN SIZE: MICROCRYSTALLINE
 RANGE: MICROCRYSTALLINE TO MICROCRYSTALLINE
 MODERATE INDURATION
 CEMENT TYPE(S): CALCILUTITE MATRIX, DOLOMITE CEMENT
 OTHER FEATURES: DOLOMITIC
 MODERATELY DOLOMITIC. SOME BURROWS INFILLED WITH SPARRY
 CALCITE. CALCITE RECRYSTALLIZED IN CERTAIN PARTS OF CORE
 BUT NOT ALL. RECRYSTALLIZED CALCITE IS SUCROSIC. AT BASE OF
 SECTION DARK CLAY APPEARS.
- 502 505 CLAY; GRAYISH BROWN
 42% POROSITY: INTERGRANULAR; POOR INDURATION
 SEDIMENTARY STRUCTURES: FISSILE
 ORGANIC RICH CLAY. BASE OF SECTION GRADES INTO A BED (~6
 INCHES THICK) OF CALCITE OR DOLOMITE CEMENTED SANDSTONE
 WITH SUBANGULAR TO SUBROUNDED VERY FINE QUARTZ GRAINS.
 SANDSTONE IS MODERATE YELLOWISH BROWN IN COLOR.

SANDSTONE; MODERATE YELLOWISH BROWN TO GRAYISH ORANGE 505 - 510 45% POROSITY: INTERGRANULAR, MOLDIC GRAIN SIZE: VERY FINE; RANGE: VERY FINE TO FINE ROUNDNESS: SUB-ANGULAR TO SUB-ROUNDED; MEDIUM SPHERICITY MODERATE INDURATION CEMENT TYPE(S): CLAY MATRIX SEDIMENTARY STRUCTURES: LAMINATED ACCESSORY MINERALS: ORGANICS-10% OTHER FEATURES: CALCAREOUS SANDSTONE GRAINS ARE QUARTZ, COATED WITH & CEMENTED WITH CALCITE. GRAINS ARE OFTEN CEMENTED LIGHTLY WITH CALCITE (LEAVING THE MATRIX UNFILLED). MIDSECTION, THERE IS A SEGMENT WHERE THE GRAINS ARE TIGHTLY CEMENTED (MATRIX COMPLETELY FILLED WITH SPARRY CALCITE), REDUCING POROSITY IN THIS SECTION TO ~01%. DOMINANT POROSITY IS INTERGRANULAR, WITH ZONES OF MOLDIC POROSITY INTERSPERSED THROUGHOUT THE SECTION. POROSITY IS VARIABLE: IN LIGHTLY CEMENTED AREAS, POROSITY IS AT 45%, IN TIGHTLY CEMENTED AREAS, POROSITY IS AT ~01%.

510 - 515 SANDSTONE; GRAYISH ORANGE 30% POROSITY: INTERGRANULAR, MOLDIC GRAIN SIZE: VERY FINE; RANGE: VERY FINE TO FINE ROUNDNESS: SUB-ANGULAR TO SUB-ROUNDED; MEDIUM SPHERICITY GOOD INDURATION CEMENT TYPE(S): CALCILUTITE MATRIX, SPARRY CALCITE CEMENT ACCESSORY MINERALS: SPAR-45%, QUARTZ-55% OTHER FEATURES: CRYSTALLINE FOSSILS: BENTHIC FORAMINIFERA FABULARIA VAUGHANI MOLDS. SPARRY CALCITE CONTENT (CEMENT AND CRYSTALS GROWING IN MOLDS) INCREASE WITH DEPTH. GRAINS ARE QUARTZ, COATED & CEMENTED BY SPARRY CALCITE. AT BASE OF SECTION, CORE IS COMPLETELY SPARRY CALCITE. SECTION IS BORDERLINE SANDY LIMESTONE.

- 515 520 SANDSTONE; GRAYISH ORANGE 20% POROSITY: VUGULAR, MOLDIC; GOOD INDURATION CEMENT TYPE(S): CALCILUTITE MATRIX, SPARRY CALCITE CEMENT ACCESSORY MINERALS: ORGANICS-01%, SPAR-45%, QUARTZ-55% VUGS FILLED WITH SPARRY CALCITE. THIN CALCITE VEINS (VERTICALLY & HORIZONALLY ORIENTED) PRESENT. MEDIUM TO FINE SIZED MOLDIC POROSITY. ORGANIC FRAGMENTS PRESENT. CEMENTATION VARIES BETWEEN CEMENTATION OF GRAINS ONLY (I.E. MATRIX IS OPEN/INTERGRANULAR POROSITY PRESENT) TO TIGHTLY CEMENTED FRAMEWORK WITH SPARRY CALCITE COMPLETELY FILLING THE MATRIX BETWEEN THE QUARTZ GRAINS. FOR THIS REASON POROSITY VARIES AS WELL, MAKING POROSITY ESTIMATES DIFFICULT. IN LIGHTLY CEMENTED AREAS, POROSITY IS ~30%. IN TIGHTLY CEMENTED AREAS, POROSITY IS ~02%. SOME BURROWING PRESENT.
- 520 522.6 AS ABOVE

VUGS FILLED WITH SPARRY CALCITE. THIN CALCITE VEINS
(VERTICALLY & HORIZONALLY ORIENTED) PRESENT. MEDIUM TO FINE
SIZED MOLDIC POROSITY. ORGANIC FRAGMENTS PRESENT.
CEMENTATION VARIES BETWEEN CEMENTATION OF GRAINS ONLY(I.E.
MATRIX IS OPEN/INTERGRANULAR POROSITY PRESENT) TO TIGHTLY
CEMENTED FRAMEWORK WITH SPARRY CALCITE COMPLETELY FILLING
THE MATRIX BETWEEN THE QUARTZ GRAINS. FOR THIS REASON
POROSITY VARIES AS WELL, MAKING POROSITY ESTIMATES

DIFFICULT. IN LIGHTLY CEMENTED AREAS, POROSITY IS $\sim 30\%$. IN TIGHTLY CEMENTED AREAS, POROSITY IS $\sim 02\%$. SOME BURROWING PRESENT.

522.6- 525 MUDSTONE; VERY LIGHT ORANGE TO LIGHT OLIVE GRAY 15% POROSITY: VUGULAR, MOLDIC GRAIN SIZE: MICROCRYSTALLINE

RANGE: MICROCRYSTALLINE TO MICROCRYSTALLINE

GOOD INDURATION

CEMENT TYPE(S): CALCILUTITE MATRIX, SPARRY CALCITE CEMENT ACCESSORY MINERALS: SPAR-01%

VERY VUGGY SECTION WITH BURROW TEXTURES & QUARTZ VEINING. SPARRY CALCITE FILLS VUGS. MINOR ORGANIC FRAGMENTS.

525 - 527 MUDSTONE; VERY LIGHT ORANGE

05% POROSITY: INTERGRANULAR

GRAIN SIZE: MICROCRYSTALLINE

RANGE: MICROCRYSTALLINE TO MICROCRYSTALLINE

GOOD INDURATION

CEMENT TYPE(S): CALCILUTITE MATRIX

CALCITE VEINING. BURROWS INFILLED WITH POORLY INDURATED

MUDSTONE TEXTURE LIMESTONE.

527 - 530 MUDSTONE; GRAYISH BROWN

02% POROSITY: INTERCRYSTALLINE

GRAIN SIZE: MICROCRYSTALLINE

RANGE: MICROCRYSTALLINE TO MICROCRYSTALLINE

GOOD INDURATION

CEMENT TYPE(S): CALCILUTITE MATRIX, SPARRY CALCITE CEMENT

ACCESSORY MINERALS: ORGANICS-01%

OTHER FEATURES: HIGH RECRYSTALLIZATION, CRYSTALLINE BURROWS FILLED WITH POORLY INDURATED MUDSTONE TEXTURE

LIMESTONE.

530 - 536 MUDSTONE; VERY LIGHT ORANGE

15% POROSITY: VUGULAR, MOLDIC, INTERGRANULAR

GRAIN SIZE: MICROCRYSTALLINE

RANGE: MICROCRYSTALLINE TO MICROCRYSTALLINE

GOOD INDURATION

CEMENT TYPE(S): CALCILUTITE MATRIX

MOLDS ABUNDANT, HOWEVER, MOST MOLDS ARE COMPLETELY FILLED WITH SPARRY CALCITE, REDUCING OVERALL MOLDIC POROSITY.

536 - 540 MUDSTONE; VERY LIGHT ORANGE

15% POROSITY: INTERGRANULAR, MOLDIC

GRAIN SIZE: MICROCRYSTALLINE

RANGE: MICROCRYSTALLINE TO MICROCRYSTALLINE

MODERATE INDURATION

CEMENT TYPE(S): CALCILUTITE MATRIX, SPARRY CALCITE CEMENT

ACCESSORY MINERALS: QUARTZ-50%

OTHER FEATURES: GRANULAR

MOLDS ABUNDANT BUT ARE FILLED WITH SPARRY CALCITE. SANDY LIMESTONE. LAMINATIONS OF DARK BROWN TO BLACK CLAY &

ORGANICS APPEAR MID-SECTION.

540 - 542.6 DOLOSTONE;

20% POROSITY: MOLDIC; 50-90% ALTERED; SUBHEDRAL GRAIN SIZE: VERY FINE; RANGE: VERY FINE TO FINE

MODERATE INDURATION

CEMENT TYPE(S): DOLOMITE CEMENT

OTHER FEATURES: HIGH RECRYSTALLIZATION, CRYSTALLINE

- 542.6- 545 MUDSTONE; VERY LIGHT ORANGE
 05% POROSITY: MOLDIC
 GRAIN SIZE: MICROCRYSTALLINE
 RANGE: MICROCRYSTALLINE TO MICROCRYSTALLINE
 MODERATE INDURATION
 CEMENT TYPE(S): CALCILUTITE MATRIX, DOLOMITE CEMENT
 OTHER FEATURES: DOLOMITIC
 DOLOMITE ALTERATION IS MODERATE (~45%).
- 545 549 MUDSTONE; VERY LIGHT ORANGE
 30% POROSITY: MOLDIC
 GRAIN SIZE: MICROCRYSTALLINE
 RANGE: MICROCRYSTALLINE TO MICROCRYSTALLINE
 MODERATE INDURATION
 CEMENT TYPE(S): CALCILUTITE MATRIX, DOLOMITE CEMENT
 ACCESSORY MINERALS: QUARTZ-50%
 OTHER FEATURES: HIGH RECRYSTALLIZATION, CRYSTALLINE
 DOLOMITIC
 MODERATELY DOLOMITIC (~30%). HIGHLY RECRYSTALLIZED. SANDY
 (VERY FINE) LIMESTONE SAND IS QUARTZ. LAMINATIONS APPEAR
 AND END IN MID-SECTION.
- 549 549.9 WACKESTONE; VERY LIGHT ORANGE TO GRAYISH ORANGE
 03% POROSITY: VUGULAR, INTERGRANULAR, MOLDIC
 GRAIN TYPE: CRYSTALS, INTRACLASTS, CALCILUTITE
 20% ALLOCHEMICAL CONSTITUENTS
 GRAIN SIZE: VERY FINE; RANGE: CRYPTOCRYSTALLINE TO MEDIUM
 GOOD INDURATION
 CEMENT TYPE(S): CALCILUTITE MATRIX, SPARRY CALCITE CEMENT
 FOSSILS: FOSSIL MOLDS
 Vugs and molds contain large (course) crystals; good
 permeability; Thin clay layer at 549.9'
- 549.9- 551.8 DOLOSTONE; VERY LIGHT ORANGE TO GRAYISH ORANGE
 10% POROSITY: VUGULAR, INTERGRANULAR, MOLDIC
 10-50% ALTERED; SUBHEDRAL
 GRAIN SIZE: MICROCRYSTALLINE
 RANGE: CRYPTOCRYSTALLINE TO FINE; GOOD INDURATION
 CEMENT TYPE(S): CALCILUTITE MATRIX, DOLOMITE CEMENT
 OTHER FEATURES: MEDIUM RECRYSTALLIZATION, CALCAREOUS
 FOSSILS: FOSSIL MOLDS
 Also pinpoint vugs; high permeability; increase in
 induration (due to recrystalization) with depth
- 551.8- 552.5 DOLOSTONE; VERY LIGHT ORANGE TO GRAYISH ORANGE
 05% POROSITY: VUGULAR, MOLDIC, INTERCRYSTALLINE
 10-50% ALTERED; SUBHEDRAL
 GRAIN SIZE: MICROCRYSTALLINE
 RANGE: CRYPTOCRYSTALLINE TO VERY FINE; GOOD INDURATION
 CEMENT TYPE(S): DOLOMITE CEMENT, CALCILUTITE MATRIX
 OTHER FEATURES: MEDIUM RECRYSTALLIZATION, CALCAREOUS
 FOSSILS: FOSSIL MOLDS
 Lens-shaped molds; micrite content varies throughout (~40%)
- 552.5- 554.4 DOLOSTONE; GRAYISH ORANGE
 10% POROSITY: VUGULAR, MOLDIC, INTERCRYSTALLINE
 90-100% ALTERED; SUBHEDRAL
 GRAIN SIZE: MICROCRYSTALLINE

RANGE: CRYPTOCRYSTALLINE TO VERY FINE; GOOD INDURATION CEMENT TYPE(S): DOLOMITE CEMENT, CALCILUTITE MATRIX OTHER FEATURES: HIGH RECRYSTALLIZATION, CALCAREOUS FOSSILS: FOSSIL MOLDS Molds contain large crystals

- 554.4- 554.7 WACKESTONE; VERY LIGHT ORANGE TO GRAYISH ORANGE 01% POROSITY: PIN POINT VUGS, INTERGRANULAR GRAIN TYPE: CALCILUTITE, INTRACLASTS, CRYSTALS 25% ALLOCHEMICAL CONSTITUENTS GRAIN SIZE: MICROCRYSTALLINE RANGE: CRYPTOCRYSTALLINE TO FINE; GOOD INDURATION CEMENT TYPE(S): CALCILUTITE MATRIX OTHER FEATURES: DOLOMITIC Layers of fine grained crystals in micritic matrix
- 554.7- 555.2 DOLOSTONE; VERY LIGHT ORANGE TO GRAYISH ORANGE 01% POROSITY: PIN POINT VUGS, INTERCRYSTALLINE LOW PERMEABILITY; 90-100% ALTERED; ANHEDRAL GRAIN SIZE: MICROCRYSTALLINE RANGE: CRYPTOCRYSTALLINE TO VERY FINE; GOOD INDURATION CEMENT TYPE(S): DOLOMITE CEMENT OTHER FEATURES: HIGH RECRYSTALLIZATION, CALCAREOUS
- 555.2- 557.4 DOLOSTONE; VERY LIGHT ORANGE TO GRAYISH ORANGE 15% POROSITY: VUGULAR, INTERCRYSTALLINE, LOW PERMEABILITY 90-100% ALTERED; ANHEDRAL GRAIN SIZE: MICROCRYSTALLINE RANGE: CRYPTOCRYSTALLINE TO VERY FINE; GOOD INDURATION CEMENT TYPE (S): DOLOMITE CEMENT OTHER FEATURES: HIGH RECRYSTALLIZATION, CALCAREOUS FOSSILS: FOSSIL MOLDS, FOSSIL FRAGMENTS Large crystals in molds; decrease in dolomite with depth
- 557.4- 558 WACKESTONE; VERY LIGHT ORANGE TO GRAYISH ORANGE 20% POROSITY: VUGULAR, INTERGRANULAR GRAIN TYPE: CALCILUTITE, INTRACLASTS, CRYSTALS 40% ALLOCHEMICAL CONSTITUENTS GRAIN SIZE: MICROCRYSTALLINE RANGE: CRYPTOCRYSTALLINE TO MEDIUM; MODERATE INDURATION CEMENT TYPE(S): CALCILUTITE MATRIX, SPARRY CALCITE CEMENT FOSSILS: FOSSIL MOLDS
- 558 559.2 WACKESTONE; VERY LIGHT ORANGE TO GRAYISH ORANGE 10% POROSITY: VUGULAR, INTERGRANULAR, INTERCRYSTALLINE GRAIN TYPE: CRYSTALS, INTRACLASTS, CALCILUTITE 30% ALLOCHEMICAL CONSTITUENTS GRAIN SIZE: MICROCRYSTALLINE RANGE: CRYPTOCRYSTALLINE TO MEDIUM; MODERATE INDURATION CEMENT TYPE(S): SPARRY CALCITE CEMENT, CALCILUTITE MATRIX OTHER FEATURES: HIGH RECRYSTALLIZATION FOSSILS: FOSSIL MOLDS Variable porosity and induration
- 559.2- 559.5 MUDSTONE; VERY LIGHT ORANGE TO GRAYISH ORANGE 02% POROSITY: PIN POINT VUGS, INTERGRANULAR GRAIN TYPE: CALCILUTITE, INTRACLASTS 05% ALLOCHEMICAL CONSTITUENTS GRAIN SIZE: MICROCRYSTALLINE RANGE: CRYPTOCRYSTALLINE TO MICROCRYSTALLINE

GOOD INDURATION
CEMENT TYPE(S): CALCILUTITE MATRIX
ACCESSORY MINERALS: ORGANICS-02%

559.5- 562.7 DOLOSTONE; VERY LIGHT ORANGE TO GRAYISH ORANGE
02% POROSITY: VUGULAR, INTERCRYSTALLINE; 50-90% ALTERED
SUBHEDRAL
GRAIN SIZE: MICROCRYSTALLINE
RANGE: CRYPTOCRYSTALLINE TO MICROCRYSTALLINE
GOOD INDURATION
CEMENT TYPE(S): DOLOMITE CEMENT, CALCILUTITE MATRIX
ACCESSORY MINERALS: CALCILUTITE-05%
OTHER FEATURES: HIGH RECRYSTALLIZATION, CALCAREOUS

FOSSILS: FOSSIL MOLDS Good reaction to HCl but some reaction to Alizarin Red Increase in cyrstal size with depth; increase in porosity and molds

562.7- 563 WACKESTONE; VERY LIGHT ORANGE TO MODERATE ORANGE PINK VI% POROSITY
GRAIN TYPE: CALCILUTITE, INTRACLASTS
35% ALLOCHEMICAL CONSTITUENTS
GRAIN SIZE: MICROCRYSTALLINE
RANGE: CRYPTOCRYSTALLINE TO MEDIUM; MODERATE INDURATION
CEMENT TYPE(S): CALCILUTITE MATRIX
FOSSILS: FOSSIL MOLDS

- 563 563.8 MUDSTONE; GRAYISH ORANGE TO GRAYISH BROWN
 01% POROSITY: PIN POINT VUGS, INTERGRANULAR
 GRAIN TYPE: CALCILUTITE, INTRACLASTS
 05% ALLOCHEMICAL CONSTITUENTS
 GRAIN SIZE: MICROCRYSTALLINE
 RANGE: CRYPTOCRYSTALLINE TO MICROCRYSTALLINE
 GOOD INDURATION
 CEMENT TYPE(S): CALCILUTITE MATRIX, DOLOMITE CEMENT
 OTHER FEATURES: DOLOMITIC
 FOSSILS: FOSSIL MOLDS
- 563.8- 565 WACKESTONE; VERY LIGHT ORANGE TO GRAYISH ORANGE
 05% POROSITY: VUGULAR, INTERGRANULAR, MOLDIC
 GRAIN TYPE: CALCILUTITE, INTRACLASTS, CRYSTALS
 20% ALLOCHEMICAL CONSTITUENTS
 GRAIN SIZE: MICROCRYSTALLINE
 RANGE: CRYPTOCRYSTALLINE TO MEDIUM; GOOD INDURATION
 CEMENT TYPE(S): CALCILUTITE MATRIX, SPARRY CALCITE CEMENT
 OTHER FEATURES: MEDIUM RECRYSTALLIZATION
 Increase in recrystalization with depth
- 565 568.2 MUDSTONE; VERY LIGHT ORANGE TO GRAYISH ORANGE
 05% POROSITY: INTERCRYSTALLINE, MOLDIC, LOW PERMEABILITY
 GRAIN TYPE: CRYSTALS, CALCILUTITE
 05% ALLOCHEMICAL CONSTITUENTS
 GRAIN SIZE: MICROCRYSTALLINE
 RANGE: CRYPTOCRYSTALLINE TO VERY FINE; GOOD INDURATION
 CEMENT TYPE(S): SPARRY CALCITE CEMENT, CALCILUTITE MATRIX
 OTHER FEATURES: HIGH RECRYSTALLIZATION
 FOSSILS: FOSSIL MOLDS
 Layers of micrite at 566.0 and 567.2' Large crystals in molds

568.2- 572 MUDSTONE; VERY LIGHT ORANGE TO GRAYISH ORANGE
03% POROSITY: INTERCRYSTALLINE, MOLDIC, LOW PERMEABILITY
GRAIN TYPE: CRYSTALS, CALCILUTITE
08% ALLOCHEMICAL CONSTITUENTS
GRAIN SIZE: MICROCRYSTALLINE
RANGE: CRYPTOCRYSTALLINE TO VERY FINE; GOOD INDURATION
CEMENT TYPE(S): SPARRY CALCITE CEMENT, CALCILUTITE MATRIX
ACCESSORY MINERALS: ORGANICS-01%
OTHER FEATURES: HIGH RECRYSTALLIZATION
FOSSILS: FOSSIL MOLDS
Large crystals in molds; Large cavity (>1/2" diam.) at
570.3'; White evaporite crystals within vugs.

572 - 572.5 WACKESTONE; YELLOWISH GRAY TO VERY LIGHT ORANGE
03% POROSITY: INTERGRANULAR, VUGULAR
GRAIN TYPE: CALCILUTITE, INTRACLASTS
40% ALLOCHEMICAL CONSTITUENTS
GRAIN SIZE: MICROCRYSTALLINE
RANGE: CRYPTOCRYSTALLINE TO MEDIUM; MODERATE INDURATION
CEMENT TYPE(S): CALCILUTITE MATRIX

572.5- 575 WACKESTONE; VERY LIGHT ORANGE TO GRAYISH ORANGE
05% POROSITY: VUGULAR, MOLDIC, INTERGRANULAR
GRAIN TYPE: CRYSTALS, INTRACLASTS, CALCILUTITE
30% ALLOCHEMICAL CONSTITUENTS
GRAIN SIZE: MICROCRYSTALLINE
RANGE: CRYPTOCRYSTALLINE TO MEDIUM; GOOD INDURATION
CEMENT TYPE(S): SPARRY CALCITE CEMENT, CALCILUTITE MATRIX
OTHER FEATURES: HIGH RECRYSTALLIZATION
FOSSILS: FOSSIL MOLDS, FOSSIL FRAGMENTS
Increase in recrystalization with depth.

575 - 576.5 MUDSTONE; VERY LIGHT ORANGE TO GRAYISH ORANGE
08% POROSITY: VUGULAR, MOLDIC, INTERCRYSTALLINE
GRAIN TYPE: CRYSTALS, CALCILUTITE
05% ALLOCHEMICAL CONSTITUENTS
GRAIN SIZE: MICROCRYSTALLINE
RANGE: CRYPTOCRYSTALLINE TO FINE; GOOD INDURATION
CEMENT TYPE(S): SPARRY CALCITE CEMENT, CALCILUTITE MATRIX
OTHER FEATURES: HIGH RECRYSTALLIZATION
FOSSILS: FOSSIL MOLDS

576.5- 577 MUDSTONE; VERY LIGHT ORANGE TO GRAYISH ORANGE
01% POROSITY: PIN POINT VUGS, INTERGRANULAR
GRAIN TYPE: CALCILUTITE, INTRACLASTS, CRYSTALS
05% ALLOCHEMICAL CONSTITUENTS
GRAIN SIZE: MICROCRYSTALLINE
RANGE: CRYPTOCRYSTALLINE TO FINE; GOOD INDURATION
CEMENT TYPE(S): CALCILUTITE MATRIX
Large cavity (1/2" x 1") at 576.8'

577 - 580 MUDSTONE; VERY LIGHT ORANGE TO GRAYISH ORANGE
03% POROSITY: VUGULAR, INTERCRYSTALLINE, MOLDIC
GRAIN TYPE: CRYSTALS, CALCILUTITE
05% ALLOCHEMICAL CONSTITUENTS
GRAIN SIZE: MICROCRYSTALLINE
RANGE: CRYPTOCRYSTALLINE TO FINE; GOOD INDURATION
CEMENT TYPE(S): SPARRY CALCITE CEMENT, CALCILUTITE MATRIX
OTHER FEATURES: HIGH RECRYSTALLIZATION
FOSSILS: FOSSIL MOLDS

White mineral infilling molds (possibly chert); Region of low recrystalization at 578.4'; Increase in porosity at 578.5' (~15%)

- 580 580.8 WACKESTONE; VERY LIGHT ORANGE
 15% POROSITY: VUGULAR, MOLDIC, INTERGRANULAR
 GRAIN TYPE: CALCILUTITE, INTRACLASTS, CRYSTALS
 15% ALLOCHEMICAL CONSTITUENTS
 GRAIN SIZE: MICROCRYSTALLINE
 RANGE: CRYPTOCRYSTALLINE TO MEDIUM; MODERATE INDURATION
 CEMENT TYPE(S): CALCILUTITE MATRIX
 FOSSILS: FOSSIL MOLDS
 Large crystals in vugs and molds
- 580.8583.2 MUDSTONE; VERY LIGHT ORANGE TO GRAYISH ORANGE
 15% POROSITY: VUGULAR, MOLDIC, INTERCRYSTALLINE
 GRAIN TYPE: CRYSTALS, CALCILUTITE, INTRACLASTS
 05% ALLOCHEMICAL CONSTITUENTS
 GRAIN SIZE: MICROCRYSTALLINE
 RANGE: CRYPTOCRYSTALLINE TO MICROCRYSTALLINE
 GOOD INDURATION
 CEMENT TYPE(S): SPARRY CALCITE CEMENT, CALCILUTITE MATRIX
 OTHER FEATURES: HIGH RECRYSTALLIZATION
 FOSSILS: FOSSIL MOLDS
 Depth is estimated due to recovery (only 3 feet between
 580.5' and 585.0')
- 583.2- 583.7 WACKESTONE; VERY LIGHT ORANGE TO GRAYISH ORANGE
 15% POROSITY: VUGULAR, MOLDIC, INTERCRYSTALLINE
 GRAIN TYPE: CRYSTALS, CALCILUTITE, INTRACLASTS
 20% ALLOCHEMICAL CONSTITUENTS
 GRAIN SIZE: MICROCRYSTALLINE
 RANGE: CRYPTOCRYSTALLINE TO FINE; GOOD INDURATION
 CEMENT TYPE(S): SPARRY CALCITE CEMENT, CALCILUTITE MATRIX
 OTHER FEATURES: HIGH RECRYSTALLIZATION
 FOSSILS: FOSSIL MOLDS
- 583.7- 585 MUDSTONE; VERY LIGHT ORANGE TO GRAYISH ORANGE
 01% POROSITY: INTERGRANULAR, INTERCRYSTALLINE
 GRAIN TYPE: CRYSTALS, CALCILUTITE, INTRACLASTS
 03% ALLOCHEMICAL CONSTITUENTS
 GRAIN SIZE: MICROCRYSTALLINE
 RANGE: CRYPTOCRYSTALLINE TO VERY FINE; GOOD INDURATION
 CEMENT TYPE(S): SPARRY CALCITE CEMENT, CALCILUTITE MATRIX
 ACCESSORY MINERALS: ORGANICS-01%
 OTHER FEATURES: HIGH RECRYSTALLIZATION
 FOSSILS: FOSSIL MOLDS
- 585 585.2 MUDSTONE; VERY LIGHT ORANGE TO GRAYISH ORANGE
 15% POROSITY: VUGULAR, MOLDIC, INTERCRYSTALLINE
 GRAIN TYPE: CRYSTALS, CALCILUTITE, INTRACLASTS
 03% ALLOCHEMICAL CONSTITUENTS
 GRAIN SIZE: MICROCRYSTALLINE
 RANGE: CRYPTOCRYSTALLINE TO VERY FINE; GOOD INDURATION
 CEMENT TYPE(S): SPARRY CALCITE CEMENT, CALCILUTITE MATRIX
 OTHER FEATURES: HIGH RECRYSTALLIZATION
 FOSSILS: FOSSIL MOLDS
- 585.2- 585.4 MUDSTONE; VERY LIGHT ORANGE TO GRAYISH ORANGE 01% POROSITY: INTERGRANULAR, INTERCRYSTALLINE

GRAIN TYPE: CRYSTALS, CALCILUTITE, INTRACLASTS

03% ALLOCHEMICAL CONSTITUENTS GRAIN SIZE: MICROCRYSTALLINE

RANGE: CRYPTOCRYSTALLINE TO VERY FINE; GOOD INDURATION CEMENT TYPE(S): SPARRY CALCITE CEMENT, CALCILUTITE MATRIX

ACCESSORY MINERALS: ORGANICS-01%

OTHER FEATURES: HIGH RECRYSTALLIZATION

FOSSILS: FOSSIL MOLDS

- 585.4- 586 WACKESTONE; VERY LIGHT ORANGE TO GRAYISH ORANGE 05% POROSITY: VUGULAR, INTERGRANULAR, MOLDIC GRAIN TYPE: CRYSTALS, CALCILUTITE, INTRACLASTS 35% ALLOCHEMICAL CONSTITUENTS GRAIN SIZE: MICROCRYSTALLINE RANGE: CRYPTOCRYSTALLINE TO MEDIUM; GOOD INDURATION CEMENT TYPE(S): CALCILUTITE MATRIX, SPARRY CALCITE CEMENT OTHER FEATURES: MEDIUM RECRYSTALLIZATION FOSSILS: FOSSIL MOLDS, FOSSIL FRAGMENTS Increase in micrite with depth.
- 586 588 WACKESTONE; YELLOWISH GRAY TO VERY LIGHT ORANGE 03% POROSITY: VUGULAR, INTERGRANULAR, MOLDIC GRAIN TYPE: CRYSTALS, CALCILUTITE, INTRACLASTS 20% ALLOCHEMICAL CONSTITUENTS GRAIN SIZE: MICROCRYSTALLINE RANGE: CRYPTOCRYSTALLINE TO FINE; GOOD INDURATION CEMENT TYPE(S): CALCILUTITE MATRIX, SPARRY CALCITE CEMENT OTHER FEATURES: LOW RECRYSTALLIZATION FOSSILS: FOSSIL MOLDS Large burrows or molds (~1/4" diam.)
- 588 588.6 MUDSTONE; VERY LIGHT ORANGE TO GRAYISH BROWN 02% POROSITY: INTERGRANULAR, INTERCRYSTALLINE GRAIN TYPE: CALCILUTITE, CRYSTALS, INTRACLASTS 08% ALLOCHEMICAL CONSTITUENTS GRAIN SIZE: MICROCRYSTALLINE RANGE: CRYPTOCRYSTALLINE TO VERY FINE; GOOD INDURATION CEMENT TYPE(S): CALCILUTITE MATRIX SEDIMENTARY STRUCTURES: BEDDED, INTERBEDDED OTHER FEATURES: MEDIUM RECRYSTALLIZATION Interbedded with vuggy, moldic, crystalize wackestone
- 588.6- 591.3 WACKESTONE; VERY LIGHT ORANGE TO GRAYISH ORANGE 10% POROSITY: VUGULAR, MOLDIC, INTERCRYSTALLINE GRAIN TYPE: CRYSTALS, CALCILUTITE 40% ALLOCHEMICAL CONSTITUENTS GRAIN SIZE: MICROCRYSTALLINE RANGE: CRYPTOCRYSTALLINE TO VERY FINE; GOOD INDURATION CEMENT TYPE(S): SPARRY CALCITE CEMENT OTHER FEATURES: HIGH RECRYSTALLIZATION, DOLOMITIC Hard to determine if crystals are VF sand or silt size Moderate reaction to alizarin red and HCl
- 591.3- 592.3 MUDSTONE; VERY LIGHT ORANGE TO GRAYISH ORANGE <1% POROSITY: PIN POINT VUGS, INTERGRANULAR GRAIN TYPE: CALCILUTITE, CRYSTALS, INTRACLASTS 03% ALLOCHEMICAL CONSTITUENTS GRAIN SIZE: MICROCRYSTALLINE RANGE: CRYPTOCRYSTALLINE TO MICROCRYSTALLINE GOOD INDURATION

CEMENT TYPE(S): CALCILUTITE MATRIX

- 592.3- 592.8 WACKESTONE; VERY LIGHT ORANGE TO GRAYISH ORANGE
 03% POROSITY: INTERGRANULAR, VUGULAR
 GRAIN TYPE: CALCILUTITE, INTRACLASTS, CRYSTALS
 40% ALLOCHEMICAL CONSTITUENTS
 GRAIN SIZE: MICROCRYSTALLINE
 RANGE: CRYPTOCRYSTALLINE TO MEDIUM; MODERATE INDURATION
 CEMENT TYPE(S): CALCILUTITE MATRIX
- 592.8- 593.3 MUDSTONE; VERY LIGHT ORANGE TO GRAYISH BROWN
 <1% POROSITY: PIN POINT VUGS, INTERGRANULAR
 GRAIN TYPE: CALCILUTITE; 03% ALLOCHEMICAL CONSTITUENTS
 GRAIN SIZE: MICROCRYSTALLINE
 RANGE: CRYPTOCRYSTALLINE TO MICROCRYSTALLINE
 MODERATE INDURATION
 CEMENT TYPE(S): CALCILUTITE MATRIX
 SEDIMENTARY STRUCTURES: FISSILE, INTERBEDDED
 ACCESSORY MINERALS: ORGANICS-10%
 Interbedded with organic clays
- 593.3- 595 DOLOSTONE; VERY LIGHT ORANGE TO GRAYISH BROWN
 02% POROSITY: PIN POINT VUGS, INTERCRYSTALLINE
 LOW PERMEABILITY; 90-100% ALTERED; ANHEDRAL
 GRAIN SIZE: MICROCRYSTALLINE
 RANGE: CRYPTOCRYSTALLINE TO VERY FINE; GOOD INDURATION
 CEMENT TYPE(S): SPARRY CALCITE CEMENT
 OTHER FEATURES: CALCAREOUS
 FOSSILS: FOSSIL MOLDS
 Very slow reaction to Alizarin Red and slight reaction to
 HC1
- 595 597 WACKESTONE; VERY LIGHT ORANGE

 02% POROSITY: VUGULAR, MOLDIC, POSSIBLY HIGH PERMEABILITY
 GRAIN TYPE: CALCILUTITE, INTRACLASTS, CRYSTALS

 20% ALLOCHEMICAL CONSTITUENTS
 GRAIN SIZE: MICROCRYSTALLINE
 RANGE: CRYPTOCRYSTALLINE TO MEDIUM; GOOD INDURATION
 CEMENT TYPE(S): CALCILUTITE MATRIX
 SEDIMENTARY STRUCTURES: INTERBEDDED
 FOSSILS: FOSSIL MOLDS
 Some larger euhedral calcite crystals within matrix
 Interbedded with denser (less porous) mudstone
- 597 597.8 WACKESTONE; VERY LIGHT ORANGE
 05% POROSITY: VUGULAR, MOLDIC
 GRAIN TYPE: CALCILUTITE, INTRACLASTS, CRYSTALS
 20% ALLOCHEMICAL CONSTITUENTS
 GRAIN SIZE: MICROCRYSTALLINE
 RANGE: CRYPTOCRYSTALLINE TO MEDIUM; MODERATE INDURATION
 CEMENT TYPE(S): CALCILUTITE MATRIX, SPARRY CALCITE CEMENT
 FOSSILS: FOSSIL MOLDS
 Large burrows throughout and large (1/4" thick) fragmented
 fossil through the diameter of the core
- 597.8- 598.5 PACKSTONE; VERY LIGHT ORANGE TO GRAYISH ORANGE
 08% POROSITY: VUGULAR, MOLDIC, POSSIBLY HIGH PERMEABILITY
 GRAIN TYPE: INTRACLASTS, CALCILUTITE, CRYSTALS
 60% ALLOCHEMICAL CONSTITUENTS
 GRAIN SIZE: FINE; RANGE: CRYPTOCRYSTALLINE TO MEDIUM

MODERATE INDURATION

CEMENT TYPE(S): CALCILUTITE MATRIX

FOSSILS: FOSSIL MOLDS

Large euhedral crystals in vugs and white evaporite crystals (possibly gypsum); Large burrows or worm traces

598.5- 599 GRAINSTONE; GRAYISH BROWN

02% POROSITY: VUGULAR, INTERCRYSTALLINE

GRAIN TYPE: CRYSTALS, CALCILUTITE

95% ALLOCHEMICAL CONSTITUENTS

GRAIN SIZE: COARSE

RANGE: CRYPTOCRYSTALLINE TO VERY COARSE; GOOD INDURATION CEMENT TYPE(S): CALCILUTITE MATRIX, SPARRY CALCITE CEMENT

OTHER FEATURES: HIGH RECRYSTALLIZATION

Calcite crystals (subhedral-euhedral) in micritic matrix

599 - 599.3 MUDSTONE; GRAYISH ORANGE

<1% POROSITY: INTERGRANULAR

GRAIN TYPE: CALCILUTITE, INTRACLASTS

02% ALLOCHEMICAL CONSTITUENTS

GRAIN SIZE: CRYPTOCRYSTALLINE

RANGE: CRYPTOCRYSTALLINE TO MICROCRYSTALLINE

GOOD INDURATION

CEMENT TYPE(S): CALCILUTITE MATRIX

599.3- 603 WACKESTONE; VERY LIGHT ORANGE TO GRAYISH ORANGE

08% POROSITY: VUGULAR, MOLDIC

GRAIN TYPE: CALCILUTITE, INTRACLASTS, CRYSTALS

25% ALLOCHEMICAL CONSTITUENTS

GRAIN SIZE: MICROCRYSTALLINE

RANGE: CRYPTOCRYSTALLINE TO MEDIUM; GOOD INDURATION

CEMENT TYPE(S): CALCILUTITE MATRIX

ACCESSORY MINERALS: ORGANICS-01%

OTHER FEATURES: LOW RECRYSTALLIZATION

FOSSILS: FOSSIL MOLDS, FOSSIL FRAGMENTS

Induration and porosity vary slightly. Some areas >10% and

very permeable (but less indurated); Molds and fossils

appear to be from mollusks

603 - 603.6 PACKSTONE; VERY LIGHT ORANGE

05% POROSITY: VUGULAR, MOLDIC

GRAIN TYPE: INTRACLASTS, CALCILUTITE

75% ALLOCHEMICAL CONSTITUENTS

GRAIN SIZE: VERY FINE; RANGE: CRYPTOCRYSTALLINE TO FINE

GOOD INDURATION

CEMENT TYPE(S): CALCILUTITE MATRIX

ACCESSORY MINERALS: ORGANICS-02%

OTHER FEATURES: LOW RECRYSTALLIZATION

FOSSILS: FOSSIL MOLDS, FOSSIL FRAGMENTS Increase in recrystalization with depth

603.6- 605 WACKESTONE; VERY LIGHT ORANGE

05% POROSITY: VUGULAR, MOLDIC, INTERCRYSTALLINE

GRAIN TYPE: CRYSTALS, CALCILUTITE, INTRACLASTS

40% ALLOCHEMICAL CONSTITUENTS

GRAIN SIZE: MICROCRYSTALLINE

RANGE: CRYPTOCRYSTALLINE TO FINE; GOOD INDURATION

CEMENT TYPE(S): CALCILUTITE MATRIX, SPARRY CALCITE CEMENT

OTHER FEATURES: MEDIUM RECRYSTALLIZATION

FOSSILS: FOSSIL FRAGMENTS, FOSSIL MOLDS, MOLLUSKS

Large euhedral crystals in vugs and molds

605 - 605.5 GRAINSTONE; MODERATE YELLOWISH BROWN
01% POROSITY: VUGULAR, INTERCRYSTALLINE
GRAIN TYPE: CRYSTALS; 90% ALLOCHEMICAL CONSTITUENTS
GRAIN SIZE: COARSE
RANGE: CRYPTOCRYSTALLINE TO VERY COARSE; GOOD INDURATION
CEMENT TYPE(S): SPARRY CALCITE CEMENT
OTHER FEATURES: HIGH RECRYSTALLIZATION
Calcite crystals in precipitated matrix (crystals fused together); estimated depth

- 605.5- 606.4 WACKESTONE; VERY LIGHT ORANGE TO GRAYISH ORANGE
 05% POROSITY: VUGULAR, INTERGRANULAR
 GRAIN TYPE: CALCILUTITE, INTRACLASTS, CRYSTALS
 40% ALLOCHEMICAL CONSTITUENTS
 GRAIN SIZE: MICROCRYSTALLINE
 RANGE: CRYPTOCRYSTALLINE TO COARSE; MODERATE INDURATION
 CEMENT TYPE(S): CALCILUTITE MATRIX
 FOSSILS: FOSSIL MOLDS
 Calcite crystals in vugs and molds; estimated depth
- 606.4- 607 MUDSTONE; VERY LIGHT ORANGE
 <1% POROSITY: PIN POINT VUGS, INTERGRANULAR
 GRAIN TYPE: CALCILUTITE, INTRACLASTS
 03% ALLOCHEMICAL CONSTITUENTS
 GRAIN SIZE: MICROCRYSTALLINE
 RANGE: CRYPTOCRYSTALLINE TO MICROCRYSTALLINE
 GOOD INDURATION
 CEMENT TYPE(S): CALCILUTITE MATRIX
 Estimated depth
- 607 610 WACKESTONE; VERY LIGHT ORANGE TO GRAYISH ORANGE
 05% POROSITY: VUGULAR, INTERGRANULAR, MOLDIC
 GRAIN TYPE: CALCILUTITE, INTRACLASTS, CRYSTALS
 40% ALLOCHEMICAL CONSTITUENTS
 GRAIN SIZE: MICROCRYSTALLINE
 RANGE: CRYPTOCRYSTALLINE TO MEDIUM; MODERATE INDURATION
 CEMENT TYPE(S): CALCILUTITE MATRIX
 FOSSILS: FOSSIL MOLDS
 Varying porosity and induration; good permeability
- 610 611 WACKESTONE; VERY LIGHT ORANGE TO GRAYISH ORANGE
 03% POROSITY: VUGULAR, INTERGRANULAR, INTERCRYSTALLINE
 GRAIN TYPE: CRYSTALS, CALCILUTITE, INTRACLASTS
 30% ALLOCHEMICAL CONSTITUENTS
 GRAIN SIZE: MICROCRYSTALLINE
 RANGE: CRYPTOCRYSTALLINE TO MEDIUM; MODERATE INDURATION
 CEMENT TYPE(S): CALCILUTITE MATRIX, SPARRY CALCITE CEMENT
 OTHER FEATURES: MEDIUM RECRYSTALLIZATION
- 611.2 MUDSTONE; VERY LIGHT ORANGE TO GRAYISH BROWN
 <1% POROSITY: PIN POINT VUGS, INTERGRANULAR
 GRAIN TYPE: CALCILUTITE, INTRACLASTS, CRYSTALS
 03% ALLOCHEMICAL CONSTITUENTS
 GRAIN SIZE: MICROCRYSTALLINE
 RANGE: CRYPTOCRYSTALLINE TO MICROCRYSTALLINE
 GOOD INDURATION
 CEMENT TYPE(S): CALCILUTITE MATRIX

611.2- 613.5 MUDSTONE; GRAYISH ORANGE TO GRAYISH BROWN
08% POROSITY: VUGULAR, MOLDIC, INTERCRYSTALLINE
GRAIN TYPE: CRYSTALS, CALCILUTITE
03% ALLOCHEMICAL CONSTITUENTS
GRAIN SIZE: MICROCRYSTALLINE
RANGE: CRYPTOCRYSTALLINE TO MICROCRYSTALLINE
GOOD INDURATION
CEMENT TYPE(S): SPARRY CALCITE CEMENT

OTHER FEATURES: HIGH RECRYSTALLIZATION, DOLOMITIC

FOSSILS: FOSSIL MOLDS

Dictyoconus americanus molds

613.5- 614.8 WACKESTONE; VERY LIGHT ORANGE TO GRAYISH ORANGE
10% POROSITY: VUGULAR, MOLDIC
GRAIN TYPE: CALCILUTITE, INTRACLASTS, CRYSTALS
20% ALLOCHEMICAL CONSTITUENTS
GRAIN SIZE: MICROCRYSTALLINE
RANGE: CRYPTOCRYSTALLINE TO VERY FINE; GOOD INDURATION
CEMENT TYPE(S): CALCILUTITE MATRIX
OTHER FEATURES: LOW RECRYSTALLIZATION
FOSSILS: FOSSIL MOLDS
Large vugs and molds (>1/4" diam.)

614.8- 615 MUDSTONE; GRAYISH ORANGE TO GRAYISH BROWN
08% POROSITY: VUGULAR, MOLDIC, INTERCRYSTALLINE
GRAIN TYPE: CRYSTALS, CALCILUTITE
03% ALLOCHEMICAL CONSTITUENTS
GRAIN SIZE: MICROCRYSTALLINE
RANGE: CRYPTOCRYSTALLINE TO MICROCRYSTALLINE
GOOD INDURATION
CEMENT TYPE(S): SPARRY CALCITE CEMENT
OTHER FEATURES: HIGH RECRYSTALLIZATION, DOLOMITIC

FOSSILS: FOSSIL MOLDS
Increase in recrystalization with depth; estimated depth

615 - 616

PACKSTONE; VERY LIGHT ORANGE

10% POROSITY: VUGULAR, MOLDIC

GRAIN TYPE: INTRACLASTS, CALCILUTITE, CRYSTALS

60% ALLOCHEMICAL CONSTITUENTS

GRAIN SIZE: VERY FINE; RANGE: CRYPTOCRYSTALLINE TO MEDIUM

MODERATE INDURATION

CEMENT TYPE(S): CALCILUTITE MATRIX, SPARRY CALCITE CEMENT

ACCESSORY MINERALS: ORGANICS-02%

OTHER FEATURES: MEDIUM RECRYSTALLIZATION

FOSSILS: FOSSIL MOLDS

Good reaction to HCl and Aliz. Red; however, portions may
be Dolomitic; Porosity increases with depth

616 - 618.5 MUDSTONE; VERY LIGHT ORANGE TO GRAYISH ORANGE
20% POROSITY: PIN POINT VUGS, MOLDIC, INTERCRYSTALLINE
GRAIN TYPE: CRYSTALS, INTRACLASTS
05% ALLOCHEMICAL CONSTITUENTS
GRAIN SIZE: MICROCRYSTALLINE
RANGE: CRYPTOCRYSTALLINE TO VERY FINE; MODERATE INDURATION
CEMENT TYPE(S): CALCILUTITE MATRIX, SPARRY CALCITE CEMENT
OTHER FEATURES: HIGH RECRYSTALLIZATION
FOSSILS: FOSSIL MOLDS
Large subhedral to euhedral crystals; Increase in
recrystalized/precipitated matrix with depth

- 618.5- 620.6 WACKESTONE; VERY LIGHT ORANGE TO GRAYISH ORANGE
 10% POROSITY: VUGULAR, MOLDIC, INTERGRANULAR
 GRAIN TYPE: CALCILUTITE, INTRACLASTS, CRYSTALS
 35% ALLOCHEMICAL CONSTITUENTS
 GRAIN SIZE: MICROCRYSTALLINE
 RANGE: CRYPTOCRYSTALLINE TO COARSE; MODERATE INDURATION
 CEMENT TYPE(S): CALCILUTITE MATRIX
 OTHER FEATURES: LOW RECRYSTALLIZATION
 FOSSILS: FOSSIL MOLDS
 Layer of calcite crystals (subhedral to euhedral) (possibly a large cavity filled with crystals) at 620.0'
- 620.6- 621.5 PACKSTONE; VERY LIGHT ORANGE TO GRAYISH ORANGE
 05% POROSITY: VUGULAR, MOLDIC, INTERGRANULAR
 GRAIN TYPE: INTRACLASTS, CALCILUTITE, CRYSTALS
 60% ALLOCHEMICAL CONSTITUENTS
 GRAIN SIZE: VERY FINE; RANGE: CRYPTOCRYSTALLINE TO COARSE
 GOOD INDURATION
 CEMENT TYPE(S): CALCILUTITE MATRIX, SPARRY CALCITE CEMENT
 OTHER FEATURES: LOW RECRYSTALLIZATION
 FOSSILS: FOSSIL MOLDS, FOSSIL FRAGMENTS
 Very fine packstone; difficult to determine if VF or silt
 size as mode; Large euhedral crystals in vugs
- 621.5- 622 WACKESTONE; VERY LIGHT ORANGE TO GRAYISH ORANGE
 03% POROSITY: VUGULAR, MOLDIC, INTERGRANULAR
 GRAIN TYPE: CALCILUTITE, INTRACLASTS, CRYSTALS
 30% ALLOCHEMICAL CONSTITUENTS
 GRAIN SIZE: MICROCRYSTALLINE
 RANGE: CRYPTOCRYSTALLINE TO VERY FINE; GOOD INDURATION
 CEMENT TYPE(S): CALCILUTITE MATRIX
- 622 622.5 MUDSTONE; VERY LIGHT ORANGE
 01% POROSITY: INTERGRANULAR
 GRAIN TYPE: CALCILUTITE, INTRACLASTS
 03% ALLOCHEMICAL CONSTITUENTS
 GRAIN SIZE: MICROCRYSTALLINE
 RANGE: CRYPTOCRYSTALLINE TO MICROCRYSTALLINE
 GOOD INDURATION
 CEMENT TYPE(S): CALCILUTITE MATRIX
- 622.5- 623.4 WACKESTONE; VERY LIGHT ORANGE
 03% POROSITY: INTERGRANULAR, VUGULAR
 GRAIN TYPE: CALCILUTITE, INTRACLASTS
 40% ALLOCHEMICAL CONSTITUENTS
 GRAIN SIZE: MICROCRYSTALLINE
 RANGE: CRYPTOCRYSTALLINE TO MEDIUM; MODERATE INDURATION
 CEMENT TYPE(S): CALCILUTITE MATRIX
 Induration poor near end of interval
- 623.4- 624.4 WACKESTONE; VERY LIGHT ORANGE
 02% POROSITY: INTERGRANULAR, MOLDIC, VUGULAR
 GRAIN TYPE: CALCILUTITE, INTRACLASTS
 15% ALLOCHEMICAL CONSTITUENTS
 GRAIN SIZE: MICROCRYSTALLINE
 RANGE: CRYPTOCRYSTALLINE TO VERY FINE; GOOD INDURATION
 CEMENT TYPE(S): CALCILUTITE MATRIX, SPARRY CALCITE CEMENT
 OTHER FEATURES: LOW RECRYSTALLIZATION
 FOSSILS: FOSSIL MOLDS, WORM TRACES
 Increase in porosity with depth; Large clam cast and mold

at 624.0'

PACKSTONE; VERY LIGHT ORANGE TO GRAYISH BROWN
02% POROSITY: INTERGRANULAR, VUGULAR, INTERCRYSTALLINE
GRAIN TYPE: CRYSTALS, INTRACLASTS, CALCILUTITE
60% ALLOCHEMICAL CONSTITUENTS
GRAIN SIZE: COARSE
RANGE: CRYPTOCRYSTALLINE TO VERY COARSE

MODERATE INDURATION
CEMENT TYPE(S): CALCILUTITE MATRIX, SPARRY CALCITE CEMENT

ACCESSORY MINERALS: ORGANICS-02% OTHER FEATURES: LOW RECRYSTALLIZATION Large crystals in micritic matrix

625 - 626 MUDSTONE; VERY LIGHT ORANGE TO GRAYISH BROWN
02% POROSITY: VUGULAR, INTERCRYSTALLINE
GRAIN TYPE: CRYSTALS, CALCILUTITE
03% ALLOCHEMICAL CONSTITUENTS
GRAIN SIZE: MICROCRYSTALLINE
BANCE: CRYSTACCHYSTALLINE
BANCE: CRYSTACCHYSTALLINE
BANCE: CRYSTACH TO VERY FINE: COOR INDIV

RANGE: CRYPTOCRYSTALLINE TO VERY FINE; GOOD INDURATION

CEMENT TYPE(S): SPARRY CALCITE CEMENT

OTHER FEATURES: HIGH RECRYSTALLIZATION, DOLOMITIC

FOSSILS: FOSSIL MOLDS, FOSSIL FRAGMENTS

Gastropod casts; Recrystalized micrite with larger crystals

626 - 626.5 MUDSTONE; VERY LIGHT ORANGE

<1% POROSITY: INTERGRANULAR, PIN POINT VUGS

GRAIN TYPE: CALCILUTITE; 02% ALLOCHEMICAL CONSTITUENTS

GRAIN SIZE: MICROCRYSTALLINE

RANGE: CRYPTOCRYSTALLINE TO FINE; GOOD INDURATION

CEMENT TYPE(S): CALCILUTITE MATRIX OTHER FEATURES: LOW RECRYSTALLIZATION

626.5- 628 DOLOSTONE; VERY LIGHT ORANGE TO GRAYISH BROWN 02% POROSITY: VUGULAR, INTERCRYSTALLINE; 90-100% ALTERED ANHEDRAL

GRAIN SIZE: MICROCRYSTALLINE

RANGE: CRYPTOCRYSTALLINE TO MICROCRYSTALLINE

GOOD INDURATION

CEMENT TYPE(S): SPARRY CALCITE CEMENT

OTHER FEATURES: HIGH RECRYSTALLIZATION, CALCAREOUS

FOSSILS: FOSSIL MOLDS

Recrystalized micrite; Slow reaction to Aliz. Red; Matrix had a weak reaction to HCl; Gypsum infilling some vugs

628 - 628.3 PACKSTONE; GRAYISH ORANGE

02% POROSITY: VUGULAR, INTERGRANULAR, INTERCRYSTALLINE

GRAIN TYPE: CRYSTALS, CALCILUTITE, INTRACLASTS

70% ALLOCHEMICAL CONSTITUENTS

GRAIN SIZE: COARSE

RANGE: CRYPTOCRYSTALLINE TO VERY COARSE

MODERATE INDURATION

CEMENT TYPE(S): CALCILUTITE MATRIX, SPARRY CALCITE CEMENT

OTHER FEATURES: MEDIUM RECRYSTALLIZATION

FOSSILS: FOSSIL MOLDS

Large crystals in micritic matrix

628.3- 630.1 MUDSTONE; VERY LIGHT ORANGE TO GRAYISH ORANGE <1% POROSITY: PIN POINT VUGS, INTERGRANULAR GRAIN TYPE: CALCILUTITE, CRYSTALS, INTRACLASTS

08% ALLOCHEMICAL CONSTITUENTS

GRAIN SIZE: MICROCRYSTALLINE

RANGE: CRYPTOCRYSTALLINE TO MEDIUM; GOOD INDURATION

CEMENT TYPE(S): CALCILUTITE MATRIX

FOSSILS: FOSSIL MOLDS

Micrite with some large crystals; Large cavities (>1") at 629.9'; Large crystals at 630.0'

630.1- 631 WACKESTONE; VERY LIGHT ORANGE

08% POROSITY: VUGULAR, MOLDIC, INTERGRANULAR

GRAIN TYPE: CALCILUTITE, BIOGENIC, CRYSTALS

30% ALLOCHEMICAL CONSTITUENTS

GRAIN SIZE: MICROCRYSTALLINE

RANGE: CRYPTOCRYSTALLINE TO VERY COARSE

MODERATE INDURATION

CEMENT TYPE(S): CALCILUTITE MATRIX

FOSSILS: FOSSIL MOLDS

Also contains oolites, oolite casts, and large crystals

631 - 631.5 WACKESTONE; VERY LIGHT ORANGE TO GRAYISH ORANGE

03% POROSITY: VUGULAR, MOLDIC, INTERCRYSTALLINE

GRAIN TYPE: CRYSTALS, BIOGENIC, CALCILUTITE

30% ALLOCHEMICAL CONSTITUENTS

GRAIN SIZE: MICROCRYSTALLINE

RANGE: CRYPTOCRYSTALLINE TO VERY COARSE; GOOD INDURATION

CEMENT TYPE(S): CALCILUTITE MATRIX, SPARRY CALCITE CEMENT

ACCESSORY MINERALS: GYPSUM-01%

OTHER FEATURES: MEDIUM RECRYSTALLIZATION

FOSSILS: FOSSIL MOLDS

Increase in micrite with depth; Presence of gypsum crystals

631.5- 633 MUDSTONE; VERY LIGHT ORANGE

02% POROSITY: VUGULAR, MOLDIC, INTERCRYSTALLINE

GRAIN TYPE: CALCILUTITE, BIOGENIC, CRYSTALS

05% ALLOCHEMICAL CONSTITUENTS

GRAIN SIZE: MICROCRYSTALLINE

RANGE: CRYPTOCRYSTALLINE TO VERY FINE; GOOD INDURATION

CEMENT TYPE(S): CALCILUTITE MATRIX, SPARRY CALCITE CEMENT

ACCESSORY MINERALS: GYPSUM-03%

OTHER FEATURES: MEDIUM RECRYSTALLIZATION

FOSSILS: FOSSIL MOLDS

Gypsum infilled vugs/molds; Gastropod casts

633 - 634.6 WACKESTONE; VERY LIGHT ORANGE TO GRAYISH ORANGE

05% POROSITY: VUGULAR, MOLDIC, INTERGRANULAR GRAIN TYPE: CALCILUTITE, INTRACLASTS, CRYSTALS

35% ALLOCHEMICAL CONSTITUENTS

GRAIN SIZE: MICROCRYSTALLINE

RANGE: CRYPTOCRYSTALLINE TO MEDIUM; MODERATE INDURATION

CEMENT TYPE(S): CALCILUTITE MATRIX, SPARRY CALCITE CEMENT

OTHER FEATURES: LOW RECRYSTALLIZATION

FOSSILS: FOSSIL MOLDS

Some areas of recrystalization

634.6- 635.9 DOLOSTONE; VERY LIGHT ORANGE TO GRAYISH BROWN

02% POROSITY: VUGULAR, MOLDIC, INTERCRYSTALLINE

50-90% ALTERED; ANHEDRAL

GRAIN SIZE: CRYPTOCRYSTALLINE

RANGE: CRYPTOCRYSTALLINE TO MICROCRYSTALLINE

GOOD INDURATION

CEMENT TYPE(S): DOLOMITE CEMENT, SPARRY CALCITE CEMENT CALCILUTITE MATRIX
SEDIMENTARY STRUCTURES: MOTTLED
ACCESSORY MINERALS: CALCARENITE-30%, GYPSUM-10%
OTHER FEATURES: MEDIUM RECRYSTALLIZATION, CALCAREOUS
FOSSILS: FOSSIL MOLDS
Gypsum filled vugs, molds, and fractures; Mottled texture

635.9- 637.1 MUDSTONE; VERY LIGHT ORANGE TO GRAYISH BROWN
01% POROSITY: VUGULAR, MOLDIC, INTERCRYSTALLINE
GRAIN TYPE: CRYSTALS, CALCILUTITE
02% ALLOCHEMICAL CONSTITUENTS
GRAIN SIZE: CRYPTOCRYSTALLINE
RANGE: CRYPTOCRYSTALLINE TO MICROCRYSTALLINE
GOOD INDURATION
CEMENT TYPE(S): DOLOMITE CEMENT, SPARRY CALCITE CEMENT
ACCESSORY MINERALS: DOLOMITE-30%, GYPSUM-10%
OTHER FEATURES: HIGH RECRYSTALLIZATION, DOLOMITIC
FOSSILS: FOSSIL MOLDS
Gypsum filled vugs, molds, and fractures; Mottled with
Dolomite and Gypsum

with Dolomitic LS and Gypsum

637.1- 637.8 DOLOSTONE; GRAYISH ORANGE
10% POROSITY: VUGULAR, MOLDIC, INTERCRYSTALLINE
50-90% ALTERED; ANHEDRAL
GRAIN SIZE: CRYPTOCRYSTALLINE
RANGE: CRYPTOCRYSTALLINE TO MICROCRYSTALLINE
GOOD INDURATION
CEMENT TYPE(S): DOLOMITE CEMENT, SPARRY CALCITE CEMENT
OTHER FEATURES: HIGH RECRYSTALLIZATION, CALCAREOUS
FOSSILS: FOSSIL MOLDS

637.8- 638.1 CHERT; GRAYISH BROWN
01% POROSITY: MOLDIC, LOW PERMEABILITY; GOOD INDURATION
CEMENT TYPE(S): SILICIC CEMENT, CHALCEDONY CEMENT
ACCESSORY MINERALS: GYPSUM-15%
OTHER FEATURES: DOLOMITIC
FOSSILS: FOSSIL MOLDS

638.1- 638.9 DOLOSTONE; GRAYISH ORANGE TO GRAYISH BROWN
01% POROSITY: MOLDIC, INTERCRYSTALLINE, LOW PERMEABILITY
50-90% ALTERED; ANHEDRAL
GRAIN SIZE: CRYPTOCRYSTALLINE
RANGE: CRYPTOCRYSTALLINE TO MICROCRYSTALLINE
GOOD INDURATION
CEMENT TYPE(S): DOLOMITE CEMENT, SPARRY CALCITE CEMENT
GYPSUM CEMENT
SEDIMENTARY STRUCTURES: MOTTLED
ACCESSORY MINERALS: GYPSUM-08%
OTHER FEATURES: CALCAREOUS
FOSSILS: FOSSIL MOLDS
Gypsum filled vugs and molds

638.9- 640.6 DOLOSTONE; GRAYISH ORANGE
10% POROSITY: MOLDIC, VUGULAR, INTERCRYSTALLINE
50-90% ALTERED; ANHEDRAL
GRAIN SIZE: VERY FINE; RANGE: CRYPTOCRYSTALLINE TO FINE
GOOD INDURATION
CEMENT TYPE(S): DOLOMITE CEMENT, GYPSUM CEMENT

SPARRY CALCITE CEMENT

ACCESSORY MINERALS: GYPSUM-05%

OTHER FEATURES: CALCAREOUS

FOSSILS: FOSSIL MOLDS

Gypsum filled vugs and molds; Euhedral calcite crystals in vugs and molds $\,$

640.6- 643 DOLOSTONE; VERY LIGHT ORANGE

05% POROSITY: MOLDIC, VUGULAR, INTERCRYSTALLINE

50-90% ALTERED; ANHEDRAL

GRAIN SIZE: CRYPTOCRYSTALLINE

RANGE: CRYPTOCRYSTALLINE TO VERY FINE; GOOD INDURATION

CEMENT TYPE(S): DOLOMITE CEMENT, GYPSUM CEMENT

SPARRY CALCITE CEMENT

ACCESSORY MINERALS: GYPSUM-02%

OTHER FEATURES: CALCAREOUS

FOSSILS: FOSSIL MOLDS

Weak reaction to HCl (but moderate reaction to Aliz. Red)

643 - 643.9 MUDSTONE; VERY LIGHT ORANGE TO GRAYISH ORANGE

05% POROSITY: MOLDIC, VUGULAR

GRAIN TYPE: CRYSTALS, INTRACLASTS

03% ALLOCHEMICAL CONSTITUENTS

GRAIN SIZE: MICROCRYSTALLINE

RANGE: CRYPTOCRYSTALLINE TO MICROCRYSTALLINE

GOOD INDURATION

CEMENT TYPE(S): SPARRY CALCITE CEMENT, DOLOMITE CEMENT

ACCESSORY MINERALS: GYPSUM-10%

OTHER FEATURES: DOLOMITIC, HIGH RECRYSTALLIZATION

FOSSILS: FOSSIL MOLDS

Gypsum filed vugs and molds (~65%)

643.9- 644.3 MUDSTONE; VERY LIGHT ORANGE TO GRAYISH BROWN

<1% POROSITY: PIN POINT VUGS, INTERGRANULAR

GRAIN TYPE: CALCILUTITE, INTRACLASTS

03% ALLOCHEMICAL CONSTITUENTS

GRAIN SIZE: MICROCRYSTALLINE

RANGE: CRYPTOCRYSTALLINE TO MICROCRYSTALLINE

GOOD INDURATION

CEMENT TYPE(S): CALCILUTITE MATRIX

644.3- 647.7 MUDSTONE; VERY LIGHT ORANGE

<1% POROSITY: INTERGRANULAR, PIN POINT VUGS

GRAIN TYPE: CALCILUTITE; 03% ALLOCHEMICAL CONSTITUENTS

GRAIN SIZE: MICROCRYSTALLINE

RANGE: CRYPTOCRYSTALLINE TO MICROCRYSTALLINE

GOOD INDURATION

CEMENT TYPE(S): CALCILUTITE MATRIX

FOSSILS: FOSSIL MOLDS

Large nodules of gypsum; Layer of organic clays and peat at 647.8'

647.7- 648.7 WACKESTONE; GRAYISH ORANGE TO GRAYISH BROWN

05% POROSITY: VUGULAR, MOLDIC, INTERGRANULAR

GRAIN TYPE: CALCILUTITE, INTRACLASTS

15% ALLOCHEMICAL CONSTITUENTS

GRAIN SIZE: MICROCRYSTALLINE

RANGE: CRYPTOCRYSTALLINE TO VERY FINE; GOOD INDURATION

CEMENT TYPE(S): CALCILUTITE MATRIX, CLAY MATRIX

ACCESSORY MINERALS: GYPSUM-03%

OTHER FEATURES: DOLOMITIC FOSSILS: FOSSIL MOLDS

648.7- 651.6 MUDSTONE; VERY LIGHT ORANGE

01% POROSITY: VUGULAR, MOLDIC, INTERGRANULAR

GRAIN TYPE: CALCILUTITE, INTRACLASTS

05% ALLOCHEMICAL CONSTITUENTS GRAIN SIZE: MICROCRYSTALLINE

RANGE: CRYPTOCRYSTALLINE TO VERY FINE; GOOD INDURATION

CEMENT TYPE(S): CALCILUTITE MATRIX SEDIMENTARY STRUCTURES: MOTTLED ACCESSORY MINERALS: GYPSUM-03%

OTHER FEATURES: MEDIUM RECRYSTALLIZATION

FOSSILS: FOSSIL MOLDS

Large nodules of gypsum and infillled vugs/molds; less gypsum after 650.0'; Areas of recrystalization from 648.7 -

649.2 & 650.0 - 650.5

651.6- 651.9 WACKESTONE; VERY LIGHT ORANGE

02% POROSITY: PIN POINT VUGS, INTERGRANULAR GRAIN TYPE: CALCILUTITE, INTRACLASTS, CRYSTALS

35% ALLOCHEMICAL CONSTITUENTS

Increase in dolomite with depth

GRAIN SIZE: MICROCRYSTALLINE
RANGE: CRYPTOCRYSTALLINE TO FINE; GOOD INDURATION

CEMENT TYPE(S): CALCILUTITE MATRIX, CLAY MATRIX

OTHER FEATURES: DOLOMITIC

651.9- 652.3 CHERT; VERY LIGHT ORANGE TO GRAYISH ORANGE
05% POROSITY: MOLDIC, INTERCRYSTALLINE; GOOD INDURATION
CEMENT TYPE(S): CALCILUTITE MATRIX, DOLOMITE CEMENT
OTHER FEATURES: HIGH RECRYSTALLIZATION, DOLOMITIC
FOSSILS: FOSSIL MOLDS

652.3- 653.7 DOLOSTONE; VERY LIGHT ORANGE TO GRAYISH ORANGE
03% POROSITY: MOLDIC, INTERCRYSTALLINE, LOW PERMEABILITY
90-100% ALTERED; ANHEDRAL
GRAIN SIZE: MICROCRYSTALLINE
RANGE: CRYPTOCRYSTALLINE TO MICROCRYSTALLINE
GOOD INDURATION

CEMENT TYPE (S): DOLOMITE CEMENT, SPARRY CALCITE CEMENT

653.8- 654.6 WACKESTONE; VERY LIGHT ORANGE TO GRAYISH ORANGE
02% POROSITY: VUGULAR, MOLDIC, INTERGRANULAR
GRAIN TYPE: CALCILUTITE, CRYSTALS, INTRACLASTS
30% ALLOCHEMICAL CONSTITUENTS
GRAIN SIZE: MICROCRYSTALLINE
RANGE: CRYPTOCRYSTALLINE TO COARSE; GOOD INDURATION
CEMENT TYPE(S): CALCILUTITE MATRIX, DOLOMITE CEMENT

SPARRY CALCITE CEMENT
OTHER FEATURES: DOLOMITIC
FOSSILS: FOSSIL MOLDS
Large molds/cavities (>1" long); Clay layer at 654.0'

654.6- 656.5 MUDSTONE; VERY LIGHT ORANGE TO DARK YELLOWISH BROWN 01% POROSITY: PIN POINT VUGS, INTERGRANULAR GRAIN TYPE: CALCILUTITE, INTRACLASTS 05% ALLOCHEMICAL CONSTITUENTS GRAIN SIZE: MICROCRYSTALLINE RANGE: CRYPTOCRYSTALLINE TO MEDIUM; MODERATE INDURATION CEMENT TYPE(S): CALCILUTITE MATRIX SEDIMENTARY STRUCTURES: MOTTLED ACCESSORY MINERALS: ORGANICS-05% Organic layer at 654.8' and 655.7'; Slight increase in porosity near end of interval

- 656.5- 656.9 ANHYDRITE; YELLOWISH GRAY TO VERY LIGHT ORANGE <1% POROSITY: INTERCRYSTALLINE; GOOD INDURATION CEMENT TYPE(S): ANHYDRITE CEMENT
- 656.9- 657.6 DOLOSTONE; GRAYISH BROWN TO DARK YELLOWISH BROWN
 03% POROSITY: PIN POINT VUGS, INTERCRYSTALLINE
 LOW PERMEABILITY; 90-100% ALTERED; ANHEDRAL
 GRAIN SIZE: CRYPTOCRYSTALLINE
 RANGE: CRYPTOCRYSTALLINE TO MICROCRYSTALLINE
 GOOD INDURATION
 CEMENT TYPE(S): DOLOMITE CEMENT
 OTHER FEATURES: CALCAREOUS
 Top 1/2": porosity <1%; Organic layer at 657.6'
- 657.6- 660 SILT; MODERATE YELLOWISH BROWN TO DARK YELLOWISH BROWN 01% POROSITY: INTERGRANULAR, INTERCRYSTALLINE GOOD INDURATION
 CEMENT TYPE(S): ORGANIC MATRIX, IRON CEMENT CALCILUTITE MATRIX
 ACCESSORY MINERALS: ORGANICS-30%
 OTHER FEATURES: DOLOMITIC, CALCAREOUS Some reaction to HCl and Aliz. Red
- 660 662.2 MUDSTONE; GRAYISH BROWN TO DARK YELLOWISH BROWN
 01% POROSITY: INTERGRANULAR, INTERCRYSTALLINE
 GRAIN TYPE: CALCILUTITE, INTRACLASTS
 05% ALLOCHEMICAL CONSTITUENTS
 GRAIN SIZE: MICROCRYSTALLINE
 RANGE: CRYPTOCRYSTALLINE TO VERY FINE; GOOD INDURATION
 CEMENT TYPE(S): ORGANIC MATRIX, IRON CEMENT
 CALCILUTITE MATRIX
 ACCESSORY MINERALS: ORGANICS-30%
 OTHER FEATURES: DOLOMITIC
 Nodules of lighter colored wackestone
- 662.2- 663.9 DOLOSTONE; GRAYISH BROWN
 <1% POROSITY: INTERCRYSTALLINE; 90-100% ALTERED; ANHEDRAL
 GRAIN SIZE: MICROCRYSTALLINE
 RANGE: CRYPTOCRYSTALLINE TO MICROCRYSTALLINE
 GOOD INDURATION
 CEMENT TYPE(S): DOLOMITE CEMENT, ORGANIC MATRIX
 SEDIMENTARY STRUCTURES: INTERBEDDED
 ACCESSORY MINERALS: ORGANICS-10%

OTHER FEATURES: CALCAREOUS Brecciated darker fragments of organics/clays in matrix Interbedded with darker colored mudtone/silt; Contians nodules of gypsum/anhydrite at 662.8'

- 663.9- 665.9 SILT; GRAYISH BROWN TO DARK YELLOWISH BROWN
 10% POROSITY: INTERGRANULAR, INTERCRYSTALLINE
 GOOD INDURATION
 CEMENT TYPE(S): CLAY MATRIX, ORGANIC MATRIX, IRON CEMENT
 SEDIMENTARY STRUCTURES: INTERBEDDED
 ACCESSORY MINERALS: CLAY-25%, LIMONITE-25%
 CALCARENITE-02%
 Interbedded with organic clays; Contains flecks of
 carbonate material (and areas of wackstone); Difficult to
 determine if silt is quartz or dolomite, or whether there
 is a percentage of both.
- 665.9- 667.4 SILT-SIZE DOLOMITE; GRAYISH BROWN
 10% POROSITY: INTERGRANULAR, INTERCRYSTALLINE
 GOOD INDURATION
 CEMENT TYPE(S): CLAY MATRIX, ORGANIC MATRIX, IRON CEMENT
 ACCESSORY MINERALS: CLAY-20%, LIMONITE-15%
 CALCARENITE-05%
 Similar to above but lighter in color and more carbonates
 More homogeneous
- 667.4- 670.7 SILT-SIZE DOLOMITE; DARK YELLOWISH ORANGE TO MODERATE YELLOWI 05% POROSITY: INTERGRANULAR, INTERCRYSTALLINE GOOD INDURATION

 CEMENT TYPE(S): CLAY MATRIX, ORGANIC MATRIX

 DOLOMITE CEMENT

 ACCESSORY MINERALS: CLAY-20%, LIMONITE-05%, IRON STAIN-03%

 Increased iron content; From 670.3-670.6': Large anhydrite nodules (1/2"-3.5" in diam.)
- 670.7- 671.9 WACKESTONE; GRAYISH BROWN TO MODERATE YELLOWISH BROWN 01% POROSITY: VUGULAR, INTERCRYSTALLINE, MOLDIC GRAIN TYPE: CRYSTALS, INTRACLASTS, CALCILUTITE 15% ALLOCHEMICAL CONSTITUENTS GRAIN SIZE: MICROCRYSTALLINE RANGE: CRYPTOCRYSTALLINE TO FINE; GOOD INDURATION CEMENT TYPE(S): SPARRY CALCITE CEMENT, GYPSUM CEMENT ACCESSORY MINERALS: GYPSUM-08% OTHER FEATURES: HIGH RECRYSTALLIZATION, DOLOMITIC FOSSILS: FOSSIL MOLDS Gypsum filled vugs, molds, and fractures
- 671.9- 675

 SILT-SIZE DOLOMITE; GRAYISH ORANGE TO MODERATE YELLOWISH BROW 01% POROSITY: VUGULAR, INTERGRANULAR, INTERCRYSTALLINE GOOD INDURATION
 CEMENT TYPE(S): CLAY MATRIX, ORGANIC MATRIX
 DOLOMITE CEMENT
 SEDIMENTARY STRUCTURES: INTERBEDDED
 ACCESSORY MINERALS: GYPSUM-15%, DOLOMITE-30%
 OTHER FEATURES: MEDIUM RECRYSTALLIZATION
 Interbedded with dolomite; Large nodule of gypsum/anhydrite from 672.0-672.3'; Gypsum filled fractures and vugs
- 675 675.5 ANHYDRITE; WHITE TO LIGHT GRAY
 POROSITY: NOT OBSERVED, LOW PERMEABILITY; GOOD INDURATION

CEMENT TYPE(S): ANHYDRITE CEMENT, GYPSUM CEMENT Contains healed fractures

- 675.5- 680 SILT-SIZE DOLOMITE; GRAYISH BROWN TO MODERATE YELLOWISH BROWN 01% POROSITY: VUGULAR, INTERGRANULAR, INTERCRYSTALLINE GOOD INDURATION

 CEMENT TYPE(S): CLAY MATRIX, ORGANIC MATRIX

 DOLOMITE CEMENT

 ACCESSORY MINERALS: ORGANICS-10%, GYPSUM-05%

 LIMESTONE-30%

 OTHER FEATURES: MEDIUM RECRYSTALLIZATION

 Interbedded with dolomitic wackestone, dolomite, and organic clays; Contains flecks of organics
- 682.1 MUDSTONE; GRAYISH BROWN TO DARK YELLOWISH BROWN
 01% POROSITY: VUGULAR, INTERGRANULAR
 GRAIN TYPE: INTRACLASTS, CALCILUTITE, CRYSTALS
 08% ALLOCHEMICAL CONSTITUENTS
 GRAIN SIZE: MICROCRYSTALLINE
 RANGE: CRYPTOCRYSTALLINE TO FINE; GOOD INDURATION
 CEMENT TYPE(S): CALCILUTITE MATRIX, ORGANIC MATRIX
 GYPSUM CEMENT
 SEDIMENTARY STRUCTURES: INTERBEDDED
 ACCESSORY MINERALS: SILT-10%, ORGANICS-25%, GYPSUM-15%
 OTHER FEATURES: DOLOMITIC
 Interbedded with layers of organics; Large gypsum filled
 fractures; Large nodules from 686.8-681.0' & 681.2-681.5'
- MUDSTONE; GRAYISH BROWN

 01% POROSITY: INTERGRANULAR

 GRAIN TYPE: INTRACLASTS, CALCILUTITE, CRYSTALS

 03% ALLOCHEMICAL CONSTITUENTS

 GRAIN SIZE: MICROCRYSTALLINE

 RANGE: CRYPTOCRYSTALLINE TO FINE; GOOD INDURATION

 CEMENT TYPE(S): CALCILUTITE MATRIX, CLAY MATRIX

 ORGANIC MATRIX

 SEDIMENTARY STRUCTURES: INTERBEDDED, MOTTLED

 OTHER FEATURES: LOW RECRYSTALLIZATION, DOLOMITIC

 Good reaction to HCl and Aliz. Red; Interbedded and mottled with organics/clays; Gypsum filled cavity at 683.0'
- 688.7 SILT; GRAYISH BROWN TO DARK YELLOWISH ORANGE
 01% POROSITY: INTERGRANULAR; GOOD INDURATION
 CEMENT TYPE(S): CALCILUTITE MATRIX, ORGANIC MATRIX
 DOLOMITE CEMENT
 SEDIMENTARY STRUCTURES: INTERBEDDED
 ACCESSORY MINERALS: CLAY-10%, ORGANICS-10%, LIMESTONE-20%
 GYPSUM-03%
 Interbedded with dolomitic wackestone/mudstone and organics
- MUDSTONE; GRAYISH BROWN TO DARK YELLOWISH BROWN
 05% POROSITY: VUGULAR, INTERCRYSTALLINE, INTERGRANULAR
 GRAIN TYPE: CRYSTALS, INTRACLASTS
 03% ALLOCHEMICAL CONSTITUENTS
 GRAIN SIZE: MICROCRYSTALLINE
 RANGE: CRYPTOCRYSTALLINE TO VERY FINE; GOOD INDURATION
 CEMENT TYPE(S): CALCILUTITE MATRIX, GYPSUM CEMENT
 ORGANIC MATRIX
 ACCESSORY MINERALS: GYPSUM-03%, ORGANICS-05%
 Recrystalized; interbedded with organics; Gypsum filled

fractures and vugs

- 690 690.1 GYPSUM; WHITE TO YELLOWISH GRAY
 POROSITY: NOT OBSERVED, LOW PERMEABILITY; GOOD INDURATION
 CEMENT TYPE(S): GYPSUM CEMENT, ANHYDRITE CEMENT
- 690.1- 691.7 SILT-SIZE DOLOMITE; MODERATE YELLOWISH BROWN TO DARK YELLOWIS
 08% POROSITY: VUGULAR, MOLDIC, INTERCRYSTALLINE
 GOOD INDURATION
 CEMENT TYPE(S): DOLOMITE CEMENT, SPARRY CALCITE CEMENT
 GYPSUM CEMENT
 ACCESSORY MINERALS: CALCILUTITE-05%, GYPSUM-10%
 FOSSILS: FOSSIL MOLDS
- 691.7- 693 SILT-SIZE DOLOMITE; LIGHT GRAY TO DARK YELLOWISH ORANGE
 <1% POROSITY: PIN POINT VUGS, INTERCRYSTALLINE
 GOOD INDURATION
 CEMENT TYPE(S): DOLOMITE CEMENT, SPARRY CALCITE CEMENT
 GYPSUM CEMENT
 ACCESSORY MINERALS: LIMESTONE-30%, GYPSUM-10%
 OTHER FEATURES: CALCAREOUS

Gypsum filled vugs, molds, and fractures

FOSSILS: FOSSIL MOLDS
Large brecciated fragments of Dolomitic LS in Dolosilt
matrix; Gypsum filled molds and fractures

- 696.5 DOLOSTONE; DARK YELLOWISH ORANGE TO MODERATE YELLOWISH BROWN 08% POROSITY: VUGULAR, MOLDIC, INTERCRYSTALLINE 90-100% ALTERED; ANHEDRAL GRAIN SIZE: MICROCRYSTALLINE RANGE: CRYPTOCRYSTALLINE TO MICROCRYSTALLINE GOOD INDURATION CEMENT TYPE(S): DOLOMITE CEMENT, SPARRY CALCITE CEMENT GYPSUM CEMENT ACCESSORY MINERALS: GYPSUM-20%, LIMESTONE-05% OTHER FEATURES: CALCAREOUS FOSSILS: FOSSIL MOLDS
- 696.5- 697 ANHYDRITE; VERY LIGHT ORANGE TO GRAYISH BROWN POROSITY: NOT OBSERVED, LOW PERMEABILITY; GOOD INDURATION CEMENT TYPE(S): GYPSUM CEMENT, ANHYDRITE CEMENT
- 697 697.3 SILT-SIZE DOLOMITE; DARK YELLOWISH ORANGE
 01% POROSITY: VUGULAR, PIN POINT VUGS, INTERGRANULAR
 GOOD INDURATION
 CEMENT TYPE(S): DOLOMITE CEMENT, CALCILUTITE MATRIX
 ACCESSORY MINERALS: GYPSUM-01%, LIMESTONE-01%
 OTHER FEATURES: CALCAREOUS
 FOSSILS: FOSSIL MOLDS
 Weak reaction to HCl and Aliz. Red

Gypsum filled fractures and molds

697.3- 699.2 DOLOSTONE; MODERATE YELLOWISH BROWN
01% POROSITY: VUGULAR, PIN POINT VUGS, INTERCRYSTALLINE
50-90% ALTERED; SUBHEDRAL
GRAIN SIZE: MICROCRYSTALLINE
RANGE: CRYPTOCRYSTALLINE TO MICROCRYSTALLINE
GOOD INDURATION
CEMENT TYPE(S): DOLOMITE CEMENT, GYPSUM CEMENT
CALCILUTITE MATRIX

SEDIMENTARY STRUCTURES: MOTTLED
ACCESSORY MINERALS: GYPSUM-08%, LIMESTONE-02%
OTHER FEATURES: CALCAREOUS
Mottled with less porous Dolosilt; Large fractures and nodules infilled with gypsum/anhydrite

- 699.2- 699.5 ANHYDRITE; VERY LIGHT ORANGE TO GRAYISH BROWN POROSITY: NOT OBSERVED, LOW PERMEABILITY
- 699.5- 700.8 DOLOSTONE; GRAYISH BROWN TO DARK YELLOWISH ORANGE
 05% POROSITY: VUGULAR, MOLDIC, INTERCRYSTALLINE
 50-90% ALTERED; SUBHEDRAL
 GRAIN SIZE: MICROCRYSTALLINE
 RANGE: CRYPTOCRYSTALLINE TO MICROCRYSTALLINE
 GOOD INDURATION
 CEMENT TYPE(S): DOLOMITE CEMENT, GYPSUM CEMENT
 CALCILUTITE MATRIX
 ACCESSORY MINERALS: GYPSUM-03%, LIMESTONE-02%
 OTHER FEATURES: CALCAREOUS
 FOSSILS: FOSSIL MOLDS
 Porosity varies as well as the amount of reworked dolosilt
 Gypsum filled molds, vugs, and fractures; Brecciated LS
 fragments at 700.7'
- 700.8- 703.6 ANHYDRITE; WHITE TO MODERATE GRAY POROSITY: NOT OBSERVED, LOW PERMEABILITY
- 703.6- 704.3 DOLOSTONE; DARK YELLOWISH ORANGE TO MODERATE YELLOWISH BROWN 02% POROSITY: PIN POINT VUGS, INTERCRYSTALLINE 50-90% ALTERED; SUBHEDRAL GRAIN SIZE: MICROCRYSTALLINE RANGE: CRYPTOCRYSTALLINE TO MICROCRYSTALLINE GOOD INDURATION CEMENT TYPE(S): DOLOMITE CEMENT
- 704.3- 705 DOLOSTONE; VERY LIGHT GRAY TO MODERATE LIGHT GRAY
 <1% POROSITY: INTERCRYSTALLINE, LOW PERMEABILITY
 90-100% ALTERED; ANHEDRAL
 GRAIN SIZE: CRYPTOCRYSTALLINE
 RANGE: CRYPTOCRYSTALLINE TO CRYPTOCRYSTALLINE
 GOOD INDURATION
 CEMENT TYPE(S): DOLOMITE CEMENT, SILICIC CEMENT
 Slightly silicified with nodules of porous unsilicified dolomite.
- 705 706.7 SILT-SIZE DOLOMITE; DARK YELLOWISH ORANGE TO MODERATE YELLOWI 02% POROSITY: VUGULAR, PIN POINT VUGS, INTERCRYSTALLINE GOOD INDURATION

 CEMENT TYPE(S): DOLOMITE CEMENT

 Varied amounts of reworked Dolosilt and variable porosity
- 706.7- 707 DOLOSTONE; VERY LIGHT GRAY TO MODERATE LIGHT GRAY
 <1% POROSITY: INTERCRYSTALLINE, LOW PERMEABILITY
 90-100% ALTERED; ANHEDRAL
 GRAIN SIZE: CRYPTOCRYSTALLINE
 RANGE: CRYPTOCRYSTALLINE TO CRYPTOCRYSTALLINE
 GOOD INDURATION
 CEMENT TYPE(S): DOLOMITE CEMENT, SILICIC CEMENT
 Slightly silicified

707 - 707.7 DOLOSTONE; LIGHT GRAY TO MODERATE YELLOWISH BROWN 05% POROSITY: VUGULAR, MOLDIC, INTERCRYSTALLINE 50-90% ALTERED; SUBHEDRAL GRAIN SIZE: MICROCRYSTALLINE RANGE: CRYPTOCRYSTALLINE TO MICROCRYSTALLINE GOOD INDURATION CEMENT TYPE(S): DOLOMITE CEMENT, GYPSUM CEMENT CALCILUTITE MATRIX ACCESSORY MINERALS: GYPSUM-03%, LIMESTONE-02% OTHER FEATURES: CALCAREOUS

707.7- 708 DOLOSTONE; DARK YELLOWISH ORANGE TO MODERATE YELLOWISH BROWN 02% POROSITY: PIN POINT VUGS, INTERCRYSTALLINE 50-90% ALTERED; SUBHEDRAL GRAIN SIZE: MICROCRYSTALLINE RANGE: CRYPTOCRYSTALLINE TO MICROCRYSTALLINE GOOD INDURATION

CEMENT TYPE(S): DOLOMITE CEMENT OTHER FEATURES: CALCAREOUS

FOSSILS: FOSSIL MOLDS

708 - 710 DOLOSTONE; MODERATE LIGHT GRAY TO MODERATE YELLOWISH BROWN 05% POROSITY: VUGULAR, MOLDIC, INTERCRYSTALLINE 50-90% ALTERED; SUBHEDRAL GRAIN SIZE: MICROCRYSTALLINE RANGE: CRYPTOCRYSTALLINE TO MICROCRYSTALLINE GOOD INDURATION CEMENT TYPE(S): DOLOMITE CEMENT, GYPSUM CEMENT SILICIC CEMENT ACCESSORY MINERALS: GYPSUM-15% FOSSILS: FOSSIL MOLDS

Areas of silicification at 708.4'; Gypsum filled vugs and molds, plus nodules; Brecciated LS fragments at 710.0'

710 - 711.8 MUDSTONE; GRAYISH ORANGE TO MODERATE LIGHT GRAY

03% POROSITY: VUGULAR, MOLDIC, INTERGRANULAR
GRAIN TYPE: INTRACLASTS, CALCILUTITE, CRYSTALS
03% ALLOCHEMICAL CONSTITUENTS
GRAIN SIZE: MICROCRYSTALLINE
RANGE: CRYPTOCRYSTALLINE TO MICROCRYSTALLINE
GOOD INDURATION
CEMENT TYPE(S): CALCILUTITE MATRIX, DOLOMITE CEMENT
GYPSUM CEMENT
ACCESSORY MINERALS: GYPSUM-10%
OTHER FEATURES: DOLOMITIC, MEDIUM RECRYSTALLIZATION
FOSSILS: FOSSIL MOLDS
Gypsum filled vugs and molds

711.8- 713.8 MUDSTONE; GRAYISH ORANGE TO MODERATE LIGHT GRAY
10% POROSITY: VUGULAR, MOLDIC, INTERGRANULAR
GRAIN TYPE: INTRACLASTS, CALCILUTITE, CRYSTALS
03% ALLOCHEMICAL CONSTITUENTS
GRAIN SIZE: MICROCRYSTALLINE
RANGE: CRYPTOCRYSTALLINE TO MICROCRYSTALLINE
GOOD INDURATION
CEMENT TYPE(S): CALCILUTITE MATRIX, DOLOMITE CEMENT
GYPSUM CEMENT
ACCESSORY MINERALS: GYPSUM-20%
OTHER FEATURES: DOLOMITIC, MEDIUM RECRYSTALLIZATION
FOSSILS: FOSSIL MOLDS

Gypsum filled vugs and molds

713.8- 714.7 MUDSTONE; VERY LIGHT ORANGE TO GRAYISH BROWN
01% POROSITY: INTERCRYSTALLINE, MOLDIC
GRAIN TYPE: CRYSTALS, CALCILUTITE
GRAIN SIZE: CRYPTOCRYSTALLINE
RANGE: CRYPTOCRYSTALLINE TO MICROCRYSTALLINE
GOOD INDURATION
CEMENT TYPE(S): SPARRY CALCITE CEMENT, DOLOMITE CEMENT
GYPSUM CEMENT
ACCESSORY MINERALS: GYPSUM-02%
OTHER FEATURES: HIGH RECRYSTALLIZATION, DOLOMITIC
FOSSILS: FOSSIL MOLDS
Recrystalized

- 714.7- 715.3 ANHYDRITE; VERY LIGHT ORANGE TO MODERATE YELLOWISH BROWN POROSITY: NOT OBSERVED, LOW PERMEABILITY; GOOD INDURATION CEMENT TYPE(S): ANHYDRITE CEMENT, GYPSUM CEMENT ACCESSORY MINERALS: LIMESTONE-05%
- 715.3- 719.3 MUDSTONE; GRAYISH ORANGE TO GRAYISH BROWN
 05% POROSITY: VUGULAR, MOLDIC, INTERGRANULAR
 GRAIN TYPE: CRYSTALS, INTRACLASTS, CALCILUTITE
 03% ALLOCHEMICAL CONSTITUENTS
 GRAIN SIZE: MICROCRYSTALLINE
 RANGE: CRYPTOCRYSTALLINE TO MICROCRYSTALLINE
 GOOD INDURATION
 CEMENT TYPE(S): CALCILUTITE MATRIX, DOLOMITE CEMENT
 GYPSUM CEMENT
 ACCESSORY MINERALS: GYPSUM-15%
 OTHER FEATURES: DOLOMITIC, MEDIUM RECRYSTALLIZATION
 FOSSILS: FOSSIL MOLDS, FOSSIL FRAGMENTS
 Gypsum filled molds and vugs, plus large nodules (>1"
 diam.); Fossils present not recrystalized or dolomatized
 Porosity and recrystalization vary.
- 719.3- 720 MUDSTONE; VERY LIGHT ORANGE TO GRAYISH ORANGE
 <1% POROSITY: PIN POINT VUGS, INTERCRYSTALLINE
 GRAIN TYPE: CRYSTALS; 05% ALLOCHEMICAL CONSTITUENTS
 GRAIN SIZE: MICROCRYSTALLINE
 RANGE: CRYPTOCRYSTALLINE TO VERY FINE; GOOD INDURATION
 CEMENT TYPE(S): SPARRY CALCITE CEMENT, DOLOMITE CEMENT
 GYPSUM CEMENT
 ACCESSORY MINERALS: GYPSUM-20%
 OTHER FEATURES: HIGH RECRYSTALLIZATION, DOLOMITIC
 Recrystalized dolomitic LS; Gypsum filled fractures and
 nodules</pre>
- 720 720.8 ANHYDRITE; WHITE TO GRAYISH BROWN
 <1% POROSITY: FRACTURE, INTERCRYSTALLINE; GOOD INDURATION
 CEMENT TYPE(S): ANHYDRITE CEMENT, GYPSUM CEMENT
 ACCESSORY MINERALS: LIMESTONE-20%, DOLOMITE-05%
 Large fragments of recrystalized LS and DS in gypsum/
 anhydrite matrix
- 720.8- 721.4 MUDSTONE; VERY LIGHT ORANGE TO GRAYISH ORANGE
 01% POROSITY: VUGULAR, MOLDIC, INTERCRYSTALLINE
 GRAIN TYPE: CRYSTALS; 03% ALLOCHEMICAL CONSTITUENTS
 GRAIN SIZE: MICROCRYSTALLINE
 RANGE: CRYPTOCRYSTALLINE TO VERY FINE; GOOD INDURATION

CEMENT TYPE(S): SPARRY CALCITE CEMENT, DOLOMITE CEMENT

GYPSUM CEMENT

ACCESSORY MINERALS: GYPSUM-03%

OTHER FEATURES: HIGH RECRYSTALLIZATION, DOLOMITIC

FOSSILS: FOSSIL MOLDS

Gypsum filled vugs and molds

721.4- 721.7 ANHYDRITE; WHITE TO GRAYISH BROWN
<1% POROSITY: FRACTURE, INTERCRYSTALLINE; GOOD INDURATION
CEMENT TYPE(S): ANHYDRITE CEMENT, GYPSUM CEMENT

721.7- 722.1 MUDSTONE; VERY LIGHT ORANGE TO GRAYISH ORANGE
01% POROSITY: VUGULAR, MOLDIC, INTERCRYSTALLINE

GRAIN TYPE: CRYSTALS; 03% ALLOCHEMICAL CONSTITUENTS

GRAIN SIZE: MICROCRYSTALLINE

RANGE: CRYPTOCRYSTALLINE TO VERY FINE; GOOD INDURATION CEMENT TYPE(S): SPARRY CALCITE CEMENT, DOLOMITE CEMENT

GYPSUM CEMENT

ACCESSORY MINERALS: GYPSUM-03%

OTHER FEATURES: HIGH RECRYSTALLIZATION, DOLOMITIC

FOSSILS: FOSSIL MOLDS

Gypsum filled vugs and molds

722.1- 723 MUDSTONE; VERY LIGHT ORANGE TO GRAYISH ORANGE 03% POROSITY: VUGULAR, MOLDIC, INTERCRYSTALLINE GRAIN TYPE: CALCILUTITE, CRYSTALS

08% ALLOCHEMICAL CONSTITUENTS

GRAIN SIZE: MICROCRYSTALLINE

RANGE: CRYPTOCRYSTALLINE TO FINE; GOOD INDURATION

CEMENT TYPE(S): SPARRY CALCITE CEMENT, CALCILUTITE MATRIX

GYPSUM CEMENT

ACCESSORY MINERALS: GYPSUM-03%

OTHER FEATURES: MEDIUM RECRYSTALLIZATION

FOSSILS: FOSSIL MOLDS

Less dolomitic; Gypsum move than above; increase in

porosity and molds

723 - 724 ANHYDRITE; VERY LIGHT ORANGE TO LIGHT GRAY
<1% POROSITY: PIN POINT VUGS, INTERCRYSTALLINE
GOOD INDURATION
CEMENT TYPE(S): ANHYDRITE CEMENT, GYPSUM CEMENT

ACCESSORY MINERALS: LIMESTONE-45% Large brecciated fragments of LS

724 - 724.9 MUDSTONE; VERY LIGHT ORANGE TO GRAYISH ORANGE

03% POROSITY: VUGULAR, MOLDIC, INTERCRYSTALLINE

GRAIN TYPE: CRYSTALS

GRAIN SIZE: MICROCRYSTALLINE

RANGE: CRYPTOCRYSTALLINE TO MICROCRYSTALLINE

GOOD INDURATION

CEMENT TYPE(S): SPARRY CALCITE CEMENT, GYPSUM CEMENT

ACCESSORY MINERALS: GYPSUM-15%

OTHER FEATURES: HIGH RECRYSTALLIZATION

FOSSILS: FOSSIL MOLDS

Large fractures filled with gypsum

724.9- 725.2 MUDSTONE; GRAYISH ORANGE TO GRAYISH BROWN

<1% POROSITY: PIN POINT VUGS, INTERGRANULAR

GRAIN TYPE: CALCILUTITE

GRAIN SIZE: MICROCRYSTALLINE

RANGE: CRYPTOCRYSTALLINE TO MICROCRYSTALLINE GOOD INDURATION
CEMENT TYPE(S): CALCILUTITE MATRIX, ORGANIC MATRIX SEDIMENTARY STRUCTURES: INTERBEDDED ACCESSORY MINERALS: ORGANICS-02% Interbedded with organics

- 725.2- 725.7 ANHYDRITE; WHITE TO DARK YELLOWISH BROWN POROSITY: NOT OBSERVED, LOW PERMEABILITY; GOOD INDURATION CEMENT TYPE(S): ANHYDRITE CEMENT, GYPSUM CEMENT
- 725.7- 727.5 WACKESTONE; VERY LIGHT ORANGE
 01% POROSITY: VUGULAR, MOLDIC, INTERGRANULAR
 GRAIN TYPE: CALCILUTITE, CRYSTALS, INTRACLASTS
 12% ALLOCHEMICAL CONSTITUENTS
 GRAIN SIZE: MICROCRYSTALLINE
 RANGE: CRYPTOCRYSTALLINE TO FINE; GOOD INDURATION
 CEMENT TYPE(S): CALCILUTITE MATRIX, SPARRY CALCITE CEMENT
 GYPSUM CEMENT
 ACCESSORY MINERALS: GYPSUM-10%
 OTHER FEATURES: LOW RECRYSTALLIZATION
 FOSSILS: FOSSIL MOLDS
 Gypsum filled vugs and molds
- 727.5- 728 WACKESTONE; VERY LIGHT ORANGE TO GRAYISH ORANGE
 02% POROSITY: VUGULAR, MOLDIC, INTERGRANULAR
 GRAIN TYPE: INTRACLASTS, CALCILUTITE
 15% ALLOCHEMICAL CONSTITUENTS
 GRAIN SIZE: MICROCRYSTALLINE
 RANGE: CRYPTOCRYSTALLINE TO FINE; GOOD INDURATION
 CEMENT TYPE(S): CALCILUTITE MATRIX, GYPSUM CEMENT
 ACCESSORY MINERALS: GYPSUM-02%
 FOSSILS: FOSSIL MOLDS
- 728 728.1 GYPSUM; DARK YELLOWISH BROWN TO DARK YELLOWISH BROWN <1% POROSITY: FRACTURE; GOOD INDURATION CEMENT TYPE(S): ANHYDRITE CEMENT, GYPSUM CEMENT ORGANIC MATRIX ACCESSORY MINERALS: ORGANICS-40%
- 730.1 MUDSTONE; VERY LIGHT ORANGE
 01% POROSITY: MOLDIC, INTERGRANULAR, PIN POINT VUGS
 GRAIN TYPE: CALCILUTITE; 03% ALLOCHEMICAL CONSTITUENTS
 GRAIN SIZE: MICROCRYSTALLINE
 RANGE: CRYPTOCRYSTALLINE TO VERY FINE; GOOD INDURATION
 CEMENT TYPE(S): CALCILUTITE MATRIX, GYPSUM CEMENT
 ACCESSORY MINERALS: GYPSUM-10%
 FOSSILS: FOSSIL MOLDS
 Large fractures/molds filled with gypsum
- 730.1- 730.3 ARKOSE; DARK YELLOWISH BROWN
 05% POROSITY: FRACTURE; POOR INDURATION
 CEMENT TYPE(S): CLAY MATRIX, ORGANIC MATRIX
 SEDIMENTARY STRUCTURES: FISSILE
 Dolomitic organic clays
- 730.3- 732.7 DOLOSTONE; GRAYISH BROWN TO MODERATE YELLOWISH BROWN 01% POROSITY: FRACTURE, INTERCRYSTALLINE, INTERGRANULAR 50-90% ALTERED; ANHEDRAL GRAIN SIZE: MICROCRYSTALLINE

RANGE: CRYPTOCRYSTALLINE TO MICROCRYSTALLINE

GOOD INDURATION

CEMENT TYPE(S): DOLOMITE CEMENT ACCESSORY MINERALS: ORGANICS-05%

OTHER FEATURES: CALCAREOUS

Variable alteration; Some areas less

732.7- 737 DOLOSTONE; GRAYISH BROWN TO DARK YELLOWISH BROWN 03% POROSITY: MOLDIC, VUGULAR, INTERCRYSTALLINE 90-100% ALTERED; ANHEDRAL GRAIN SIZE: MICROCRYSTALLINE RANGE: CRYPTOCRYSTALLINE TO MICROCRYSTALLINE GOOD INDURATION CEMENT TYPE(S): DOLOMITE CEMENT, GYPSUM CEMENT ACCESSORY MINERALS: GYPSUM-08%, ORGANICS-03% Large nodules (>1") of gypsum

- 737 739.7 MUDSTONE; VERY LIGHT ORANGE TO GRAYISH ORANGE
 01% POROSITY: PIN POINT VUGS, MOLDIC, INTERGRANULAR
 GRAIN TYPE: CALCILUTITE, INTRACLASTS, CRYSTALS
 05% ALLOCHEMICAL CONSTITUENTS
 GRAIN SIZE: MICROCRYSTALLINE
 RANGE: CRYPTOCRYSTALLINE TO VERY FINE; GOOD INDURATION
 CEMENT TYPE(S): CALCILUTITE MATRIX, DOLOMITE CEMENT
 GYPSUM CEMENT
 SEDIMENTARY STRUCTURES: INTERBEDDED
 ACCESSORY MINERALS: DOLOMITE-15%, GYPSUM-05%
 OTHER FEATURES: LOW RECRYSTALLIZATION, DOLOMITIC
 FOSSILS: FOSSIL MOLDS
 Interbedded with dolomite; Contains nodules of gypsum at
 737.8' and layer at 738.5'; Contains infilled molds
- 739.7- 741.7 MUDSTONE; VERY LIGHT ORANGE TO MODERATE LIGHT GRAY
 01% POROSITY: PIN POINT VUGS, MOLDIC, INTERGRANULAR
 GRAIN TYPE: CALCILUTITE, INTRACLASTS, CRYSTALS
 05% ALLOCHEMICAL CONSTITUENTS
 GRAIN SIZE: MICROCRYSTALLINE
 RANGE: CRYPTOCRYSTALLINE TO VERY FINE; GOOD INDURATION
 CEMENT TYPE(S): CALCILUTITE MATRIX, GYPSUM CEMENT
 ACCESSORY MINERALS: GYPSUM-10%
 OTHER FEATURES: LOW RECRYSTALLIZATION
 FOSSILS: FOSSIL MOLDS
 Large gypsum nodule at 741.0-741.2'
- 741.7- 742.7 DOLOSTONE; GRAYISH ORANGE TO GRAYISH BROWN
 01% POROSITY: PIN POINT VUGS, MOLDIC, INTERGRANULAR
 50-90% ALTERED; SUBHEDRAL
 GRAIN SIZE: MICROCRYSTALLINE
 RANGE: CRYPTOCRYSTALLINE TO MICROCRYSTALLINE
 GOOD INDURATION
 CEMENT TYPE(S): DOLOMITE CEMENT, ORGANIC MATRIX
 CALCILUTITE MATRIX
 ACCESSORY MINERALS: ORGANICS-05%
 OTHER FEATURES: CALCAREOUS
 FOSSILS: FOSSIL MOLDS
 Molds appear to be bryozoa molds
- 742.7- 743.1 MUDSTONE; VERY LIGHT ORANGE TO GRAYISH ORANGE
 01% POROSITY: PIN POINT VUGS, MOLDIC, INTERGRANULAR
 GRAIN TYPE: CALCILUTITE, INTRACLASTS

GRAIN SIZE: MICROCRYSTALLINE

RANGE: CRYPTOCRYSTALLINE TO MICROCRYSTALLINE

GOOD INDURATION

CEMENT TYPE(S): CALCILUTITE MATRIX

OTHER FEATURES: DOLOMITIC FOSSILS: FOSSIL MOLDS

743.1- 745.2 MUDSTONE; VERY LIGHT ORANGE TO MODERATE LIGHT GRAY 02% POROSITY: PIN POINT VUGS, MOLDIC, INTERGRANULAR

GRAIN TYPE: CALCILUTITE, INTRACLASTS

GRAIN SIZE: MICROCRYSTALLINE

RANGE: CRYPTOCRYSTALLINE TO MICROCRYSTALLINE

GOOD INDURATION

CEMENT TYPE(S): CALCILUTITE MATRIX, SPARRY CALCITE CEMENT

GYPSUM CEMENT

SEDIMENTARY STRUCTURES: INTERBEDDED

ACCESSORY MINERALS: GYPSUM-05%, ORGANICS-01%, LIMONITE-01%

OTHER FEATURES: DOLOMITIC

FOSSILS: FOSSIL MOLDS

Interbedded with organics, gypsum and limonite

745.2- 746.5 MUDSTONE; VERY LIGHT ORANGE TO GRAYISH BROWN

03% POROSITY: PIN POINT VUGS, MOLDIC, INTERCRYSTALLINE

GRAIN TYPE: CRYSTALS, CALCILUTITE

GRAIN SIZE: MICROCRYSTALLINE

RANGE: CRYPTOCRYSTALLINE TO MICROCRYSTALLINE

GOOD INDURATION

CEMENT TYPE(S): SPARRY CALCITE CEMENT, GYPSUM CEMENT

DOLOMITE CEMENT

ACCESSORY MINERALS: GYPSUM-03%

OTHER FEATURES: DOLOMITIC

FOSSILS: FOSSIL MOLDS

746.5- 747.5 DOLOSTONE; GRAYISH ORANGE

02% POROSITY: VUGULAR, INTERCRYSTALLINE, LOW PERMEABILITY

90-100% ALTERED; ANHEDRAL

GRAIN SIZE: CRYPTOCRYSTALLINE

RANGE: CRYPTOCRYSTALLINE TO MICROCRYSTALLINE

GOOD INDURATION

CEMENT TYPE(S): DOLOMITE CEMENT, CALCILUTITE MATRIX

ACCESSORY MINERALS: CALCILUTITE-02%, GYPSUM-02%

OTHER FEATURES: CALCAREOUS

FOSSILS: FOSSIL MOLDS

Less porous above 747.0'

747.5- 748.8 CHERT; GRAYISH BROWN TO MODERATE DARK GRAY

10% POROSITY: VUGULAR, INTERCRYSTALLINE, LOW PERMEABILITY

GOOD INDURATION

CEMENT TYPE(S): SILICIC CEMENT, CHALCEDONY CEMENT

DOLOMITE CEMENT

SEDIMENTARY STRUCTURES: MOTTLED

ACCESSORY MINERALS: DOLOMITE-40%, CALCILUTITE-02%

Chert intermingled with dolomite

748.8- 753 DOLOSTONE; VERY LIGHT ORANGE TO GRAYISH BROWN

01% POROSITY: PIN POINT VUGS, INTERGRANULAR

INTERCRYSTALLINE; 90-100% ALTERED; ANHEDRAL

GRAIN SIZE: CRYPTOCRYSTALLINE

RANGE: CRYPTOCRYSTALLINE TO MICROCRYSTALLINE

GOOD INDURATION

CEMENT TYPE(S): DOLOMITE CEMENT, CALCILUTITE MATRIX

SILICIC CEMENT

ACCESSORY MINERALS: CALCILUTITE-20%, ORGANICS-02%

CHERT-05%

OTHER FEATURES: CALCAREOUS

Variable amounts of dolomitization and silicification Unsilicified areas more permeable

753 - 754.2 DOLOSTONE; VERY LIGHT ORANGE TO GRAYISH BROWN 02% POROSITY: PIN POINT VUGS, INTERGRANULAR INTERCRYSTALLINE; 90-100% ALTERED; ANHEDRAL GRAIN SIZE: MICROCRYSTALLINE

RANGE: CRYPTOCRYSTALLINE TO MICROCRYSTALLINE

GOOD INDURATION

CEMENT TYPE(S): DOLOMITE CEMENT, CALCILUTITE MATRIX

ACCESSORY MINERALS: ORGANICS-01%

OTHER FEATURES: CALCAREOUS

Some areas have good permeability

754.2- 757 MUDSTONE; VERY LIGHT ORANGE TO GRAYISH ORANGE
02% POROSITY: FRACTURE, INTERGRANULAR, PIN POINT VUGS
GRAIN TYPE: INTRACLASTS, CALCILUTITE
08% ALLOCHEMICAL CONSTITUENTS
GRAIN SIZE: MICROCRYSTALLINE
RANGE: CRYPTOCRYSTALLINE TO FINE; GOOD INDURATION
CEMENT TYPE(S): CALCILUTITE MATRIX
SEDIMENTARY STRUCTURES: INTERBEDDED, FISSILE
ACCESSORY MINERALS: DOLOMITE-15%, ORGANICS-03%

Interbedded with organics and dolomite

- 757 758 WACKESTONE; VERY LIGHT ORANGE TO GRAYISH ORANGE
 05% POROSITY: VUGULAR, INTERGRANULAR, INTERCRYSTALLINE
 GRAIN TYPE: INTRACLASTS, CALCILUTITE, CRYSTALS
 35% ALLOCHEMICAL CONSTITUENTS
 GRAIN SIZE: MICROCRYSTALLINE
 RANGE: CRYPTOCRYSTALLINE TO FINE; GOOD INDURATION
 CEMENT TYPE(S): CALCILUTITE MATRIX, DOLOMITE CEMENT
 ACCESSORY MINERALS: DOLOMITE-10%
 OTHER FEATURES: DOLOMITIC
 FOSSILS: FOSSIL MOLDS
- 758 760 WACKESTONE; GRAYISH ORANGE TO GRAYISH BROWN
 10% POROSITY: VUGULAR, MOLDIC, INTERGRANULAR
 GRAIN TYPE: INTRACLASTS, CALCILUTITE, CRYSTALS
 40% ALLOCHEMICAL CONSTITUENTS
 GRAIN SIZE: MICROCRYSTALLINE
 RANGE: CRYPTOCRYSTALLINE TO FINE; GOOD INDURATION
 CEMENT TYPE(S): CALCILUTITE MATRIX, DOLOMITE CEMENT
 ACCESSORY MINERALS: DOLOMITE-10%, GYPSUM-02%
 OTHER FEATURES: DOLOMITIC
 FOSSILS: FOSSIL MOLDS
- 760 760.5 ANHYDRITE; WHITE TO MODERATE LIGHT GRAY
 POROSITY: NOT OBSERVED, LOW PERMEABILITY; GOOD INDURATION
 CEMENT TYPE(S): ANHYDRITE CEMENT, GYPSUM CEMENT
- 760.5- 762 MUDSTONE; VERY LIGHT ORANGE TO GRAYISH ORANGE 03% POROSITY: VUGULAR, MOLDIC, INTERCRYSTALLINE GRAIN TYPE: CRYSTALS, CALCILUTITE

Gypsum filled molds and vugs

GRAIN SIZE: MICROCRYSTALLINE

RANGE: CRYPTOCRYSTALLINE TO MICROCRYSTALLINE

GOOD INDURATION

CEMENT TYPE(S): SPARRY CALCITE CEMENT, DOLOMITE CEMENT

GYPSUM CEMENT

SEDIMENTARY STRUCTURES: MOTTLED

ACCESSORY MINERALS: DOLOMITE-25%, GYPSUM-05%

OTHER FEATURES: DOLOMITIC, HIGH RECRYSTALLIZATION

FOSSILS: FOSSIL MOLDS

Recrystalizationa dn dolomitization vary; At top of interval: fragments of lighter mudstone and nodules of gypsum in darker (more recrystalized and more dolomitic) matrix; At bottom of interval: nodules of gypsum and

fractures filled.

762 - 762.6 DOLOSTONE; VERY LIGHT ORANGE TO GRAYISH ORANGE
01% POROSITY: PIN POINT VUGS, INTERGRANULAR
INTERCRYSTALLINE; 50-90% ALTERED; ANHEDRAL
GRAIN SIZE: MICROCRYSTALLINE
RANGE: CRYPTOCRYSTALLINE TO MICROCRYSTALLINE
GOOD INDURATION
CEMENT TYPE(S): DOLOMITE CEMENT, CALCILUTITE MATRIX
SEDIMENTARY STRUCTURES: INTERBEDDED

OTHER FEATURES: CALCAREOUS

Interbedded with dolomitic mudstone

762.6- 764.7 DOLOSTONE; VERY LIGHT ORANGE TO GRAYISH ORANGE 04% POROSITY: VUGULAR, INTERCRYSTALLINE; 90-100% ALTERED SUBHEDRAL

GRAIN SIZE: MICROCRYSTALLINE

RANGE: CRYPTOCRYSTALLINE TO FINE; GOOD INDURATION

CEMENT TYPE(S): DOLOMITE CEMENT

FOSSILS: FOSSIL MOLDS

LAyer of organic clay and mudstone at 763.8'

764.7- 765.3 DOLOSTONE; VERY LIGHT ORANGE TO GRAYISH ORANGE 01% POROSITY: VUGULAR, INTERCRYSTALLINE; 90-100% ALTERED SUBHEDRAL

GRAIN SIZE: MICROCRYSTALLINE

RANGE: CRYPTOCRYSTALLINE TO FINE; GOOD INDURATION CEMENT TYPE(S): DOLOMITE CEMENT, GYPSUM CEMENT

ACCESSORY MINERALS: GYPSUM-15%

Less dolomitized with depth and decrease in porosity with depth; Gypsum filled vugs and molds

765.3- 765.6 MUDSTONE; VERY LIGHT ORANGE TO GRAYISH ORANGE

GRAIN TYPE: CALCILUTITE, CRYSTALS

GRAIN SIZE: MICROCRYSTALLINE

RANGE: CRYPTOCRYSTALLINE TO MICROCRYSTALLINE

GOOD INDURATION

CEMENT TYPE(S): CALCILUTITE MATRIX, SPARRY CALCITE CEMENT GYPSUM CEMENT

SEDIMENTARY STRUCTURES: INTERBEDDED

ACCESSORY MINERALS: GYPSUM-30%

Large nodules of gypsum with interval; Interbedded with gypsum

765.6- 768 DOLOSTONE; GRAYISH ORANGE TO GRAYISH BROWN 03% POROSITY: VUGULAR, MOLDIC, INTERCRYSTALLINE 90-100% ALTERED; SUBHEDRAL

GRAIN SIZE: MICROCRYSTALLINE

RANGE: CRYPTOCRYSTALLINE TO FINE; GOOD INDURATION

CEMENT TYPE(S): DOLOMITE CEMENT

FOSSILS: FOSSIL MOLDS

768 - 772.8 MUDSTONE; VERY LIGHT ORANGE

01% POROSITY: PIN POINT VUGS, INTERGRANULAR

GRAIN TYPE: CALCILUTITE, CRYSTALS

GRAIN SIZE: MICROCRYSTALLINE

RANGE: CRYPTOCRYSTALLINE TO MICROCRYSTALLINE

GOOD INDURATION

CEMENT TYPE(S): CALCILUTITE MATRIX, DOLOMITE CEMENT

SPARRY CALCITE CEMENT

ACCESSORY MINERALS: GYPSUM-10%

OTHER FEATURES: LOW RECRYSTALLIZATION

FOSSILS: FOSSIL MOLDS

Some crystals can be seen with microscope; Large gypsum

nodules at 770.0-770.5' & 772.5-772.8' (>2" diam.)

772.8- 773.6 MUDSTONE; VERY LIGHT ORANGE TO GRAYISH ORANGE

05% POROSITY: VUGULAR, INTERGRANULAR, INTERCRYSTALLINE

GRAIN TYPE: CALCILUTITE, CRYSTALS, INTRACLASTS

05% ALLOCHEMICAL CONSTITUENTS

GRAIN SIZE: MICROCRYSTALLINE

RANGE: CRYPTOCRYSTALLINE TO VERY FINE; GOOD INDURATION

CEMENT TYPE(S): CALCILUTITE MATRIX, SPARRY CALCITE CEMENT

GYPSUM CEMENT

ACCESSORY MINERALS: GYPSUM-03%

FOSSILS: FOSSIL MOLDS

773.6- 774.5 MUDSTONE; VERY LIGHT ORANGE

<1% POROSITY: PIN POINT VUGS, INTERGRANULAR

GRAIN TYPE: CALCILUTITE, INTRACLASTS, CRYSTALS

03% ALLOCHEMICAL CONSTITUENTS

GRAIN SIZE: CRYPTOCRYSTALLINE

RANGE: CRYPTOCRYSTALLINE TO FINE; GOOD INDURATION

CEMENT TYPE(S): CALCILUTITE MATRIX

ACCESSORY MINERALS: ORGANICS-01%

OTHER FEATURES: LOW RECRYSTALLIZATION

Increase in recrystalization with depth

774.5- 776.5 MUDSTONE; VERY LIGHT ORANGE

01% POROSITY: VUGULAR, MOLDIC, INTERCRYSTALLINE

GRAIN TYPE: CRYSTALS

GRAIN SIZE: MICROCRYSTALLINE

RANGE: CRYPTOCRYSTALLINE TO MICROCRYSTALLINE

GOOD INDURATION

CEMENT TYPE(S): SPARRY CALCITE CEMENT, DOLOMITE CEMENT

ACCESSORY MINERALS: GYPSUM-02%

OTHER FEATURES: HIGH RECRYSTALLIZATION, DOLOMITIC

FOSSILS: FOSSIL MOLDS

Casts and molds present; Gypsum filled molds, vugs, and

fractures (vertical); Increase in dolomitization with depth

776.5- 777.2 MUDSTONE; VERY LIGHT ORANGE

<1% POROSITY: VUGULAR, MOLDIC, INTERGRANULAR

GRAIN TYPE: CALCILUTITE, INTRACLASTS

02% ALLOCHEMICAL CONSTITUENTS

GRAIN SIZE: MICROCRYSTALLINE

RANGE: CRYPTOCRYSTALLINE TO FINE; GOOD INDURATION

CEMENT TYPE(S): CALCILUTITE MATRIX, GYPSUM CEMENT ACCESSORY MINERALS: GYPSUM-10% FOSSILS: FOSSIL MOLDS Gypsum nodules and filled vugs and molds

- 777.2- 779 DOLOSTONE; VERY LIGHT ORANGE TO GRAYISH ORANGE 05% POROSITY: VUGULAR, MOLDIC, INTERCRYSTALLINE 90-100% ALTERED; ANHEDRAL GRAIN SIZE: CRYPTOCRYSTALLINE RANGE: CRYPTOCRYSTALLINE TO MICROCRYSTALLINE ACCESSORY MINERALS: GYPSUM-02%, ORGANICS-01% OTHER FEATURES: HIGH RECRYSTALLIZATION, CALCAREOUS
- 779 779.5 MUDSTONE; VERY LIGHT ORANGE TO GRAYISH ORANGE
 <1% POROSITY: PIN POINT VUGS, INTERGRANULAR
 GRAIN TYPE: CALCILUTITE
 GRAIN SIZE: MICROCRYSTALLINE
 RANGE: CRYPTOCRYSTALLINE TO MICROCRYSTALLINE
 GOOD INDURATION
 CEMENT TYPE(S): CALCILUTITE MATRIX
 OTHER FEATURES: DOLOMITIC
- 779.5- 780 DOLOSTONE; VERY LIGHT ORANGE TO GRAYISH ORANGE
 01% POROSITY: PIN POINT VUGS, VUGULAR, INTERCRYSTALLINE
 90-100% ALTERED; SUBHEDRAL
 GRAIN SIZE: MICROCRYSTALLINE
 RANGE: CRYPTOCRYSTALLINE TO VERY FINE; GOOD INDURATION
 CEMENT TYPE(S): CALCILUTITE MATRIX, DOLOMITE CEMENT
- 780 783.9 DOLOSTONE; GRAYISH BROWN TO GRAYISH ORANGE
 02% POROSITY: VUGULAR, MOLDIC, INTERCRYSTALLINE
 90-100% ALTERED; ANHEDRAL
 GRAIN SIZE: CRYPTOCRYSTALLINE
 RANGE: CRYPTOCRYSTALLINE TO MICROCRYSTALLINE
 GOOD INDURATION
 CEMENT TYPE(S): DOLOMITE CEMENT, GYPSUM CEMENT
 SILICIC CEMENT
 ACCESSORY MINERALS: GYPSUM-03%, CHERT-05%, LIMESTONE-01%
 Casts present; Porosity variable throughout interval
- 783.9- 784 MUDSTONE; VERY LIGHT ORANGE TO GRAYISH BROWN
 01% POROSITY: PIN POINT VUGS, INTERGRANULAR
 GRAIN TYPE: CALCILUTITE, INTRACLASTS
 03% ALLOCHEMICAL CONSTITUENTS
 GRAIN SIZE: MICROCRYSTALLINE
 RANGE: CRYPTOCRYSTALLINE TO VERY FINE; GOOD INDURATION
 CEMENT TYPE(S): CALCILUTITE MATRIX, ORGANIC MATRIX
 ACCESSORY MINERALS: ORGANICS-02%
- 784 786.5 DOLOSTONE; GRAYISH BROWN TO GRAYISH ORANGE
 01% POROSITY: PIN POINT VUGS, INTERCRYSTALLINE
 90-100% ALTERED; ANHEDRAL
 GRAIN SIZE: MICROCRYSTALLINE
 RANGE: CRYPTOCRYSTALLINE TO MICROCRYSTALLINE
 GOOD INDURATION
 CEMENT TYPE(S): DOLOMITE CEMENT, SPARRY CALCITE CEMENT
 ACCESSORY MINERALS: ORGANICS-<1%
 OTHER FEATURES: HIGH RECRYSTALLIZATION, CALCAREOUS
 Variable amount of dolomite and recrystalized LS; Layer of
 Calcite at 785.0'

786.5- 786.7 MUDSTONE; VERY LIGHT ORANGE

05% POROSITY: VUGULAR, INTERCRYSTALLINE, INTERGRANULAR

GRAIN TYPE: CRYSTALS, CALCILUTITE, INTRACLASTS

GRAIN SIZE: MICROCRYSTALLINE

RANGE: CRYPTOCRYSTALLINE TO MICROCRYSTALLINE

MODERATE INDURATION

CEMENT TYPE(S): SPARRY CALCITE CEMENT, CALCILUTITE MATRIX

OTHER FEATURES: MEDIUM RECRYSTALLIZATION

FOSSILS: FOSSIL MOLDS

786.7- 786.8 CHERT; VERY LIGHT GRAY TO MODERATE GRAY

POROSITY: NOT OBSERVED, LOW PERMEABILITY; GOOD INDURATION

786.8- 787.8 DOLOSTONE; VERY LIGHT ORANGE TO GRAYISH BROWN

<1% POROSITY: PIN POINT VUGS, INTERCRYSTALLINE

LOW PERMEABILITY; 90-100% ALTERED; ANHEDRAL

GRAIN SIZE: CRYPTOCRYSTALLINE

RANGE: CRYPTOCRYSTALLINE TO MICROCRYSTALLINE

GOOD INDURATION

CEMENT TYPE(S): DOLOMITE CEMENT, SPARRY CALCITE CEMENT

SILICIC CEMENT

OTHER FEATURES: HIGH RECRYSTALLIZATION, CALCAREOUS

FOSSILS: FOSSIL MOLDS

Silicified; Very dense (hard to determine whether

silicified DS or LS)

787.8- 790 MUDSTONE; VERY LIGHT ORANGE

<1% POROSITY: PIN POINT VUGS, INTERGRANULAR

GRAIN TYPE: CALCILUTITE, CRYSTALS

GRAIN SIZE: MICROCRYSTALLINE

RANGE: CRYPTOCRYSTALLINE TO MICROCRYSTALLINE

GOOD INDURATION

CEMENT TYPE(S): CALCILUTITE MATRIX

ACCESSORY MINERALS: ORGANICS-01%

OTHER FEATURES: LOW RECRYSTALLIZATION

Some areas partially recrystalizated; Layer of organic clay

interbedded with dolomite at $790.0 (\sim 1/2" \text{ thick})$

790 - 791 WACKESTONE; VERY LIGHT ORANGE

02% POROSITY: PIN POINT VUGS, INTERGRANULAR

GRAIN TYPE: CALCILUTITE, INTRACLASTS, CRYSTALS

20% ALLOCHEMICAL CONSTITUENTS

GRAIN SIZE: MICROCRYSTALLINE

RANGE: CRYPTOCRYSTALLINE TO FINE; GOOD INDURATION

CEMENT TYPE(S): CALCILUTITE MATRIX, SPARRY CALCITE CEMENT

OTHER FEATURES: LOW RECRYSTALLIZATION

Recrystalization increase near end of interval

791 - 793.8 DOLOSTONE; GRAYISH BROWN TO GRAYISH ORANGE

05% POROSITY: VUGULAR, MOLDIC, INTERCRYSTALLINE

GOOD INDURATION

CEMENT TYPE(S): DOLOMITE CEMENT, SPARRY CALCITE CEMENT

GYPSUM CEMENT

ACCESSORY MINERALS: LIMESTONE-05%, GYPSUM-05%

OTHER FEATURES: HIGH RECRYSTALLIZATION

FOSSILS: FOSSIL MOLDS

Pockets of recrystalized onlites throughout top 6" of interval; Gypsum filled molds, vugs, and fractures

793.8- 794 MUDSTONE; VERY LIGHT ORANGE

<1% POROSITY: PIN POINT VUGS, INTERGRANULAR

GRAIN TYPE: CALCILUTITE, CRYSTALS

GRAIN SIZE: MICROCRYSTALLINE

RANGE: CRYPTOCRYSTALLINE TO MICROCRYSTALLINE

GOOD INDURATION

CEMENT TYPE(S): CALCILUTITE MATRIX, SPARRY CALCITE CEMENT

DOLOMITE CEMENT

ACCESSORY MINERALS: GYPSUM-02%, ORGANICS-01%

OTHER FEATURES: MEDIUM RECRYSTALLIZATION, DOLOMITIC

794 - 794.1 GYPSUM; MODERATE LIGHT GRAY

GOOD INDURATION

CEMENT TYPE (S): GYPSUM CEMENT, ANHYDRITE CEMENT

1.5" segment of amorphous gypsum with a top surface dipping at $\sim 45 \deg$.

794.1- 795 DOLOSTONE; YELLOWISH GRAY TO YELLOWISH GRAY

05% POROSITY: PIN POINT VUGS, MOLDIC; 50-90% ALTERED

SUBHEDRAL

GRAIN SIZE: MICROCRYSTALLINE

RANGE: MICROCRYSTALLINE TO VERY FINE; GOOD INDURATION

CEMENT TYPE(S): DOLOMITE CEMENT

ACCESSORY MINERALS: GYPSUM-13%, ORGANICS-03%

FOSSILS: FOSSIL MOLDS

Reacts weakly to HCl. Fossil molds are not identifiable

due to poor preservation.

795 - 797 DOLOSTONE; YELLOWISH GRAY TO YELLOWISH GRAY

08% POROSITY: MOLDIC, PIN POINT VUGS; 50-90% ALTERED

SUBHEDRAL

GRAIN SIZE: MICROCRYSTALLINE

RANGE: MICROCRYSTALLINE TO VERY FINE; GOOD INDURATION

CEMENT TYPE(S): DOLOMITE CEMENT

ACCESSORY MINERALS: GYPSUM-02%, ORGANICS-03%, CLAY-05%

FOSSILS: FOSSIL MOLDS

Gypsum infill of two vugs averaging 1 cm diameter; Fossil

molds are not identifiable due to poor preservation.

797 - 800 DOLOSTONE; YELLOWISH GRAY TO YELLOWISH GRAY

05% POROSITY: PIN POINT VUGS, MOLDIC; 50-90% ALTERED

SUBHEDRAL

GRAIN SIZE: MICROCRYSTALLINE

RANGE: MICROCRYSTALLINE TO VERY FINE; GOOD INDURATION

CEMENT TYPE(S): DOLOMITE CEMENT

ACCESSORY MINERALS: GYPSUM-13%, ORGANICS-03%

FOSSILS: FOSSIL MOLDS

Contains randomly spaced marly zones which are less

indurated; Induration varies with mud content. ~2" zone of

chert 2 inches above bottom of interval.

800 - 802.5 DOLOSTONE; YELLOWISH GRAY

02% POROSITY: MOLDIC, PIN POINT VUGS; 90-100% ALTERED

SUBHEDRAL

GRAIN SIZE: MICROCRYSTALLINE

RANGE: CRYPTOCRYSTALLINE TO MICROCRYSTALLINE

GOOD INDURATION

CEMENT TYPE(S): DOLOMITE CEMENT

ACCESSORY MINERALS: ORGANICS-03%

OTHER FEATURES: STROMATAL

FOSSILS: PLANT REMAINS, ALGAE, FOSSIL MOLDS Plant fragment impressions occur as dark-brown; Carbonized stems or grasss shafts with fibrons-like lineations (~5%) Contains lamination-like structures that are interpreted to be algal mats.

802.5- 804.5 DOLOSTONE; YELLOWISH GRAY

03% POROSITY: PIN POINT VUGS, VUGULAR, MOLDIC 90-100% ALTERED; SUBHEDRAL

GRAIN SIZE: MICROCRYSTALLINE

RANGE: CRYPTOCRYSTALLINE TO MICROCRYSTALLINE

GOOD INDURATION

CEMENT TYPE(S): DOLOMITE CEMENT

ACCESSORY MINERALS: GYPSUM-02%, ORGANICS-01%

OTHER FEATURES: STROMATAL

FOSSILS: ALGAE, PLANT REMAINS, FOSSIL MOLDS, MOLLUSKS Plant fragment impressions occur as dark-brown; Carbonized stems or grasss shafts with fibrons-like lineations (~5%) Contains lamination-like structures that are interpreted to be algal mats; Contains gypsum infilled vugs and gypsum healed fractures.

804.5- 805 GYPSUM; VERY LIGHT GRAY TO LIGHT OLIVE GRAY
10% POROSITY: INTERGRANULAR, INTRAGRANULAR, FRACTURE

MODERATE INDURATION

CEMENT TYPE(S): GYPSUM CEMENT, CLAY MATRIX, ORGANIC MATRIX SEDIMENTARY STRUCTURES: BRECCIATED

ACCESSORY MINERALS: CLAY-10%, ORGANICS-05%

OTHER FEATURES: STROMATAL

FOSSILS: ALGAE

Gypsum appears brecciated and fractured in some sections Fractures and matrix between brecciated gypsum is organic-rich, yellowish gray to light olive gray mud. The top of this section is comprised of a thin, dark (olive black) organic layer, interpreted to be carbonized algal layer.

805 - 807.1 DOLOSTONE; YELLOWISH GRAY

03% POROSITY: PIN POINT VUGS; 90-100% ALTERED; SUBHEDRAL GRAIN SIZE: MICROCRYSTALLINE

RANGE: CRYPTOCRYSTALLINE TO MICROCRYSTALLINE

GOOD INDURATION

CEMENT TYPE(S): DOLOMITE CEMENT, GYPSUM CEMENT

ACCESSORY MINERALS: GYPSUM-30%, ORGANICS-02%, QUARTZ-10%

FOSSILS: PLANT REMAINS, ALGAE

Gypsum is mostly contained within cavities ranging in size from 0.5--4.0~cm.

807.1- 810 DOLOSTONE; YELLOWISH GRAY TO VERY LIGHT GRAY

02% POROSITY: PIN POINT VUGS; 90-100% ALTERED; SUBHEDRAL

GRAIN SIZE: MICROCRYSTALLINE

RANGE: CRYPTOCRYSTALLINE TO MICROCRYSTALLINE

GOOD INDURATION

CEMENT TYPE(S): PHOSPHATE CEMENT, SILICIC CEMENT

ACCESSORY MINERALS: CHERT-03%, ORGANICS-02%

FOSSILS: PLANT REMAINS

Top 3 cm is chert layer forming sharp top & bottom contacts with dolostone.

810 - 811.2 DOLOSTONE; YELLOWISH GRAY
05% POROSITY: INTERGRANULAR, PIN POINT VUGS

50-90% ALTERED; SUBHEDRAL
GRAIN SIZE: MICROCRYSTALLINE
RANGE: CRYPTOCRYSTALLINE TO MICROCRYSTALLINE
GOOD INDURATION
CEMENT TYPE(S): DOLOMITE CEMENT
ACCESSORY MINERALS: ORGANICS-02%
FOSSILS: PLANT REMAINS
Contains gypsum healed fractures.

- 811.2- 812.5 DOLOSTONE; YELLOWISH GRAY TO MODERATE LIGHT GRAY
 05% POROSITY: VUGULAR, PIN POINT VUGS, INTERGRANULAR
 90-100% ALTERED; SUBHEDRAL
 GRAIN SIZE: MICROCRYSTALLINE
 RANGE: CRYPTOCRYSTALLINE TO VERY FINE; GOOD INDURATION
 CEMENT TYPE(S): DOLOMITE CEMENT, SILICIC CEMENT
 GYPSUM CEMENT
 ACCESSORY MINERALS: CHERT-25%, GYPSUM-10%, ORGANICS-05%
 The upper 3 inches contains a higher percent of organics
 and mud and is less indurated than remainder of interval.
 Gypsum and chert in some places, occur in direct, sharp
 contacts; Chert occurs both as opaque medium gray & white.
- 812.5- 815 DOLOSTONE; YELLOWISH GRAY TO MODERATE LIGHT GRAY
 05% POROSITY: INTERGRANULAR, PIN POINT VUGS
 90-100% ALTERED; SUBHEDRAL
 GRAIN SIZE: MICROCRYSTALLINE
 RANGE: CRYPTOCRYSTALLINE TO MICROCRYSTALLINE
 GOOD INDURATION
 CEMENT TYPE(S): DOLOMITE CEMENT, SILICIC CEMENT
 GYPSUM CEMENT
 ACCESSORY MINERALS: GYPSUM-20%, CHERT-15%, ORGANICS-05%
 FOSSILS: PLANT REMAINS
 Gypsum and chert in some places, occur in direct, sharp
 contacts; Chert occurs both as opaque medium gray & white
 Carbonized plant fragments present.
- 815 817.5 DOLOSTONE; YELLOWISH GRAY TO MODERATE LIGHT GRAY
 05% POROSITY: INTERGRANULAR, PIN POINT VUGS
 90-100% ALTERED; SUBHEDRAL
 GRAIN SIZE: MICROCRYSTALLINE
 RANGE: MICROCRYSTALLINE TO VERY FINE; GOOD INDURATION
 CEMENT TYPE(S): DOLOMITE CEMENT, SILICIC CEMENT
 GYPSUM CEMENT
 ACCESSORY MINERALS: CHERT-06%, GYPSUM-01%, ORGANICS-02%
 FOSSILS: PLANT REMAINS
 Chert and gypsum are mostly contained within 2 cavity
 infill zones in the top 3" of the interval.
- 817.5- 820 DOLOSTONE; YELLOWISH GRAY TO MODERATE LIGHT GRAY
 05% POROSITY: INTERGRANULAR, PIN POINT VUGS
 90-100% ALTERED; SUBHEDRAL
 GRAIN SIZE: MICROCRYSTALLINE
 RANGE: MICROCRYSTALLINE TO VERY FINE; GOOD INDURATION
 CEMENT TYPE(S): DOLOMITE CEMENT, SILICIC CEMENT
 ACCESSORY MINERALS: CHERT-05%, ORGANICS-02%, GYPSUM-02%
 FOSSILS: PLANT REMAINS
- 820 820.6 DOLOSTONE; YELLOWISH GRAY
 08% POROSITY: INTERGRANULAR; 50-90% ALTERED; SUBHEDRAL
 GRAIN SIZE: MICROCRYSTALLINE

RANGE: MICROCRYSTALLINE TO VERY FINE; MODERATE INDURATION CEMENT TYPE(S): DOLOMITE CEMENT The interval becomes gradationally muddier and more organic rich towards the bottom; Induration decreases from good to poor from top to bottom.

820.6- 822.5 DOLOSTONE; YELLOWISH GRAY
05% POROSITY: INTERGRANULAR, PIN POINT VUGS
90-100% ALTERED; SUBHEDRAL
GRAIN SIZE: MICROCRYSTALLINE
RANGE: MICROCRYSTALLINE TO VERY FINE; GOOD INDURATION
CEMENT TYPE(S): DOLOMITE CEMENT, GYPSUM CEMENT
SILICIC CEMENT
ACCESSORY MINERALS: CHERT-05%, GYPSUM-02%, ORGANICS-02%
FOSSILS: PLANT REMAINS
Cherty zones are fractured and fractures are filled with
gypsum.

- 822.5- 825 AS ABOVE
- 825 827.6 DOLOSTONE; YELLOWISH GRAY
 05% POROSITY: INTERGRANULAR, PIN POINT VUGS, VUGULAR
 90-100% ALTERED; SUBHEDRAL
 GRAIN SIZE: MICROCRYSTALLINE
 RANGE: MICROCRYSTALLINE TO MICROCRYSTALLINE
 GOOD INDURATION
 CEMENT TYPE(S): DOLOMITE CEMENT
 SEDIMENTARY STRUCTURES: LAMINATED
 ACCESSORY MINERALS: ORGANICS-03%, CHERT-02%
 FOSSILS: PLANT REMAINS
 Locally contains thin horizontal and sometimes

discontinuous organic laminations.

- 827.6- 831.2 SHALE; DARK GRAY TO BLACK
 10% POROSITY: INTERGRANULAR; POOR INDURATION
 CEMENT TYPE(S): ORGANIC MATRIX, CLAY MATRIX
 SEDIMENTARY STRUCTURES: FISSILE
 ACCESSORY MINERALS: ORGANICS-80%, CLAY-18%, GYPSUM-02%
 Unable to accurately determine organics vs. clay content
 therefore accessory mineral percentages are guessed. Sample
 looks like coal, however there is not a primary lithology
 code for coal. Very fine to fine gypsum cryastals have
 grown on surface of sample past retreival. Upper contact is
 fairly sharp, transitioning from dolostone over <1 cm.
- 831.2- 831.5 DOLOSTONE; LIGHT OLIVE GRAY TO OLIVE GRAY
 10% POROSITY: INTERGRANULAR; 50-90% ALTERED; SUBHEDRAL
 GRAIN SIZE: VERY FINE
 RANGE: MICROCRYSTALLINE TO VERY FINE; MODERATE INDURATION
 CEMENT TYPE(S): DOLOMITE CEMENT, ORGANIC MATRIX
 ACCESSORY MINERALS: ORGANICS-40%
 OTHER FEATURES: SUCROSIC
- 831.5- 832.4 DOLOSTONE; MODERATE DARK GRAY TO DARK GRAY

 02% POROSITY: INTERGRANULAR, PIN POINT VUGS

 90-100% ALTERED; SUBHEDRAL

 GRAIN SIZE: VERY FINE

 RANGE: MICROCRYSTALLINE TO VERY FINE; GOOD INDURATION

 CEMENT TYPE(S): DOLOMITE CEMENT, ORGANIC MATRIX

 SEDIMENTARY STRUCTURES: LAMINATED

ACCESSORY MINERALS: ORGANICS-15%

OTHER FEATURES: SPECKLED FOSSILS: PLANT REMAINS

Speckled with unidentified organics and lighter colored fossil remains (possibly some algae but unable to verify due to high alteration).

- 832.4- 834 DOLOSTONE; YELLOWISH GRAY TO LIGHT OLIVE GRAY
 05% POROSITY: INTERGRANULAR, MOLDIC, PIN POINT VUGS
 90-100% ALTERED; SUBHEDRAL
 GRAIN SIZE: MICROCRYSTALLINE
 RANGE: MICROCRYSTALLINE TO COARSE; GOOD INDURATION
 CEMENT TYPE(S): DOLOMITE CEMENT
 SEDIMENTARY STRUCTURES: STYLOLITIC
 ACCESSORY MINERALS: ORGANICS-03%
 OTHER FEATURES: FOSSILIFEROUS
 FOSSILS: FOSSIL MOLDS, MOLLUSKS
- 834 835 SHALE; DARK GRAY TO BLACK
 10% POROSITY: INTERGRANULAR; POOR INDURATION
 CEMENT TYPE(S): ORGANIC MATRIX, CLAY MATRIX
 SEDIMENTARY STRUCTURES: FISSILE
 ACCESSORY MINERALS: ORGANICS-80%, CLAY-18%, GYPSUM-01%
 Unable to accurately determine organics vs. clay content
 therefore accessory mineral percentages are guessed. Sample
 looks like coal, however there is not a primary lithology
 code for coal. Very fine to fine gypsum cryastals have
 grown on surface of sample past retreival.
- 835 837.5 AS ABOVE
- 837.5- 840.1 AS ABOVE

 Bottom Contact is gradational.
- 840.1- 843.4 DOLOSTONE; YELLOWISH GRAY TO LIGHT OLIVE GRAY
 10% POROSITY: INTERGRANULAR, PIN POINT VUGS, MOLDIC
 90-100% ALTERED; SUBHEDRAL
 GRAIN SIZE: MICROCRYSTALLINE
 RANGE: MICROCRYSTALLINE TO VERY FINE; GOOD INDURATION
 CEMENT TYPE(S): DOLOMITE CEMENT
 ACCESSORY MINERALS: ORGANICS-02%
 OTHER FEATURES: FOSSILIFEROUS
 FOSSILS: BENTHIC FORAMINIFERA, MOLLUSKS, FOSSIL MOLDS
 High milliolid content (~70%); Textural equivalent of
 packstone.
- 843.4- 844 DOLOSTONE; YELLOWISH GRAY TO LIGHT OLIVE GRAY
 10% POROSITY: INTERGRANULAR, PIN POINT VUGS, MOLDIC
 90-100% ALTERED; SUBHEDRAL
 GRAIN SIZE: MICROCRYSTALLINE
 RANGE: MICROCRYSTALLINE TO VERY FINE; GOOD INDURATION
 CEMENT TYPE(S): DOLOMITE CEMENT
 SEDIMENTARY STRUCTURES: LAMINATED
 ACCESSORY MINERALS: ORGANICS-10%
 OTHER FEATURES: FOSSILIFEROUS
 FOSSILS: BENTHIC FORAMINIFERA, MOLLUSKS, FOSSIL MOLDS
 Organic laminations/lenses are variably spaced throughout.
- 844 844.6 PACKSTONE; YELLOWISH GRAY TO LIGHT OLIVE GRAY
 25% POROSITY: INTERGRANULAR, MOLDIC, PIN POINT VUGS

GRAIN TYPE: SKELTAL CAST, SKELETAL
70% ALLOCHEMICAL CONSTITUENTS
GRAIN SIZE: MEDIUM; RANGE: VERY FINE TO GRAVEL
MODERATE INDURATION
CEMENT TYPE(S): CALCILUTITE MATRIX, DOLOMITE CEMENT
ACCESSORY MINERALS: DOLOMITE-26%, ORGANICS-01%
OTHER FEATURES: DOLOMITIC
FOSSILS: BENTHIC FORAMINIFERA, MOLLUSKS, FOSSIL MOLDS
ECHINOID, FOSSIL FRAGMENTS
Contains milliolids and possible Fabularia vaughani
Contains unidentifiable echinoids and spines.

- 844.6847.5 GRAINSTONE; YELLOWISH GRAY TO LIGHT OLIVE GRAY
 20% POROSITY: INTERGRANULAR, PIN POINT VUGS, MOLDIC
 GRAIN TYPE: SKELTAL CAST, SKELETAL
 95% ALLOCHEMICAL CONSTITUENTS
 GRAIN SIZE: MEDIUM; RANGE: VERY FINE TO GRANULE
 MODERATE INDURATION
 CEMENT TYPE(S): CALCILUTITE MATRIX, DOLOMITE CEMENT
 ACCESSORY MINERALS: DOLOMITE-40%, ORGANICS-08%
 OTHER FEATURES: DOLOMITIC
 FOSSILS: BENTHIC FORAMINIFERA, MOLLUSKS, ECHINOID
 FOSSIL MOLDS, FOSSIL FRAGMENTS
 Contains milliolids and possible Fabularia vaughani
 Contains unidentifiable echinoids and spines.
- 847.5- 850 DOLOSTONE; YELLOWISH GRAY TO LIGHT OLIVE GRAY 20% POROSITY: INTERGRANULAR, PIN POINT VUGS, MOLDIC 50-90% ALTERED; SUBHEDRAL GRAIN SIZE: MICROCRYSTALLINE RANGE: MICROCRYSTALLINE TO MEDIUM; GOOD INDURATION CEMENT TYPE(S): DOLOMITE CEMENT, CALCILUTITE MATRIX ACCESSORY MINERALS: CLAY-40%, ORGANICS-04% OTHER FEATURES: CALCAREOUS FOSSILS: BENTHIC FORAMINIFERA, MOLLUSKS, ECHINOID FOSSIL MOLDS, FOSSIL FRAGMENTS Contains milliolids and possible Fabularia vaughani Contains unidentifiable echinoids and spines.
- 850 850.7 DOLOSTONE; YELLOWISH GRAY TO LIGHT OLIVE GRAY
 15% POROSITY: INTERGRANULAR, PIN POINT VUGS, MOLDIC
 50-90% ALTERED; SUBHEDRAL
 GRAIN SIZE: FINE; RANGE: MICROCRYSTALLINE TO MEDIUM
 MODERATE INDURATION
 CEMENT TYPE(S): DOLOMITE CEMENT, CALCILUTITE MATRIX
 SEDIMENTARY STRUCTURES: LAMINATED
 ACCESSORY MINERALS: CLAY-40%, ORGANICS-05%
 OTHER FEATURES: CALCAREOUS
 FOSSILS: BENTHIC FORAMINIFERA, ECHINOID, FOSSIL MOLDS
 FOSSIL FRAGMENTS
 Organic laminations (not consistent throughout interval)
 Has texture of packstone; unable to identify fossils due to high alteration (species level).
- 850.7- 852.4 DOLOSTONE; YELLOWISH GRAY TO LIGHT OLIVE GRAY
 02% POROSITY: INTERGRANULAR, PIN POINT VUGS, MOLDIC
 90-100% ALTERED; SUBHEDRAL
 GRAIN SIZE: MICROCRYSTALLINE
 RANGE: MICROCRYSTALLINE TO FINE; GOOD INDURATION
 CEMENT TYPE(S): DOLOMITE CEMENT

ACCESSORY MINERALS: ORGANICS-01% OTHER FEATURES: HIGH RECRYSTALLIZATION FOSSILS: BENTHIC FORAMINIFERA, FOSSIL MOLDS Unable to identify fossils to species level due to alteration.

- DOLOSTONE; YELLOWISH GRAY TO DARK GRAYISH YELLOW
 08% POROSITY: INTERGRANULAR, PIN POINT VUGS, MOLDIC
 50-90% ALTERED; SUBHEDRAL
 GRAIN SIZE: FINE; RANGE: MICROCRYSTALLINE TO MEDIUM
 MODERATE INDURATION
 CEMENT TYPE(S): DOLOMITE CEMENT
 ACCESSORY MINERALS: GYPSUM-15%
 OTHER FEATURES: CALCAREOUS, HIGH RECRYSTALLIZATION
 SUCROSIC
 FOSSILS: BENTHIC FORAMINIFERA, FOSSIL FRAGMENTS
 Low effervesence response to HCl. Unable to identify
 fossils to species level. Gypsum is concentrated to large
 1-6cm micro-crystalline zones all contained within the core
 interval from 853.0'-853.8'.
- 855 856.2 DOLOSTONE; YELLOWISH GRAY TO DARK GRAYISH YELLOW
 08% POROSITY: INTERGRANULAR, PIN POINT VUGS, MOLDIC
 50-90% ALTERED; SUBHEDRAL
 GRAIN SIZE: FINE; RANGE: MICROCRYSTALLINE TO MEDIUM
 MODERATE INDURATION
 CEMENT TYPE(S): DOLOMITE CEMENT
 ACCESSORY MINERALS: GYPSUM-05%
 OTHER FEATURES: CALCAREOUS, HIGH RECRYSTALLIZATION
 SUCROSIC
 FOSSILS: BENTHIC FORAMINIFERA, FOSSIL MOLDS
 Low effervesence response to HCl. Unable to identify
 fossils to species level. Gypsum is concentrated to zones
 within drill interval from 855.6'-855.8'.
- 856.2- 858 DOLOSTONE; YELLOWISH GRAY TO DARK GRAYISH YELLOW
 10% POROSITY: MOLDIC, PIN POINT VUGS, INTERGRANULAR
 90-100% ALTERED; SUBHEDRAL
 GRAIN SIZE: VERY FINE; RANGE: MICROCRYSTALLINE TO MEDIUM
 GOOD INDURATION
 CEMENT TYPE(S): DOLOMITE CEMENT
 OTHER FEATURES: HIGH RECRYSTALLIZATION, FOSSILIFEROUS
 FOSSILS: FOSSIL MOLDS, BENTHIC FORAMINIFERA, ECHINOID
 MOLLUSKS
 Contains Dictyconus americanus and milliolids.
- 858 860 DOLOSTONE; LIGHT OLIVE GRAY TO VERY LIGHT GRAY
 05% POROSITY: PIN POINT VUGS, MOLDIC, INTERGRANULAR
 90-100% ALTERED; SUBHEDRAL
 GRAIN SIZE: MEDIUM; RANGE: MICROCRYSTALLINE TO MEDIUM
 GOOD INDURATION
 CEMENT TYPE(S): DOLOMITE CEMENT
 ACCESSORY MINERALS: GYPSUM-10%
 OTHER FEATURES: HIGH RECRYSTALLIZATION
 FOSSILS: BENTHIC FORAMINIFERA, FOSSIL MOLDS
 Contains Dictyconus americanus; Very light gray refers to
 larger sections of gypsum.
- 860 861 DOLOSTONE; LIGHT OLIVE GRAY TO YELLOWISH GRAY 05% POROSITY: PIN POINT VUGS, MOLDIC, INTERGRANULAR

50-90% ALTERED; SUBHEDRAL

leps (can't identify species).

GRAIN SIZE: MEDIUM; RANGE: MICROCRYSTALLINE TO MEDIUM MODERATE INDURATION
CEMENT TYPE(S): DOLOMITE CEMENT
ACCESSORY MINERALS: CALCILUTITE-05%
SILT-SIZE DOLOMITE-05%
OTHER FEATURES: FOSSILIFEROUS, CALCAREOUS
FOSSILS: BENTHIC FORAMINIFERA, FOSSIL MOLDS
Contains Dictyconus americanus. Many of the fossils show less evidence of recrystalization and dolomitic alteration. Most of the constituents recognizable as fossils or fossil fragments are distinctively lighter in color then the surrounding, highly altered dolomitic matrix. Contains

- 861 861.5 DOLOSTONE; LIGHT OLIVE GRAY TO YELLOWISH GRAY 08% POROSITY: PIN POINT VUGS, INTERGRANULAR, MOLDIC 50-90% ALTERED; SUBHEDRAL GRAIN SIZE: MEDIUM; RANGE: MICROCRYSTALLINE TO MEDIUM MODERATE INDURATION CEMENT TYPE(S): DOLOMITE CEMENT, CALCILUTITE MATRIX ACCESSORY MINERALS: CALCILUTITE-15% SILT-SIZE DOLOMITE-10%, ORGANICS-01%, GYPSUM-02% OTHER FEATURES: FOSSILIFEROUS, CALCAREOUS FOSSILS: BENTHIC FORAMINIFERA, FOSSIL MOLDS Contains Dictyconus americanus. Many of the fossils show less evidence of recrystalization and dolomitic alteration. Most of the constituents recognizable as fossils or fossil fragments are distinctively lighter in color then the surrounding, highly altered dolomitic matrix. Contains leps (can't identify species).
- 861.5- 862.7 DOLOSTONE; LIGHT OLIVE GRAY TO YELLOWISH GRAY
 05% POROSITY, 50-90% ALTERED; SUBHEDRAL
 GRAIN SIZE: MEDIUM; RANGE: MICROCRYSTALLINE TO MEDIUM
 GOOD INDURATION
 CEMENT TYPE(S): DOLOMITE CEMENT, CALCILUTITE MATRIX
 ACCESSORY MINERALS: CALCILUTITE-05%
 SILT-SIZE DOLOMITE-05%, GYPSUM-02%
 OTHER FEATURES: CALCAREOUS
 FOSSILS: BENTHIC FORAMINIFERA, FOSSIL MOLDS, BRYOZOA
 Contains Dictyconus americanus. Many of the fossils show
 less evidence of recrystalization and dolomitic alteration.
 Most of the constituents recognizable as fossils or fossil
 fragments are distinctively lighter in color then the
 surrounding, highly altered dolomitic matrix. Contains
 leps (can't identify species).
- 862.7- 865

 PACKSTONE; YELLOWISH GRAY

 15% POROSITY: INTERGRANULAR, PIN POINT VUGS, MOLDIC

 GRAIN TYPE: SKELETAL, SKELTAL CAST, CRYSTALS

 60% ALLOCHEMICAL CONSTITUENTS

 GRAIN SIZE: MEDIUM; RANGE: VERY FINE TO COARSE

 MODERATE INDURATION

 CEMENT TYPE(S): CALCILUTITE MATRIX, DOLOMITE CEMENT

 ACCESSORY MINERALS: DOLOMITE-20%, ORGANICS-20%

 OTHER FEATURES: DOLOMITIC, FOSSILIFEROUS

 FOSSILS: BENTHIC FORAMINIFERA, ECHINOID, FOSSIL FRAGMENTS

 BRYOZOA

 Contains Dictyconus americanus, echinoid spines, milliolids

and leps.

865 - 868 DOLOSTONE; YELLOWISH GRAY TO LIGHT OLIVE GRAY
15% POROSITY: INTERGRANULAR, PIN POINT VUGS, MOLDIC
50-90% ALTERED; SUBHEDRAL
GRAIN SIZE: MICROCRYSTALLINE
RANGE: MICROCRYSTALLINE TO MEDIUM; MODERATE INDURATION
CEMENT TYPE(S): DOLOMITE CEMENT, CALCILUTITE MATRIX
ACCESSORY MINERALS: SILT-SIZE DOLOMITE-30%
CALCILUTITE-10%, CLAY-02%
OTHER FEATURES: CALCAREOUS, FOSSILIFEROUS
FOSSILS: BENTHIC FORAMINIFERA, ECHINOID, FOSSIL FRAGMENTS
BRYOZOA
Contains Dictyconus americanus, echinoid spines, milliolids
and leps; Contains dark green clay randomly spaced in finemedium sized nodules

868 - 870 AS ABOVE

870 - 871.8 AS ABOVE

871.8- 872.7 DOLOSTONE; YELLOWISH GRAY TO LIGHT OLIVE GRAY 10% POROSITY: INTERGRANULAR, PIN POINT VUGS 50-90% ALTERED; SUBHEDRAL GRAIN SIZE: MICROCRYSTALLINE RANGE: MICROCRYSTALLINE TO MEDIUM; MODERATE INDURATION CEMENT TYPE(S): DOLOMITE CEMENT, CALCILUTITE MATRIX ACCESSORY MINERALS: SILT-SIZE DOLOMITE-40% CALCILUTITE-10%, ORGANICS-05%, CLAY-02% OTHER FEATURES: CALCAREOUS, HIGH RECRYSTALLIZATION FOSSILIFEROUS FOSSILS: BENTHIC FORAMINIFERA, ECHINOID, FOSSIL FRAGMENTS Contains leps and echinoid spines. Under microscope magnification, calcareous dolosilt/dolomitic micrite provides color contrast with brown/dusky yellow dolomitic crystals; Contains Dictyconus americanus; Reacts moderately to HCl.

DOLOSTONE; YELLOWISH GRAY TO LIGHT OLIVE GRAY 872.7- 875 10% POROSITY: INTERGRANULAR, PIN POINT VUGS 50-90% ALTERED; SUBHEDRAL GRAIN SIZE: MICROCRYSTALLINE RANGE: MICROCRYSTALLINE TO MEDIUM; GOOD INDURATION CEMENT TYPE(S): DOLOMITE CEMENT SEDIMENTARY STRUCTURES: BIOTURBATED ACCESSORY MINERALS: SILT-SIZE DOLOMITE-40% CALCILUTITE-10%, GYPSUM-05%, ORGANICS-02% OTHER FEATURES: CALCAREOUS, HIGH RECRYSTALLIZATION FOSSILIFEROUS FOSSILS: BENTHIC FORAMINIFERA, ECHINOID, FOSSIL FRAGMENTS Contains leps and echinoid spines. Under microscope magnification, calcareous dolosilt/dolomitic micrite provides color contrast with brown/dusky yellow dolomitic crystals; Contains Dictyconus americanus; Reacts moderately to HCl; Possibly contains Fabulari vaughani.

875 - 876.7 AS ABOVE

876.7- 880 DOLOSTONE; YELLOWISH GRAY TO LIGHT OLIVE GRAY 05% POROSITY: INTERGRANULAR, PIN POINT VUGS, MOLDIC

90-100% ALTERED; SUBHEDRAL

GRAIN SIZE: FINE; RANGE: MICROCRYSTALLINE TO MEDIUM

GOOD INDURATION

CEMENT TYPE(S): DOLOMITE CEMENT

ACCESSORY MINERALS: GYPSUM-03%, ORGANICS-02%

OTHER FEATURES: HIGH RECRYSTALLIZATION

FOSSILS: BENTHIC FORAMINIFERA, FOSSIL MOLDS

Contains Dictyconus americanus; Likely contains other microfossil species, however, unable to identify due to high recrystalization. Gypsum crystals have filled fossil molds and structures which appear to either be fractures or

worm burrows.

880 - 882 DOLOSTONE; YELLOWISH GRAY TO LIGHT OLIVE GRAY

02% POROSITY: INTERGRANULAR, PIN POINT VUGS

90-100% ALTERED; SUBHEDRAL

GRAIN SIZE: FINE; RANGE: MICROCRYSTALLINE TO VERY COARSE

GOOD INDURATION

CEMENT TYPE(S): DOLOMITE CEMENT

ACCESSORY MINERALS: GYPSUM-05%, ORGANICS-01%

OTHER FEATURES: HIGH RECRYSTALLIZATION

FOSSILS: ECHINOID

Contains Dictyconus americanus; Likely contains other microfossil species, however, unable to identify due to high recrystalization. Gypsum crystals have filled fossil molds and structures which appear to either be fractures or worm burrows.

882 - 883.9 AS ABOVE

883.9- 884.3 DOLOSTONE; YELLOWISH GRAY TO LIGHT OLIVE GRAY

03% POROSITY: MOLDIC, PIN POINT VUGS, INTERGRANULAR

90-100% ALTERED; SUBHEDRAL

GRAIN SIZE: FINE; RANGE: MICROCRYSTALLINE TO VERY COARSE

GOOD INDURATION

CEMENT TYPE(S): DOLOMITE CEMENT

ACCESSORY MINERALS: GYPSUM-10%

OTHER FEATURES: HIGH RECRYSTALLIZATION

FOSSILS: BENTHIC FORAMINIFERA, ECHINOID, FOSSIL MOLDS

Unable to identify foraminifera due to high

recrystalization.

884.3- 885.1 DOLOSTONE; YELLOWISH GRAY TO LIGHT OLIVE GRAY

05% POROSITY: MOLDIC, PIN POINT VUGS, INTERGRANULAR

90-100% ALTERED; SUBHEDRAL

GRAIN SIZE: MEDIUM; RANGE: MICROCRYSTALLINE TO COARSE

GOOD INDURATION

CEMENT TYPE(S): DOLOMITE CEMENT

ACCESSORY MINERALS: GYPSUM-03%, ORGANICS-02%

OTHER FEATURES: HIGH RECRYSTALLIZATION

FOSSILS: ECHINOID, FOSSIL MOLDS

Contains Dictyconus americanus.

885.1- 887 DOLOSTONE; YELLOWISH GRAY

05% POROSITY: MOLDIC, INTERGRANULAR, PIN POINT VUGS

90-100% ALTERED; SUBHEDRAL

GRAIN SIZE: VERY FINE; RANGE: MICROCRYSTALLINE TO MEDIUM

GOOD INDURATION

CEMENT TYPE(S): DOLOMITE CEMENT

ACCESSORY MINERALS: GYPSUM-15%

OTHER FEATURES: HIGH RECRYSTALLIZATION FOSSILS: ECHINOID, FOSSIL MOLDS Contains Dictyconus americanus; Majority of gypsum is deposited in cavities in dolostone which range in size from 0.5cm-3cm in diameter.

887 - 890.6 AS ABOVE

- 890.6- 891.4 DOLOSTONE; LIGHT OLIVE GRAY TO OLIVE GRAY
 05% POROSITY: INTERGRANULAR, MOLDIC, PIN POINT VUGS
 90-100% ALTERED; SUBHEDRAL
 GRAIN SIZE: MEDIUM; RANGE: MICROCRYSTALLINE TO COARSE
 GOOD INDURATION
 CEMENT TYPE(S): DOLOMITE CEMENT, ORGANIC MATRIX
 ACCESSORY MINERALS: GYPSUM-10%, ORGANICS-10%
 OTHER FEATURES: HIGH RECRYSTALLIZATION
 FOSSILS: FOSSIL MOLDS
 Majority of gypsum is deposited in smallmolds and small
 vugs (does not occur in larger vugs or cavities greater
 than 1 cm); Unable to identify fossils due to high
 recrystalization.
- 891.4- 893.3 DOLOSTONE; LIGHT OLIVE GRAY TO OLIVE GRAY
 07% POROSITY: MOLDIC, INTERGRANULAR, VUGULAR
 90-100% ALTERED; SUBHEDRAL
 GRAIN SIZE: VERY FINE; RANGE: MICROCRYSTALLINE TO COARSE
 GOOD INDURATION
 CEMENT TYPE(S): DOLOMITE CEMENT
 ACCESSORY MINERALS: GYPSUM-05%, ORGANICS-05%
 OTHER FEATURES: HIGH RECRYSTALLIZATION
 FOSSILS: FOSSIL MOLDS, ECHINOID
 Majority of gypsum is deposited in smallmolds and small
 vugs (does not occur in larger vugs or cavities greater
 than 1 cm); Unable to identify fossils due to high
 recrystalization; Some cross sections of fossil molds
 occuring on core surface resemble echinoids.
- 893.3- 895 SHALE; DARK GRAY TO BLACK
 20% POROSITY: INTERGRANULAR, LOW PERMEABILITY
 POOR INDURATION
 CEMENT TYPE(S): ORGANIC MATRIX, CLAY MATRIX
 ACCESSORY MINERALS: LIMONITE-70%, CLAY-10%, GYPSUM-02%
 Desecation cracks throughout interval suggest moderate to
 high porosity, however, small densely packly grains
 comprised of organics and clay indicate low permeability.
 Percentage estimates of organics and clay are tentative
 Gypsum occurs most abundantly in the form of small
 (microcrystaline to fine) crystal blades precipitated on
 core surfaces, likely during post drilling drying.
- 895 897.3 PACKSTONE; YELLOWISH GRAY TO BLACK
 10% POROSITY: INTERGRANULAR
 GRAIN TYPE: SKELETAL, SKELTAL CAST
 60% ALLOCHEMICAL CONSTITUENTS
 GRAIN SIZE: MEDIUM; RANGE: VERY FINE TO GRANULE
 POOR INDURATION
 CEMENT TYPE(S): CALCILUTITE MATRIX, ORGANIC MATRIX
 DOLOMITE CEMENT
 SEDIMENTARY STRUCTURES: BEDDED, LAMINATED, STREAKED
 ACCESSORY MINERALS: ORGANICS-20%, GYPSUM-02%

OTHER FEATURES: DOLOMITIC FOSSILS: BENTHIC FORAMINIFERA, FOSSIL FRAGMENTS Contains milliolids; Beds and laminae formed from concentration of organic material.

- 900 PACKSTONE; YELLOWISH GRAY TO YELLOWISH GRAY
 10% POROSITY: INTERGRANULAR, INTRAGRANULAR
 GRAIN TYPE: SKELETAL, SKELTAL CAST
 75% ALLOCHEMICAL CONSTITUENTS
 MODERATE INDURATION
 CEMENT TYPE(S): CALCILUTITE MATRIX, DOLOMITE CEMENT
 ORGANIC MATRIX
 SEDIMENTARY STRUCTURES: LAMINATED, STREAKED
 ACCESSORY MINERALS: ORGANICS-10%, GYPSUM-03%
 OTHER FEATURES: DOLOMITIC, FOSSILIFEROUS
 FOSSILS: ALGAE, ECHINOID, FOSSIL FRAGMENTS
 Zontains calcareous algal mat laminations and faint small
 organic speckling; Contains milliolids.
- 900 901.1 DOLOSTONE; YELLOWISH GRAY TO LIGHT OLIVE GRAY
 03% POROSITY: INTERGRANULAR; 50-90% ALTERED; SUBHEDRAL
 GRAIN SIZE: MEDIUM; RANGE: MICROCRYSTALLINE TO COARSE
 GOOD INDURATION
 CEMENT TYPE(S): DOLOMITE CEMENT, CALCILUTITE MATRIX
 ACCESSORY MINERALS: CALCITE-30%, CALCILUTITE-10%
 GYPSUM-05%, ORGANICS-02%
 OTHER FEATURES: CALCAREOUS
 FOSSILS: BENTHIC FORAMINIFERA, FOSSIL FRAGMENTS
 High milliolid content; Fossil material is more calcareous
 and lighter colored then brown predominantly dolomitic
 matrix; Has texture of packstone.
- 901.1- 904.5 DOLOSTONE; YELLOWISH GRAY TO LIGHT OLIVE GRAY
 03% POROSITY: INTERGRANULAR, INTRAGRANULAR; 50-90% ALTERED
 SUBHEDRAL
 GRAIN SIZE: MEDIUM; RANGE: MICROCRYSTALLINE TO COARSE
 GOOD INDURATION
 CEMENT TYPE(S): DOLOMITE CEMENT, CALCILUTITE MATRIX
 ACCESSORY MINERALS: CALCITE-20%, CALCILUTITE-10%
 GYPSUM-05%, ORGANICS-02%
 OTHER FEATURES: CALCAREOUS, HIGH RECRYSTALLIZATION
 FOSSILS: BENTHIC FORAMINIFERA, FOSSIL FRAGMENTS, ECHINOID
 Slightly darker than previous interval. Fossil material is
 more calcareous and lighter colored then brown
 predominantly dolomitic matrix; Has texture of packstone.
 High milliolid content; Unidentifiable cross-sections of
 echinoids can be seen on core surface.
- 904.5- 906 DOLOSTONE; YELLOWISH GRAY TO LIGHT OLIVE GRAY
 03% POROSITY: INTERGRANULAR, INTRAGRANULAR; 50-90% ALTERED
 SUBHEDRAL
 GRAIN SIZE: FINE; RANGE: MICROCRYSTALLINE TO MEDIUM
 GOOD INDURATION
 CEMENT TYPE(S): DOLOMITE CEMENT, CALCILUTITE MATRIX
 ACCESSORY MINERALS: CALCILUTITE-10%, GYPSUM-05%
 ORGANICS-01%
 OTHER FEATURES: CALCAREOUS, HIGH RECRYSTALLIZATION
 FOSSILS: ECHINOID
 Unable to identify echinoids.

- 906 906.6 AS ABOVE

 Less fossils visible on surface.
- 906.6- 906.8 DOLOSTONE; DARK GRAYISH YELLOW TO LIGHT OLIVE GRAY
 25% POROSITY: INTERGRANULAR, PIN POINT VUGS
 50-90% ALTERED; SUBHEDRAL
 GRAIN SIZE: MEDIUM; RANGE: MICROCRYSTALLINE TO MEDIUM
 MODERATE INDURATION
 CEMENT TYPE(S): DOLOMITE CEMENT
 OTHER FEATURES: CALCAREOUS, HIGH RECRYSTALLIZATION
 FOSSILS: FOSSIL FRAGMENTS
- 906.8- 907.5 DOLOSTONE; YELLOWISH GRAY TO LIGHT OLIVE GRAY
 03% POROSITY: INTERGRANULAR, INTRAGRANULAR; 50-90% ALTERED
 SUBHEDRAL
 GRAIN SIZE: FINE; RANGE: MICROCRYSTALLINE TO MEDIUM
 GOOD INDURATION
 CEMENT TYPE(S): DOLOMITE CEMENT, CALCILUTITE MATRIX
 ACCESSORY MINERALS: CALCILUTITE-10%, GYPSUM-05%
 ORGANICS-01%
 OTHER FEATURES: CALCAREOUS, HIGH RECRYSTALLIZATION
 FOSSILS: ECHINOID
- 907.5- 908.7 DOLOSTONE; DARK GRAYISH YELLOW TO LIGHT OLIVE GRAY
 25% POROSITY: INTERGRANULAR, PIN POINT VUGS
 50-90% ALTERED; SUBHEDRAL
 GRAIN SIZE: MEDIUM; RANGE: MICROCRYSTALLINE TO MEDIUM
 MODERATE INDURATION
 CEMENT TYPE(S): DOLOMITE CEMENT
 OTHER FEATURES: CALCAREOUS, HIGH RECRYSTALLIZATION
 FOSSILS: FOSSIL FRAGMENTS
- 908.7- 909.5 DOLOSTONE; YELLOWISH GRAY TO LIGHT OLIVE GRAY
 03% POROSITY: INTERGRANULAR, INTRAGRANULAR; 50-90% ALTERED
 SUBHEDRAL
 GRAIN SIZE: FINE; RANGE: MICROCRYSTALLINE TO MEDIUM
 GOOD INDURATION
 CEMENT TYPE(S): DOLOMITE CEMENT, CALCILUTITE MATRIX
 ACCESSORY MINERALS: CALCILUTITE-10%, GYPSUM-05%
 ORGANICS-01%
 OTHER FEATURES: CALCAREOUS, HIGH RECRYSTALLIZATION
 FOSSILS: ECHINOID
- 909.5- 910.2 DOLOSTONE; DARK GRAYISH YELLOW TO LIGHT OLIVE GRAY
 25% POROSITY: INTERGRANULAR, PIN POINT VUGS
 50-90% ALTERED; SUBHEDRAL
 GRAIN SIZE: MEDIUM; RANGE: MICROCRYSTALLINE TO MEDIUM
 MODERATE INDURATION
 CEMENT TYPE(S): DOLOMITE CEMENT
 OTHER FEATURES: CALCAREOUS, HIGH RECRYSTALLIZATION
 FOSSILS: FOSSIL FRAGMENTS
- 910.2- 910.6 DOLOSTONE; YELLOWISH GRAY TO LIGHT OLIVE GRAY
 03% POROSITY: INTERGRANULAR, INTRAGRANULAR; 50-90% ALTERED
 SUBHEDRAL
 GRAIN SIZE: FINE; RANGE: MICROCRYSTALLINE TO MEDIUM
 GOOD INDURATION
 CEMENT TYPE(S): DOLOMITE CEMENT, CALCILUTITE MATRIX
 ACCESSORY MINERALS: CALCILUTITE-10%, GYPSUM-05%
 ORGANICS-01%

OTHER FEATURES: CALCAREOUS, HIGH RECRYSTALLIZATION FOSSILS: ECHINOID

- 910.6- 911.5 DOLOSTONE; DARK GRAYISH YELLOW TO LIGHT OLIVE GRAY
 25% POROSITY: INTERGRANULAR, PIN POINT VUGS
 50-90% ALTERED; SUBHEDRAL
 GRAIN SIZE: MEDIUM; RANGE: MICROCRYSTALLINE TO MEDIUM
 MODERATE INDURATION
 CEMENT TYPE(S): DOLOMITE CEMENT
 OTHER FEATURES: CALCAREOUS, HIGH RECRYSTALLIZATION
 FOSSILS: FOSSIL FRAGMENTS
- 911.5- 912.1 DOLOSTONE; DARK GRAYISH YELLOW TO LIGHT OLIVE GRAY
 10% POROSITY: INTERGRANULAR, PIN POINT VUGS
 50-90% ALTERED
 GOOD INDURATION
 CEMENT TYPE(S): DOLOMITE CEMENT
 ACCESSORY MINERALS: CALCITE-10%
 OTHER FEATURES: CALCAREOUS, HIGH RECRYSTALLIZATION
 FOSSILS: FOSSIL FRAGMENTS, FOSSIL MOLDS
 Several features appear to be fossil remains, however
 unable to identify due to high recrystalization.
- 912.1- 913.3 DOLOSTONE; DARK GRAYISH YELLOW TO LIGHT OLIVE GRAY
 25% POROSITY: INTERGRANULAR, PIN POINT VUGS, MOLDIC
 50-90% ALTERED; SUBHEDRAL
 GRAIN SIZE: MEDIUM; RANGE: MICROCRYSTALLINE TO COARSE
 MODERATE INDURATION
 CEMENT TYPE(S): DOLOMITE CEMENT
 ACCESSORY MINERALS: CALCITE-10%
 OTHER FEATURES: CALCAREOUS, HIGH RECRYSTALLIZATION
 FOSSILS: FOSSIL FRAGMENTS, FOSSIL MOLDS
 Several features appear to be fossil remains, however
 unable to identify due to high recrystalization; Contains
 vugs and molds up to 0.5cm.
- 913.3- 915 DOLOSTONE; DARK GRAYISH YELLOW TO LIGHT OLIVE GRAY 05% POROSITY: INTERGRANULAR, PIN POINT VUGS, MOLDIC 90-100% ALTERED; SUBHEDRAL GRAIN SIZE: VERY FINE; RANGE: MICROCRYSTALLINE TO FINE GOOD INDURATION

 CEMENT TYPE(S): DOLOMITE CEMENT ACCESSORY MINERALS: ORGANICS-02%

 OTHER FEATURES: HIGH RECRYSTALLIZATION, SUCROSIC FOSSILS: FOSSIL FRAGMENTS, FOSSIL MOLDS Several features appear to be fossil remains, however unable to identify due to high recrystalization; Minor organic streaking visable in some broken sections.
- 915 917.5 DOLOSTONE; YELLOWISH GRAY TO LIGHT OLIVE GRAY
 03% POROSITY: MOLDIC, PIN POINT VUGS, INTERGRANULAR
 90-100% ALTERED; SUBHEDRAL
 GRAIN SIZE: FINE; RANGE: MICROCRYSTALLINE TO MEDIUM
 GOOD INDURATION
 CEMENT TYPE(S): DOLOMITE CEMENT
 ACCESSORY MINERALS: ORGANICS-02%
 OTHER FEATURES: HIGH RECRYSTALLIZATION
 FOSSILS: FOSSIL MOLDS
 Effervesces slightly w/ HCl; Fossil molds unidentifiable
 Induration and porosity is variable throughout interval.

- 917.5- 920 AS ABOVE
- 920 923 DOLOSTONE; YELLOWISH GRAY TO LIGHT OLIVE GRAY
 10% POROSITY: MOLDIC, PIN POINT VUGS, INTERGRANULAR
 50-90% ALTERED; SUBHEDRAL
 GRAIN SIZE: FINE; RANGE: MICROCRYSTALLINE TO MEDIUM
 MODERATE INDURATION
 CEMENT TYPE(S): DOLOMITE CEMENT
 OTHER FEATURES: CALCAREOUS
 FOSSILS: FOSSIL MOLDS
 Effervesces slightly w/ HCl; Fossil molds unidentifiable
 Induration and porosity is variable throughout interval.
- 923 925 DOLOSTONE; YELLOWISH GRAY TO LIGHT OLIVE GRAY
 20% POROSITY: INTERGRANULAR, MOLDIC, INTRAGRANULAR
 50-90% ALTERED; SUBHEDRAL
 GRAIN SIZE: VERY FINE; RANGE: MICROCRYSTALLINE TO FINE
 MODERATE INDURATION
 CEMENT TYPE(S): DOLOMITE CEMENT
 OTHER FEATURES: CALCAREOUS, FOSSILIFEROUS
 FOSSILS: BENTHIC FORAMINIFERA, ECHINOID, MOLLUSKS
 Dictyconus americanus present.
- 925 927.8 AS ABOVE
- 927.8- 929.5 DOLOSTONE; YELLOWISH GRAY TO DARK GRAYISH YELLOW
 15% POROSITY: MOLDIC, INTERGRANULAR; 50-90% ALTERED
 SUBHEDRAL
 GRAIN SIZE: FINE; RANGE: MICROCRYSTALLINE TO MEDIUM
 MODERATE INDURATION
 CEMENT TYPE(S): DOLOMITE CEMENT
 SEDIMENTARY STRUCTURES: STREAKED
 ACCESSORY MINERALS: ORGANICS-03%
 OTHER FEATURES: CALCAREOUS, HIGH RECRYSTALLIZATION
 FOSSILS: FOSSIL MOLDS
 Black carbon/organic streaking. Unable to identify fossils
 due to high recrystalization.
- 929.5- 931.7 DOLOSTONE; YELLOWISH GRAY TO LIGHT OLIVE GRAY
 02% POROSITY: PIN POINT VUGS, MOLDIC, INTERGRANULAR
 90-100% ALTERED; SUBHEDRAL
 GRAIN SIZE: MEDIUM; RANGE: MICROCRYSTALLINE TO MEDIUM
 GOOD INDURATION
 CEMENT TYPE(S): DOLOMITE CEMENT
 ACCESSORY MINERALS: GYPSUM-04%, ORGANICS-01%
 OTHER FEATURES: HIGH RECRYSTALLIZATION
 FOSSILS: FOSSIL MOLDS
 Black carbon/organic streaking. Unable to identify fossils
 due to high recrystalization.
- 931.7- 932.5 DOLOSTONE; YELLOWISH GRAY TO MODERATE YELLOWISH BROWN
 10% POROSITY: INTERGRANULAR, MOLDIC, PIN POINT VUGS
 50-90% ALTERED; SUBHEDRAL
 GRAIN SIZE: MEDIUM; RANGE: MICROCRYSTALLINE TO MEDIUM
 POOR INDURATION
 CEMENT TYPE(S): DOLOMITE CEMENT, ORGANIC MATRIX
 ACCESSORY MINERALS: ORGANICS-05%
- 932.5- 934.3 DOLOSTONE; YELLOWISH GRAY TO LIGHT OLIVE GRAY

02% POROSITY: MOLDIC, PIN POINT VUGS, INTERGRANULAR 90-100% ALTERED; SUBHEDRAL GRAIN SIZE: VERY FINE; RANGE: MICROCRYSTALLINE TO MEDIUM GOOD INDURATION CEMENT TYPE(S): DOLOMITE CEMENT ACCESSORY MINERALS: GYPSUM-03%, ORGANICS-02% OTHER FEATURES: HIGH RECRYSTALLIZATION FOSSILS: FOSSIL MOLDS Unable to identify fossils.

- 934.3- 936 DOLOSTONE; YELLOWISH GRAY TO LIGHT OLIVE GRAY
 03% POROSITY: INTERGRANULAR, INTRAGRANULAR; 50-90% ALTERED
 OTHER FEATURES: CALCAREOUS
 FOSSILS: BENTHIC FORAMINIFERA, FOSSIL FRAGMENTS
 Contains Dictyconus americanus; Fossils appear to have
 undergone less dolomitic alteration and contrast the matrix
 in color (fossils are generally light yellowish gray).
- 936 936.8 DOLOSTONE; YELLOWISH GRAY TO LIGHT OLIVE GRAY
 02% POROSITY: INTERGRANULAR, PIN POINT VUGS
 90-100% ALTERED; SUBHEDRAL
 GRAIN SIZE: MEDIUM; RANGE: MICROCRYSTALLINE TO COARSE
 GOOD INDURATION
 CEMENT TYPE(S): DOLOMITE CEMENT
 ACCESSORY MINERALS: GYPSUM-10%
 OTHER FEATURES: HIGH RECRYSTALLIZATION
 Contains textures visible on core surface: appear to be fossils.
- 936.8- 937.6 DOLOSTONE; YELLOWISH GRAY TO LIGHT OLIVE GRAY
 03% POROSITY: INTERGRANULAR, MOLDIC, PIN POINT VUGS
 90-100% ALTERED; SUBHEDRAL
 GRAIN SIZE: FINE; RANGE: MICROCRYSTALLINE TO MEDIUM
 GOOD INDURATION
 CEMENT TYPE(S): DOLOMITE CEMENT
 ACCESSORY MINERALS: GYPSUM-02%
 OTHER FEATURES: HIGH RECRYSTALLIZATION
- 937.6- 939.2 DOLOSTONE; YELLOWISH GRAY TO LIGHT OLIVE GRAY
 02% POROSITY: INTERGRANULAR, PIN POINT VUGS
 90-100% ALTERED; SUBHEDRAL
 GRAIN SIZE: MEDIUM; RANGE: MICROCRYSTALLINE TO COARSE
 GOOD INDURATION
 CEMENT TYPE(S): DOLOMITE CEMENT
 ACCESSORY MINERALS: GYPSUM-10%
 OTHER FEATURES: HIGH RECRYSTALLIZATION
 Contains textures visible on core surface: appear to be fossils.
- 939.2- 941.1 DOLOSTONE; YELLOWISH GRAY TO LIGHT OLIVE GRAY
 02% POROSITY: INTERGRANULAR, PIN POINT VUGS
 50-90% ALTERED; SUBHEDRAL
 GRAIN SIZE: VERY FINE; RANGE: MICROCRYSTALLINE TO FINE
 GOOD INDURATION
 CEMENT TYPE(S): DOLOMITE CEMENT
 ACCESSORY MINERALS: GYPSUM-05%
 OTHER FEATURES: FOSSILIFEROUS, HIGH RECRYSTALLIZATION
 CALCAREOUS
 FOSSILS: BENTHIC FORAMINIFERA, FOSSIL FRAGMENTS
 Variable fossil abundance throughout interval; Contains

Dictyconus americanus; Most fossil material lighter in colorand appear more calcareous/less dolomitic than surrounding dolomitic matrix.

- 941.1- 943.1 AS ABOVE
- 943.1- 944.7 DOLOSTONE; LIGHT OLIVE GRAY TO DARK GRAYISH YELLOW
 05% POROSITY: INTERGRANULAR, PIN POINT VUGS, MOLDIC
 90-100% ALTERED; SUBHEDRAL
 GRAIN SIZE: MEDIUM; RANGE: FINE TO MEDIUM
 MODERATE INDURATION
 CEMENT TYPE(S): DOLOMITE CEMENT, ORGANIC MATRIX
 ACCESSORY MINERALS: GYPSUM-02%, ORGANICS-02%
 OTHER FEATURES: HIGH RECRYSTALLIZATION
- 944.7- 946 DOLOSTONE; LIGHT OLIVE GRAY TO DARK GRAYISH YELLOW
 04% POROSITY: INTERGRANULAR, PIN POINT VUGS
 90-100% ALTERED; SUBHEDRAL
 GRAIN SIZE: FINE; RANGE: MICROCRYSTALLINE TO MEDIUM
 GOOD INDURATION
 CEMENT TYPE(S): DOLOMITE CEMENT, ORGANIC MATRIX
 ACCESSORY MINERALS: ORGANICS-03%, GYPSUM-02%
 OTHER FEATURES: HIGH RECRYSTALLIZATION
- 946 947.3 DOLOSTONE; LIGHT OLIVE GRAY TO DARK GRAYISH YELLOW
 02% POROSITY: INTERGRANULAR, PIN POINT VUGS
 90-100% ALTERED; SUBHEDRAL
 GRAIN SIZE: FINE; RANGE: MICROCRYSTALLINE TO MEDIUM
 GOOD INDURATION
 CEMENT TYPE(S): DOLOMITE CEMENT, ORGANIC MATRIX
 ACCESSORY MINERALS: GYPSUM-08%, ORGANICS-03%
 OTHER FEATURES: HIGH RECRYSTALLIZATION
- 947.3- 949.5 DOLOSTONE; LIGHT OLIVE GRAY TO DARK GRAYISH YELLOW
 08% POROSITY: INTERGRANULAR, PIN POINT VUGS
 90-100% ALTERED; SUBHEDRAL
 GRAIN SIZE: FINE; RANGE: MICROCRYSTALLINE TO FINE
 POOR INDURATION
 CEMENT TYPE(S): DOLOMITE CEMENT
 ACCESSORY MINERALS: GYPSUM-02%
 OTHER FEATURES: HIGH RECRYSTALLIZATION
- 949.5- 951.8 DOLOSTONE; YELLOWISH GRAY TO LIGHT OLIVE GRAY
 02% POROSITY: MOLDIC, VUGULAR, PIN POINT VUGS
 90-100% ALTERED; SUBHEDRAL
 GRAIN SIZE: VERY FINE; RANGE: MICROCRYSTALLINE TO FINE
 GOOD INDURATION
 CEMENT TYPE(S): DOLOMITE CEMENT
 ACCESSORY MINERALS: GYPSUM-05%
 OTHER FEATURES: HIGH RECRYSTALLIZATION
 FOSSILS: FOSSIL MOLDS, BENTHIC FORAMINIFERA
 Variable fossil and fossils mold abundances throughout
 interval; Dictyconis americanus present; Some fossil mold
 voids filled with gypsum.
- 951.8- 949.5 DOLOSTONE; LIGHT OLIVE GRAY TO DARK GRAYISH YELLOW
 08% POROSITY: INTERGRANULAR, MOLDIC, PIN POINT VUGS
 90-100% ALTERED; SUBHEDRAL
 GRAIN SIZE: FINE; RANGE: MICROCRYSTALLINE TO FINE
 POOR INDURATION

CEMENT TYPE(S): DOLOMITE CEMENT
OTHER FEATURES: HIGH RECRYSTALLIZATION
Induration is randomly variable throughout interval.

- 949.5- 956 DOLOSTONE; LIGHT OLIVE GRAY TO DARK GRAYISH YELLOW
 02% POROSITY: PIN POINT VUGS, INTERGRANULAR
 90-100% ALTERED; SUBHEDRAL
 GRAIN SIZE: FINE; RANGE: MICROCRYSTALLINE TO MEDIUM
 GOOD INDURATION
 CEMENT TYPE(S): DOLOMITE CEMENT, ORGANIC MATRIX
 SEDIMENTARY STRUCTURES: MOTTLED
 ACCESSORY MINERALS: GYPSUM-15%, ORGANICS-02%
 OTHER FEATURES: HIGH RECRYSTALLIZATION
 Unable to id fossil molds due to high recrystalization
 Mottled apperance due to variable concentrations of
 dolomite, gypsum, organic carbon, and fossils that show a
 lesser degree of recrystalization than the surrounding
 matrix.
- 956 958.5 DOLOSTONE; LIGHT OLIVE GRAY TO MODERATE OLIVE BROWN
 10% POROSITY: MOLDIC, PIN POINT VUGS, INTERGRANULAR
 90-100% ALTERED; SUBHEDRAL
 GRAIN SIZE: FINE; RANGE: MICROCRYSTALLINE TO MEDIUM
 MODERATE INDURATION
 CEMENT TYPE(S): DOLOMITE CEMENT, ORGANIC MATRIX
 ACCESSORY MINERALS: GYPSUM-20%, ORGANICS-02%
 OTHER FEATURES: HIGH RECRYSTALLIZATION
 FOSSILS: FOSSIL MOLDS
 Unable to id fossil molds due to high recrystalization
 Mottled apperance due to variable concentrations of
 dolomite, gypsum, organic carbon, and fossils that show a
 lesser degree of recrystalization than the surrounding
 matrix.
- 959.3 DOLOSTONE; YELLOWISH GRAY TO LIGHT OLIVE GRAY
 04% POROSITY: MOLDIC, PIN POINT VUGS, INTERGRANULAR
 90-100% ALTERED; SUBHEDRAL
 GRAIN SIZE: VERY FINE; RANGE: MICROCRYSTALLINE TO MEDIUM
 GOOD INDURATION
 CEMENT TYPE(S): DOLOMITE CEMENT, ORGANIC MATRIX
 SEDIMENTARY STRUCTURES: STREAKED
 ACCESSORY MINERALS: GYPSUM-05%, ORGANICS-05%, CLAY-01%
 OTHER FEATURES: HIGH RECRYSTALLIZATION
 FOSSILS: FOSSIL MOLDS
 Unable to identify fossils and molds due to high
 recrystalization; Contains small (~1 mm) nodules of green
 clay.
- 959.3- 960.4 DOLOSTONE; LIGHT OLIVE GRAY TO MODERATE OLIVE BROWN
 15% POROSITY: INTERGRANULAR, VUGULAR, PIN POINT VUGS
 90-100% ALTERED; SUBHEDRAL
 GRAIN SIZE: FINE; RANGE: MICROCRYSTALLINE TO FINE
 POOR INDURATION
 CEMENT TYPE(S): DOLOMITE CEMENT
 ACCESSORY MINERALS: ORGANICS-01%
 OTHER FEATURES: HIGH RECRYSTALLIZATION
 FOSSILS: NO FOSSILS
- 960.4- 962.9 DOLOSTONE; YELLOWISH GRAY TO LIGHT OLIVE GRAY 05% POROSITY: VUGULAR, PIN POINT VUGS, INTERGRANULAR

90-100% ALTERED; SUBHEDRAL

GRAIN SIZE: VERY FINE; RANGE: MICROCRYSTALLINE TO FINE

MODERATE INDURATION

CEMENT TYPE(S): DOLOMITE CEMENT

ACCESSORY MINERALS: ORGANICS-03%

OTHER FEATURES: HIGH RECRYSTALLIZATION

FOSSILS: NO FOSSILS

Faint speckling of organic carbon visable under microscope

962.9- 965 DOLOSTONE; YELLOWISH GRAY TO LIGHT OLIVE GRAY 02% POROSITY: INTERGRANULAR, PIN POINT VUGS 90-100% ALTERED; SUBHEDRAL

GRAIN SIZE: MICROCRYSTALLINE

RANGE: MICROCRYSTALLINE TO VERY FINE; GOOD INDURATION

CEMENT TYPE(S): DOLOMITE CEMENT ACCESSORY MINERALS: ORGANICS-01%

OTHER FEATURES: HIGH RECRYSTALLIZATION

Faint speckling of organic carbon visable under microscope; Induration is lower in some short sections.

- 965 967.5 AS ABOVE
- 967.5- 969.5 DOLOSTONE; YELLOWISH GRAY TO DARK GRAYISH YELLOW

03% POROSITY: INTERGRANULAR, PIN POINT VUGS

90-100% ALTERED; SUBHEDRAL

GRAIN SIZE: MICROCRYSTALLINE

RANGE: MICROCRYSTALLINE TO FINE; GOOD INDURATION

CEMENT TYPE (S): DOLOMITE CEMENT

SEDIMENTARY STRUCTURES: BEDDED, LAMINATED

ACCESSORY MINERALS: ORGANICS-03%

OTHER FEATURES: HIGH RECRYSTALLIZATION

FOSSILS: NO FOSSILS

Interval is comprised of beds of two distict colors/comp. of varying thicknesses. Additionally, there are dark gray-black laminations visible within sections of both colors. the darker beds generally have higher porosity (Intergranular and pinpoint vugs) and larger average grain size (fine).

969.5- 972.2 DOLOSTONE; YELLOWISH GRAY TO LIGHT OLIVE GRAY

02% POROSITY: INTERGRANULAR, PIN POINT VUGS

90-100% ALTERED; SUBHEDRAL

GRAIN SIZE: VERY FINE; RANGE: MICROCRYSTALLINE TO FINE

GOOD INDURATION

CEMENT TYPE(S): DOLOMITE CEMENT

SEDIMENTARY STRUCTURES: STREAKED

ACCESSORY MINERALS: ORGANICS-03%

OTHER FEATURES: HIGH RECRYSTALLIZATION

FOSSILS: NO FOSSILS

Organic streaking visible in vertical & horizontal

cross-section.

972.2- 975 DOLOSTONE; YELLOWISH GRAY TO DARK GRAYISH YELLOW

03% POROSITY: INTERGRANULAR, PIN POINT VUGS

90-100% ALTERED; SUBHEDRAL

GRAIN SIZE: MICROCRYSTALLINE

RANGE: MICROCRYSTALLINE TO FINE; GOOD INDURATION

CEMENT TYPE(S): DOLOMITE CEMENT

SEDIMENTARY STRUCTURES: BEDDED, LAMINATED

ACCESSORY MINERALS: ORGANICS-03%

OTHER FEATURES: HIGH RECRYSTALLIZATION FOSSILS: NO FOSSILS

Interval is comprised of beds of two distict colors/comp. of varying thicknesses. Additionally, there are dark gray-black laminations visible within sections of both colors. the darker beds generally have higher porosity (Intergranular and pinpoint vugs) and larger average grain size (fine).

975 - 977.5 DOLOSTONE; YELLOWISH GRAY TO LIGHT OLIVE GRAY
06% POROSITY: MOLDIC, PIN POINT VUGS, INTERGRANULAR
90-100% ALTERED; SUBHEDRAL
GRAIN SIZE: MICROCRYSTALLINE
RANGE: MICROCRYSTALLINE TO FINE; GOOD INDURATION
CEMENT TYPE(S): DOLOMITE CEMENT
OTHER FEATURES: HIGH RECRYSTALLIZATION
FOSSILS: FOSSIL MOLDS

Unable to id fossil molds due to high recrystalization.

Faint organic laminations; Weak reaction to HCl.

977.5- 978.2 DOLOSTONE; YELLOWISH GRAY TO LIGHT OLIVE BROWN
07% POROSITY: INTERGRANULAR, PIN POINT VUGS
50-90% ALTERED; SUBHEDRAL
GRAIN SIZE: FINE; RANGE: MICROCRYSTALLINE TO MEDIUM
MODERATE INDURATION
CEMENT TYPE(S): DOLOMITE CEMENT
ACCESSORY MINERALS: ORGANICS-03%
OTHER FEATURES: HIGH RECRYSTALLIZATION
FOSSILS: NO FOSSILS

- 978.2- 978.6 DOLOSTONE; YELLOWISH GRAY TO LIGHT OLIVE GRAY
 05% POROSITY: VUGULAR, INTERGRANULAR; 50-90% ALTERED
 SUBHEDRAL
 GRAIN SIZE: VERY FINE; RANGE: MICROCRYSTALLINE TO FINE
 MODERATE INDURATION
 CEMENT TYPE(S): DOLOMITE CEMENT
 SEDIMENTARY STRUCTURES: LAMINATED
 ACCESSORY MINERALS: ORGANICS-04%
 OTHER FEATURES: HIGH RECRYSTALLIZATION
 FOSSILS: NO FOSSILS
 Low effervescent reaction to HC1.
- 978.6- 979 DOLOSTONE; YELLOWISH GRAY TO LIGHT OLIVE GRAY
 10% POROSITY: INTERGRANULAR, PIN POINT VUGS
 50-90% ALTERED; SUBHEDRAL
 GRAIN SIZE: VERY FINE; RANGE: MICROCRYSTALLINE TO FINE
 MODERATE INDURATION
 CEMENT TYPE(S): DOLOMITE CEMENT
 SEDIMENTARY STRUCTURES: LAMINATED
 ACCESSORY MINERALS: ORGANICS-04%
 OTHER FEATURES: HIGH RECRYSTALLIZATION
 FOSSILS: NO FOSSILS
 Faint organic laminations.
- 979 980.5 DOLOSTONE; YELLOWISH GRAY TO LIGHT OLIVE GRAY
 02% POROSITY: VUGULAR, INTERGRANULAR, PIN POINT VUGS
 50-90% ALTERED; SUBHEDRAL
 GRAIN SIZE: MICROCRYSTALLINE; RANGE: VERY FINE TO MEDIUM
 GOOD INDURATION
 CEMENT TYPE(S): DOLOMITE CEMENT

ACCESSORY MINERALS: ORGANICS-02%

OTHER FEATURES: HIGH RECRYSTALLIZATION

FOSSILS: NO FOSSILS

980.5- 981 DOLOSTONE; YELLOWISH GRAY

03% POROSITY: MOLDIC, VUGULAR, PIN POINT VUGS

50-90% ALTERED; ANHEDRAL GRAIN SIZE: MICROCRYSTALLINE

RANGE: MICROCRYSTALLINE TO MICROCRYSTALLINE

GOOD INDURATION

CEMENT TYPE(S): DOLOMITE CEMENT ACCESSORY MINERALS: ORGANICS-01%

OTHER FEATURES: HIGH RECRYSTALLIZATION, FOSSILIFEROUS FOSSILS: FOSSIL MOLDS, BENTHIC FORAMINIFERA, MOLLUSKS Contains milliolids, gastropods, and Fabularia vaughani. Textural equivalent of wackestone; weak reaction to HCl.

981 - 983 DOLOSTONE; YELLOWISH GRAY

20% POROSITY: INTERGRANULAR, MOLDIC, PIN POINT VUGS

50-90% ALTERED; ANHEDRAL

GRAIN SIZE: MICROCRYSTALLINE

RANGE: MICROCRYSTALLINE TO VERY FINE; MODERATE INDURATION

CEMENT TYPE(S): DOLOMITE CEMENT

OTHER FEATURES: HIGH RECRYSTALLIZATION, FOSSILIFEROUS

FOSSILS: BENTHIC FORAMINIFERA, MOLLUSKS, ECHINOID, BRYOZOA

FOSSIL MOLDS

Textural equivalent of fossiliferous grainstone. Contains milliolids, unidentified echinoids and spines, pelecypods and gastropods. Weak reaction to HCl.

983 - 985 AS ABOVE

985 - 986.5 AS ABOVE

986.5- 988 DOLOSTONE; YELLOWISH GRAY

15% POROSITY: INTERGRANULAR, INTERCRYSTALLINE

PIN POINT VUGS; 50-90% ALTERED; SUBHEDRAL

GRAIN SIZE: MICROCRYSTALLINE

RANGE: MICROCRYSTALLINE TO VERY FINE; MODERATE INDURATION

CEMENT TYPE(S): DOLOMITE CEMENT ACCESSORY MINERALS: ORGANICS-01% OTHER FEATURES: FOSSILIFEROUS

FOSSILS: BENTHIC FORAMINIFERA, CONES, BRYOZOA, ECHINOID

MOLLUSKS

Porosity type also includes intragranular, vugular, and moldic. Contains milliolids, echinoid spines, Dictyconus americanus and Fabularia vaughani. Dictyconus occurs as a larger and sometimes flatter/oblate shaped cone than observed in a majority of upper sections of the A.P.

Textural equivalent of packstone/grainstone.

988 - 990 AS ABOVE

990 - 992 DOLOSTONE; YELLOWISH GRAY

15% POROSITY: INTERGRANULAR, INTERCRYSTALLINE PIN POINT VUGS; 50-90% ALTERED; SUBHEDRAL

GRAIN SIZE: MICROCRYSTALLINE

RANGE: MICROCRYSTALLINE TO VERY FINE; MODERATE INDURATION

CEMENT TYPE (S): DOLOMITE CEMENT ACCESSORY MINERALS: ORGANICS-02%

OTHER FEATURES: FOSSILIFEROUS, HIGH RECRYSTALLIZATION FOSSILS: BENTHIC FORAMINIFERA, CONES, BRYOZOA, ECHINOID

Porosity type also includes intragranular, vugular, and moldic. Contains milliolids, echinoid spines, Dictyconus americanus and Fabularia vaughani. Dictyconus occurs as a larger and sometimes flatter/oblate shaped cone than observed in a majority of upper sections of the A.P. Textural equivalent of packstone/grainstone.

992 - 994.2 AS ABOVE

994.2- 995.1 DOLOSTONE; YELLOWISH GRAY

05% POROSITY: MOLDIC, PIN POINT VUGS; 50-90% ALTERED SUBHEDRAL

GRAIN SIZE: MICROCRYSTALLINE

RANGE: MICROCRYSTALLINE TO VERY FINE; GOOD INDURATION

CEMENT TYPE(S): DOLOMITE CEMENT ACCESSORY MINERALS: ORGANICS-02%

OTHER FEATURES: HIGH RECRYSTALLIZATION

FOSSILS: BENTHIC FORAMINIFERA, CONES, RUDISTIDS, MOLLUSKS

FOSSIL MOLDS

Most fossils are molds and casts (little original fossil material); Contains Dictyconus americanus as well as the casts of fossils which have similar shape/size as Neolaganum dalli; Also contains gastropod casts.

995.1- 997 DOLOSTONE; YELLOWISH GRAY

15% POROSITY: INTERGRANULAR, INTERCRYSTALLINE PIN POINT VUGS; 50-90% ALTERED; SUBHEDRAL

GRAIN SIZE: MICROCRYSTALLINE

RANGE: MICROCRYSTALLINE TO VERY FINE; MODERATE INDURATION

CEMENT TYPE(S): DOLOMITE CEMENT

ACCESSORY MINERALS: ORGANICS-02%

OTHER FEATURES: HIGH RECRYSTALLIZATION, FOSSILIFEROUS FOSSILS: BENTHIC FORAMINIFERA, CONES, BRYOZOA, ECHINOID

MOLLUSKS

Porosity types also include intragranular, vugular, and moldic; Textural equivalent of fossiliferous grainstone Contains fossil molds, milliolids, echinoid spines Dictyconus americanus, and Fabularia vaughani.

997 - 1000 DOLOSTONE; YELLOWISH GRAY

> 10% POROSITY: INTERGRANULAR, INTERCRYSTALLINE INTRAGRANULAR; 50-90% ALTERED; SUBHEDRAL

GRAIN SIZE: MICROCRYSTALLINE

RANGE: MICROCRYSTALLINE TO MICROCRYSTALLINE

MODERATE INDURATION

CEMENT TYPE(S): DOLOMITE CEMENT, CLAY MATRIX

OTHER FEATURES: HIGH RECRYSTALLIZATION, CALCAREOUS

FOSSILIFEROUS, GRANULAR

FOSSILS: BENTHIC FORAMINIFERA

Contains milliolids, Dictyconus americanus, Fabularia vaughani, an possibly pellets, however, could be forams that can't be identified (due to recrystalization). Possibly permeable.

1000 - 1001.5 DOLOSTONE; YELLOWISH GRAY TO LIGHT OLIVE GRAY 05% POROSITY: MOLDIC, VUGULAR, PIN POINT VUGS 50-90% ALTERED; SUBHEDRAL

GRAIN SIZE: MICROCRYSTALLINE

RANGE: MICROCRYSTALLINE TO MEDIUM; GOOD INDURATION

CEMENT TYPE(S): DOLOMITE CEMENT

OTHER FEATURES: HIGH RECRYSTALLIZATION

FOSSILS: ECHINOID, FOSSIL MOLDS

Contains echinoid spines, Pelecypod molds and/or casts Dolomitic alteration increases towards bottom of interval.

1001.5- 1004.2 DOLOSTONE; LIGHT OLIVE GRAY TO MODERATE OLIVE BROWN
10% POROSITY: INTERCRYSTALLINE; 50-90% ALTERED; SUBHEDRAL
GRAIN SIZE: FINE; RANGE: MICROCRYSTALLINE TO FINE
POOR INDURATION
CEMENT TYPE(S): DOLOMITE CEMENT, ORGANIC MATRIX
SEDIMENTARY STRUCTURES: STREAKED
ACCESSORY MINERALS: ORGANICS-10%
Organics occur primarily as clay and silt sized particles
also occurs concentrated as organic streaking.

1004.2- 1007 DOLOSTONE; LIGHT OLIVE GRAY TO OLIVE GRAY
01% POROSITY: MOLDIC, VUGULAR, PIN POINT VUGS
90-100% ALTERED; SUBHEDRAL
GRAIN SIZE: VERY FINE
RANGE: MICROCRYSTALLINE TO VERY COARSE; GOOD INDURATION
CEMENT TYPE(S): DOLOMITE CEMENT, ORGANIC MATRIX
SEDIMENTARY STRUCTURES: STREAKED, LAMINATED
ACCESSORY MINERALS: ORGANICS-05%

Organic streaking and laminations present.

FOSSILS: FOSSIL MOLDS

1007 - 1010.2 AS ABOVE

1010.2- 1011.5 WACKESTONE; YELLOWISH GRAY TO LIGHT OLIVE GRAY
05% POROSITY: INTERCRYSTALLINE
GRAIN TYPE: SKELETAL, SKELTAL CAST
30% ALLOCHEMICAL CONSTITUENTS
GRAIN SIZE: FINE; RANGE: VERY FINE TO MEDIUM
MODERATE INDURATION
CEMENT TYPE(S): CALCILUTITE MATRIX, DOLOMITE CEMENT
ORGANIC MATRIX
ACCESSORY MINERALS: ORGANICS-20%, CLAY-03%
OTHER FEATURES: DOLOMITIC
FOSSILS: FOSSIL FRAGMENTS
Unable to identify skeletal fragments. 1% green clay.

1011.5- 1013 WACKESTONE; YELLOWISH GRAY
05% POROSITY: INTERCRYSTALLINE
GRAIN TYPE: SKELETAL, SKELTAL CAST
30% ALLOCHEMICAL CONSTITUENTS
GRAIN SIZE: MEDIUM; RANGE: VERY FINE TO GRAVEL
MODERATE INDURATION
CEMENT TYPE(S): CALCILUTITE MATRIX, DOLOMITE CEMENT
ORGANIC MATRIX
ACCESSORY MINERALS: ORGANICS-15%, CLAY-02%
OTHER FEATURES: DOLOMITIC
FOSSILS: FOSSIL FRAGMENTS, MOLLUSKS, ECHINOID, BRYOZOA
Contains pelecypods, echinoid spines, and recrystalized echinoids.

Unable to identify skeletal fragments. 1% green clay.

1015 - 1017.5 CLAY; YELLOWISH GRAY
05% POROSITY: INTERGRANULAR; MODERATE INDURATION
CEMENT TYPE(S): CALCILUTITE MATRIX, DOLOMITE CEMENT
ORGANIC MATRIX
ACCESSORY MINERALS: ORGANICS-10%, CLAY-02%
OTHER FEATURES: DOLOMITIC
FOSSILS: FOSSIL FRAGMENTS

1017.5- 1019.3 DOLOSTONE; YELLOWISH GRAY

02% POROSITY: PIN POINT VUGS, INTERCRYSTALLINE
50-90% ALTERED; SUBHEDRAL
GRAIN SIZE: FINE; RANGE: MICROCRYSTALLINE TO MEDIUM
MODERATE INDURATION
CEMENT TYPE(S): DOLOMITE CEMENT
ACCESSORY MINERALS: ORGANICS-02%
OTHER FEATURES: CALCAREOUS, HIGH RECRYSTALLIZATION
FOSSILS: BENTHIC FORAMINIFERA, BRYOZOA, MILIOLIDS
Only a few identifiable fossils due to recrystalization.

1019.3- 1020

DOLOSTONE; LIGHT OLIVE GRAY TO DARK GRAYISH YELLOW
10% POROSITY: INTERCRYSTALLINE, PIN POINT VUGS, VUGULAR
50-90% ALTERED; SUBHEDRAL
GRAIN SIZE: FINE; RANGE: MICROCRYSTALLINE TO MEDIUM
MODERATE INDURATION
CEMENT TYPE(S): DOLOMITE CEMENT
ACCESSORY MINERALS: ORGANICS-05%
OTHER FEATURES: HIGH RECRYSTALLIZATION
FOSSILS: NO FOSSILS
Induration color and crystal size is variable throughout
interval; Induration varies from poor to good; however
these properties very too randomly to define.

1020 - 1022.5 DOLOSTONE; YELLOWISH GRAY TO LIGHT OLIVE GRAY
03% POROSITY: PIN POINT VUGS, VUGULAR, INTERCRYSTALLINE
90-100% ALTERED; SUBHEDRAL
GRAIN SIZE: FINE; RANGE: MICROCRYSTALLINE TO FINE
GOOD INDURATION
CEMENT TYPE(S): DOLOMITE CEMENT
SEDIMENTARY STRUCTURES: STREAKED, LAMINATED
ACCESSORY MINERALS: ORGANICS-04%
OTHER FEATURES: HIGH RECRYSTALLIZATION
FOSSILS: FOSSIL MOLDS
Organic streaking and faint laminations present. Some vugs
may be moldic, however, unable to identify. Some small
sections of higher wethering/possible compositional
differences, where most of intergranular and vugular
porosity occurs.

1022.5- 1025 AS ABOVE

1025 - 1030 AS ABOVE

1030 - 1031.1 CHERT; LIGHT OLIVE GRAY
10% POROSITY: INTERGRANULAR, INTRAGRANULAR
FOSSILS: NO FOSSILS
Broken into pebble sized fragments. Can not determine if sample is a natural gravel or broken up during drilling.

1031.1- 1033.2 DOLOSTONE; YELLOWISH GRAY TO DARK GRAYISH YELLOW

01% POROSITY: PIN POINT VUGS, INTERCRYSTALLINE INTERGRANULAR; 90-100% ALTERED; SUBHEDRAL GRAIN SIZE: VERY FINE; RANGE: MICROCRYSTALLINE TO FINE GOOD INDURATION
CEMENT TYPE(S): DOLOMITE CEMENT
ACCESSORY MINERALS: ORGANICS-01%
OTHER FEATURES: HIGH RECRYSTALLIZATION, SPECKLED FOSSILS: FOSSIL FRAGMENTS
Unable to identify possible molds; Organics occur as fine organic speckles.

- 1033.2- 1035.5 CHERT; LIGHT OLIVE GRAY
 10% POROSITY: INTERGRANULAR, INTRAGRANULAR
 FOSSILS: NO FOSSILS
 Broken into pebble sized fragments. Can not determine if sample is a natural gravel or broken up during drilling.
- 1035.5- 1039.7 DOLOSTONE; YELLOWISH GRAY TO DARK GRAYISH YELLOW
 03% POROSITY: PIN POINT VUGS, INTERCRYSTALLINE, FRACTURE
 50-90% ALTERED; SUBHEDRAL
 GRAIN SIZE: VERY FINE
 RANGE: MICROCRYSTALLINE TO VERY FINE; MODERATE INDURATION
 CEMENT TYPE(S): DOLOMITE CEMENT
 ACCESSORY MINERALS: ORGANICS-01%
 FOSSILS: NO FOSSILS
 Unable to identify possible molds; Organics occur as fine
 organic speckles. Sample interval is fractured and broken
 into sections of core and large gravel. Porosity is estimated on interpretation of fracturing and break-up
 resulting from drilling process with the understanding that
 rocks structural integrety may have been compromised by
- 1039.7- 1041.5 CHERT; LIGHT OLIVE GRAY
 10% POROSITY: INTERGRANULAR, INTRAGRANULAR
 FOSSILS: NO FOSSILS
 Broken into pebble sized fragments. Can not determine if sample is a natural gravel or broken up during drilling.

fracturing, dissolution and other karst features.

- 1041.5- 1045 DOLOSTONE; YELLOWISH GRAY TO DARK GRAYISH YELLOW
 07% POROSITY: VUGULAR, INTERCRYSTALLINE, PIN POINT VUGS
 90-100% ALTERED; SUBHEDRAL
 GRAIN SIZE: VERY FINE; RANGE: MICROCRYSTALLINE TO FINE
 MODERATE INDURATION
 CEMENT TYPE(S): DOLOMITE CEMENT
 ACCESSORY MINERALS: ORGANICS-01%, CHERT-02%
 FOSSILS: FOSSIL MOLDS
 Chert estimate is based mostly on occurance of one large nodule with smaller nodules only comprising 1% or less.
 Contains poorly preserved unidentifiable molds.
- 1045 1047

 DOLOSTONE; YELLOWISH GRAY
 10% POROSITY: VUGULAR, INTERCRYSTALLINE, PIN POINT VUGS
 50-90% ALTERED; SUBHEDRAL
 GRAIN SIZE: VERY FINE; RANGE: MICROCRYSTALLINE TO COARSE
 GOOD INDURATION
 CEMENT TYPE(S): DOLOMITE CEMENT
 ACCESSORY MINERALS: ORGANICS-01%
 OTHER FEATURES: HIGH RECRYSTALLIZATION
 FOSSILS: FOSSIL MOLDS

Contains euhedral dolomite crystals in vugs. Possible molds (unidentifiable)

1047 - 1050 AS ABOVE

1050 - 1052.7 DOLOSTONE; YELLOWISH GRAY TO DARK GRAYISH YELLOW
03% POROSITY: MOLDIC, PIN POINT VUGS, INTERCRYSTALLINE
50-90% ALTERED; ANHEDRAL
GRAIN SIZE: MICROCRYSTALLINE
RANGE: MICROCRYSTALLINE TO VERY FINE; MODERATE INDURATION
CEMENT TYPE(S): DOLOMITE CEMENT
OTHER FEATURES: HIGH RECRYSTALLIZATION, FOSSILIFEROUS
FOSSILS: FOSSIL MOLDS, MOLLUSKS, BENTHIC FORAMINIFERA
ECHINOID, BRYOZOA
Contains milliolid, gastropod, echinoid spine, and
pelecypod molds and casts.

1052.7- 1054.3 DOLOSTONE; YELLOWISH GRAY
04% POROSITY: MOLDIC, PIN POINT VUGS, INTERCRYSTALLINE
50-90% ALTERED; ANHEDRAL
GRAIN SIZE: MICROCRYSTALLINE
RANGE: MICROCRYSTALLINE TO VERY FINE; MODERATE INDURATION
CEMENT TYPE(S): DOLOMITE CEMENT
OTHER FEATURES: HIGH RECRYSTALLIZATION, FOSSILIFEROUS
FOSSILS: FOSSIL MOLDS, MOLLUSKS, BENTHIC FORAMINIFERA
ECHINOID, BRYOZOA
Contains milliolid, gastropod, echinoid spine, and
pelecypod molds and casts.

1054.3- 1056

PACKSTONE; YELLOWISH GRAY

05% POROSITY: INTERGRANULAR, MOLDIC, PIN POINT VUGS
GRAIN TYPE: SKELTAL CAST, SKELETAL, PELLET

60% ALLOCHEMICAL CONSTITUENTS
GRAIN SIZE: MEDIUM; RANGE: VERY FINE TO VERY COARSE
MODERATE INDURATION
CEMENT TYPE(S): CALCILUTITE MATRIX, DOLOMITE CEMENT
OTHER FEATURES: DOLOMITIC, FOSSILIFEROUS
FOSSILS: BENTHIC FORAMINIFERA, FOSSIL MOLDS, MOLLUSKS
BRYOZOA, FOSSIL FRAGMENTS
Milliolids, fabularia vaughani and gastropods present.

1056 - 1058 AS ABOVE

1058 - 1061 AS ABOVE

1061 - 1063.5 DOLOSTONE; YELLOWISH GRAY

05% POROSITY: INTERGRANULAR, MOLDIC, PIN POINT VUGS
50-90% ALTERED; ANHEDRAL
GRAIN SIZE: MICROCRYSTALLINE
RANGE: MICROCRYSTALLINE TO VERY FINE; MODERATE INDURATION
CEMENT TYPE(S): DOLOMITE CEMENT, CALCILUTITE MATRIX
OTHER FEATURES: CALCAREOUS, FOSSILIFEROUS
FOSSILS: BENTHIC FORAMINIFERA, FOSSIL MOLDS, MOLLUSKS
BRYOZOA, FOSSIL FRAGMENTS
Milliolids, fabularia vaughani and gastropods present.
Sample looks very similar to previous interval but reacts
slightly less to HCl and alizarin, fresh surface is very
slightly darker.

1063.5- 1065 PACKSTONE; YELLOWISH GRAY

07% POROSITY: INTERGRANULAR, MOLDIC, PIN POINT VUGS GRAIN TYPE: SKELTAL CAST, SKELETAL, PELLET 80% ALLOCHEMICAL CONSTITUENTS
GRAIN SIZE: MEDIUM; RANGE: VERY FINE TO GRANULE MODERATE INDURATION
CEMENT TYPE(S): CALCILUTITE MATRIX, DOLOMITE CEMENT OTHER FEATURES: DOLOMITIC, FOSSILIFEROUS FOSSILS: BENTHIC FORAMINIFERA, FOSSIL MOLDS, MOLLUSKS ECHINOID
Milliolids, pelecypods, gastropods, echinoid spines, and vugs present.

slightly less to HCl and alizarin, fresh surface is very

- DOLOSTONE; YELLOWISH GRAY

 05% POROSITY: INTERGRANULAR, MOLDIC, PIN POINT VUGS
 50-90% ALTERED; ANHEDRAL
 GRAIN SIZE: MICROCRYSTALLINE
 RANGE: MICROCRYSTALLINE TO VERY FINE; MODERATE INDURATION
 CEMENT TYPE(S): DOLOMITE CEMENT, CALCILUTITE MATRIX
 OTHER FEATURES: CALCAREOUS, FOSSILIFEROUS
 FOSSILS: BENTHIC FORAMINIFERA, FOSSIL MOLDS, MOLLUSKS
 ECHINOID
 Milliolids, fabularia vaughani and gastropods present.
 Sample looks very similar to previous interval but reacts
- 1068 1070 DOLOSTONE; YELLOWISH GRAY
 05% POROSITY: MOLDIC, VUGULAR, INTERGRANULAR
 50-90% ALTERED; SUBHEDRAL
 GRAIN SIZE: MICROCRYSTALLINE
 RANGE: MICROCRYSTALLINE TO VERY FINE; GOOD INDURATION
 CEMENT TYPE(S): DOLOMITE CEMENT, CALCILUTITE MATRIX
 OTHER FEATURES: CALCAREOUS, FOSSILIFEROUS
 FOSSILS: BENTHIC FORAMINIFERA, FOSSIL MOLDS, MOLLUSKS
 ECHINOID
 Milliolids, pelecypods, gastropods, echinoid spines, and
 vugs present.

slightly darker.

- 1070 1072.5 DOLOSTONE; YELLOWISH GRAY
 06% POROSITY: MOLDIC, INTERGRANULAR, VUGULAR
 50-90% ALTERED; SUBHEDRAL
 GRAIN SIZE: MICROCRYSTALLINE
 RANGE: MICROCRYSTALLINE TO VERY FINE; MODERATE INDURATION
 CEMENT TYPE(S): DOLOMITE CEMENT, CALCILUTITE MATRIX
 OTHER FEATURES: CALCAREOUS, FOSSILIFEROUS
 FOSSILS: BENTHIC FORAMINIFERA, FOSSIL MOLDS, MOLLUSKS
 ECHINOID
 Milliolids, pelecypods, gastropods, echinoid spines, and
 vugs present.
- PACKSTONE; YELLOWISH GRAY

 07% POROSITY: INTERGRANULAR, MOLDIC, PIN POINT VUGS
 GRAIN TYPE: SKELTAL CAST, SKELETAL, PELLET

 85% ALLOCHEMICAL CONSTITUENTS
 GRAIN SIZE: MEDIUM; RANGE: VERY FINE TO GRAVEL
 MODERATE INDURATION
 CEMENT TYPE(S): CALCILUTITE MATRIX, DOLOMITE CEMENT
 OTHER FEATURES: DOLOMITIC, FOSSILIFEROUS
 FOSSILS: BENTHIC FORAMINIFERA, FOSSIL MOLDS, MOLLUSKS
 BRYOZOA, CORAL

Milliolids, pelecypods, gastropods, echinoid spines, and vugs present.

1075 - 1076.3 AS ABOVE

1076.3- 1080 PACKSTONE; YELLOWISH GRAY
07% POROSITY: MOLDIC, INTERGRANULAR, PIN POINT VUGS
GRAIN TYPE: SKELTAL CAST, SKELETAL, PELLET
85% ALLOCHEMICAL CONSTITUENTS
GRAIN SIZE: MEDIUM; RANGE: VERY FINE TO GRAVEL
MODERATE INDURATION
CEMENT TYPE(S): CALCILUTITE MATRIX, DOLOMITE CEMENT
OTHER FEATURES: DOLOMITIC, FOSSILIFEROUS
FOSSILS: BENTHIC FORAMINIFERA, FOSSIL MOLDS, MOLLUSKS
BRYOZOA, CORAL
Milliolids, pelecypods, gastropods, echinoid spines, and
vugs present. Appear slightly more dolomitic (less
response to HCl and alizarin, darker and more indurated).

1080 - 1082.5 AS ABOVE

1082.5- 1083.6 PACKSTONE; YELLOWISH GRAY
05% POROSITY: MOLDIC, PIN POINT VUGS, INTERGRANULAR
GRAIN TYPE: SKELTAL CAST, SKELETAL, PELLET
70% ALLOCHEMICAL CONSTITUENTS
GRAIN SIZE: MEDIUM; RANGE: VERY FINE TO GRAVEL
MODERATE INDURATION
CEMENT TYPE(S): CALCILUTITE MATRIX, DOLOMITE CEMENT
OTHER FEATURES: DOLOMITIC, FOSSILIFEROUS
FOSSILS: BENTHIC FORAMINIFERA, FOSSIL MOLDS, MOLLUSKS
BRYOZOA, CORAL
Milliolids

- 1083.6- 1085.7 PACKSTONE; YELLOWISH GRAY TO GRAYISH ORANGE
 10% POROSITY: MOLDIC, VUGULAR, INTERGRANULAR
 GRAIN TYPE: SKELTAL CAST, SKELETAL, PELLET
 85% ALLOCHEMICAL CONSTITUENTS
 GRAIN SIZE: MEDIUM; RANGE: VERY FINE TO GRAVEL
 MODERATE INDURATION
 CEMENT TYPE(S): CALCILUTITE MATRIX, DOLOMITE CEMENT
 OTHER FEATURES: DOLOMITIC, FOSSILIFEROUS
 FOSSILS: BENTHIC FORAMINIFERA, FOSSIL MOLDS, MOLLUSKS
 BRYOZOA, CORAL
 Milliolids, pelecypods, and gastropods present. Dolomite
 concentrations varies randomly throughout interval, in some
 sections appears to approach 50%.
- 1085.7- 1086.8 DOLOSTONE; YELLOWISH GRAY

 02% POROSITY: PIN POINT VUGS, VUGULAR, MOLDIC

 50-90% ALTERED; ANHEDRAL

 GRAIN SIZE: MICROCRYSTALLINE

 RANGE: MICROCRYSTALLINE TO VERY FINE; GOOD INDURATION

 CEMENT TYPE(S): DOLOMITE CEMENT, CALCILUTITE MATRIX

 OTHER FEATURES: CALCAREOUS, HIGH RECRYSTALLIZATION

 FOSSILS: FOSSIL MOLDS

 Unable to identify fossil molds due to recrystalization.
- 1086.8- 1090.2 DOLOSTONE; YELLOWISH GRAY TO DARK GRAYISH YELLOW
 15% POROSITY: INTERGRANULAR, PIN POINT VUGS, VUGULAR
 90-100% ALTERED; SUBHEDRAL

GRAIN SIZE: MEDIUM; RANGE: MICROCRYSTALLINE TO COARSE POOR INDURATION

CEMENT TYPE(S): DOLOMITE CEMENT

OTHER FEATURES: SUCROSIC, HIGH RECRYSTALLIZATION

FOSSILS: NO FOSSILS

FOSSILS: NO FOSSILS

Induration varies randomly throughout interval.

1090.2- 1092 DOLOSTONE; YELLOWISH GRAY TO DARK GRAYISH YELLOW
03% POROSITY: PIN POINT VUGS, INTERCRYSTALLINE
90-100% ALTERED; SUBHEDRAL
GRAIN SIZE: VERY FINE; RANGE: MICROCRYSTALLINE TO FINE
MODERATE INDURATION
CEMENT TYPE(S): DOLOMITE CEMENT
OTHER FEATURES: SUCROSIC, HIGH RECRYSTALLIZATION

1092 - 1093.9 DOLOSTONE; YELLOWISH GRAY
01% POROSITY: PIN POINT VUGS, INTERCRYSTALLINE, VUGULAR
90-100% ALTERED; SUBHEDRAL
GRAIN SIZE: VERY FINE; RANGE: MICROCRYSTALLINE TO MEDIUM
GOOD INDURATION
CEMENT TYPE(S): DOLOMITE CEMENT
FOSSILS: NO FOSSILS
Coarser (medium) dolomite crystal size is found in vugs.

1093.9- 1095.5 DOLOSTONE; YELLOWISH GRAY TO DARK GRAYISH YELLOW
20% POROSITY: VUGULAR, INTERCRYSTALLINE, PIN POINT VUGS
50-90% ALTERED; SUBHEDRAL
GRAIN SIZE: FINE; RANGE: MICROCRYSTALLINE TO COARSE
MODERATE INDURATION
CEMENT TYPE(S): DOLOMITE CEMENT
OTHER FEATURES: HIGH RECRYSTALLIZATION

1097.4- 1100.5 DOLOSTONE; YELLOWISH GRAY
04% POROSITY: VUGULAR, PIN POINT VUGS, INTERCRYSTALLINE
90-100% ALTERED; SUBHEDRAL
GRAIN SIZE: VERY FINE; RANGE: MICROCRYSTALLINE TO MEDIUM
GOOD INDURATION
CEMENT TYPE(S): DOLOMITE CEMENT
OTHER FEATURES: SUCROSIC, HIGH RECRYSTALLIZATION
Higher vug porosity than previous interval.

1100.5- 1103 DOLOSTONE; YELLOWISH GRAY
06% POROSITY: INTERCRYSTALLINE, VUGULAR, MOLDIC
90-100% ALTERED; SUBHEDRAL
GRAIN SIZE: VERY FINE; RANGE: MICROCRYSTALLINE TO FINE
GOOD INDURATION
CEMENT TYPE(S): DOLOMITE CEMENT
OTHER FEATURES: HIGH RECRYSTALLIZATION
FOSSILS: FOSSIL MOLDS, MOLLUSKS

High recrystalization makes it difficult to identify possible molds and casts. Pelecypod and gastropod molds and casts present. Some sections are closer to high dolomitic alteration.

1103 - 1105 PACKSTONE; YELLOWISH GRAY

06% POROSITY: INTERGRANULAR, MOLDIC, PIN POINT VUGS GRAIN TYPE: SKELTAL CAST, SKELETAL, CRYSTALS 70% ALLOCHEMICAL CONSTITUENTS

GRAIN SIZE: MEDIUM; RANGE: MICROCRYSTALLINE TO COARSE MODERATE INDURATION

CEMENT TYPE(S): CALCILUTITE MATRIX, DOLOMITE CEMENT OTHER FEATURES: DOLOMITIC, FOSSILIFEROUS

MEDIUM RECRYSTALLIZATION

FOSSILS: FOSSIL MOLDS, MOLLUSKS, BENTHIC FORAMINIFERA BRYOZOA

Milliolids, pelecypods, and gastropods present.

1105 - 1107.5 AS ABOVE

1107.5- 1110 AS ABOVE

1110 - 1112 DOLOSTONE; YELLOWISH GRAY

04% POROSITY: INTERGRANULAR, MOLDIC, PIN POINT VUGS

50-90% ALTERED; SUBHEDRAL

GRAIN SIZE: MICROCRYSTALLINE

RANGE: MICROCRYSTALLINE TO VERY FINE; MODERATE INDURATION

CEMENT TYPE(S): DOLOMITE CEMENT, CALCILUTITE MATRIX

OTHER FEATURES: CALCAREOUS, FOSSILIFEROUS

HIGH RECRYSTALLIZATION, SUCROSIC

FOSSILS: FOSSIL MOLDS, MOLLUSKS, BENTHIC FORAMINIFERA

BRYOZOA

Milliolids, pelecypods, and gastropods present.

1112 - 1113.1 DOLOSTONE; YELLOWISH GRAY

05% POROSITY: INTERGRANULAR, MOLDIC, PIN POINT VUGS 50-90% ALTERED; SUBHEDRAL

GRAIN SIZE: MICROCRYSTALLINE

RANGE: MICROCRYSTALLINE TO VERY FINE; MODERATE INDURATION

CEMENT TYPE(S): DOLOMITE CEMENT, CALCILUTITE MATRIX

ACCESSORY MINERALS: CALCILUTITE-40%

OTHER FEATURES: CALCAREOUS, FOSSILIFEROUS

HIGH RECRYSTALLIZATION, SUCROSIC

FOSSILS: FOSSIL MOLDS, MOLLUSKS, BENTHIC FORAMINIFERA

BRYOZOA

Some sections which are more weathered show less visable dolomitic alteration crystals and may not be >50% dolomite.

1113.1- 1115 DOLOSTONE; YELLOWISH GRAY

04% POROSITY: INTERGRANULAR, MOLDIC, PIN POINT VUGS

50-90% ALTERED; SUBHEDRAL

GRAIN SIZE: MICROCRYSTALLINE

RANGE: MICROCRYSTALLINE TO VERY FINE; MODERATE INDURATION

CEMENT TYPE(S): DOLOMITE CEMENT, CALCILUTITE MATRIX

ACCESSORY MINERALS: CALCILUTITE-10%

OTHER FEATURES: CALCAREOUS, HIGH RECRYSTALLIZATION

SUCROSIC

FOSSILS: FOSSIL MOLDS, MOLLUSKS, BENTHIC FORAMINIFERA

BRYOZOA

Milliolids, pelecypods, and gastropods present.

1115 - 1117.4 DOLOSTONE; YELLOWISH GRAY
06% POROSITY: MOLDIC, INTERCRYSTALLINE, INTERGRANULAR
50-90% ALTERED; SUBHEDRAL
GRAIN SIZE: FINE; RANGE: MICROCRYSTALLINE TO MEDIUM
MODERATE INDURATION
CEMENT TYPE(S): DOLOMITE CEMENT
ACCESSORY MINERALS: ORGANICS-01%
OTHER FEATURES: CALCAREOUS, HIGH RECRYSTALLIZATION
SPECKLED, SUCROSIC

FOSSILS: FOSSIL FRAGMENTS, MOLLUSKS Faint organic speckling, mollusk (pelecypod & gastropod) molds present.

- 1117.4- 1119.4 DOLOSTONE; YELLOWISH GRAY TO DARK GRAYISH YELLOW
 10% POROSITY: MOLDIC, INTERCRYSTALLINE, INTERGRANULAR
 50-90% ALTERED; SUBHEDRAL
 GRAIN SIZE: FINE; RANGE: MICROCRYSTALLINE TO FINE
 MODERATE INDURATION
 CEMENT TYPE(S): DOLOMITE CEMENT
 ACCESSORY MINERALS: ORGANICS-01%
 OTHER FEATURES: HIGH RECRYSTALLIZATION, SUCROSIC
 CALCAREOUS
 FOSSILS: FOSSIL FRAGMENTS, FOSSIL MOLDS
- 1119.4- 1120 DOLOSTONE; YELLOWISH GRAY TO DARK GRAYISH YELLOW
 15% POROSITY: INTERCRYSTALLINE, VUGULAR, INTERGRANULAR
 50-90% ALTERED; SUBHEDRAL
 GRAIN SIZE: FINE; RANGE: MICROCRYSTALLINE TO COARSE
 POOR INDURATION
 CEMENT TYPE(S): DOLOMITE CEMENT
 ACCESSORY MINERALS: ORGANICS-01%
 OTHER FEATURES: HIGH RECRYSTALLIZATION, SUCROSIC
 CALCAREOUS
 FOSSILS: FOSSIL FRAGMENTS, FOSSIL MOLDS
 Faint organic speckling, mollusk (pelecypod & gastropod)
 molds present; Moldic porosity.
- 1120 1121 DOLOSTONE; YELLOWISH GRAY TO DARK GRAYISH YELLOW
 05% POROSITY: INTERCRYSTALLINE, VUGULAR, INTERGRANULAR
 50-90% ALTERED; SUBHEDRAL
 GRAIN SIZE: FINE; RANGE: MICROCRYSTALLINE TO MEDIUM
 MODERATE INDURATION
 CEMENT TYPE(S): DOLOMITE CEMENT
 ACCESSORY MINERALS: ORGANICS-01%
 OTHER FEATURES: HIGH RECRYSTALLIZATION, SUCROSIC
 CALCAREOUS
 FOSSILS: FOSSIL FRAGMENTS, FOSSIL MOLDS, MOLLUSKS
 Faint organic speckling, mollusk (pelecypod & gastropod)
 molds present; Moldic porosity.
- 1121 1122.5 DOLOSTONE; YELLOWISH GRAY TO DARK GRAYISH YELLOW
 20% POROSITY: INTERCRYSTALLINE, INTERGRANULAR
 PIN POINT VUGS; 90-100% ALTERED; SUBHEDRAL
 GRAIN SIZE: FINE; RANGE: MICROCRYSTALLINE TO COARSE
 POOR INDURATION
 CEMENT TYPE(S): DOLOMITE CEMENT
 SEDIMENTARY STRUCTURES: LAMINATED
 ACCESSORY MINERALS: ORGANICS-04%
 OTHER FEATURES: HIGH RECRYSTALLIZATION, SUCROSIC

FOSSILS: FOSSIL FRAGMENTS
Organic laminations in top 5"; Unidentifiable fossil fragments are minor constituent (2%)

1122.5- 1125 DOLOSTONE; YELLOWISH GRAY TO DARK GRAYISH YELLOW 07% POROSITY: INTERCRYSTALLINE, INTERGRANULAR, VUGULAR 90-100% ALTERED; SUBHEDRAL GRAIN SIZE: MICROCRYSTALLINE RANGE: MICROCRYSTALLINE TO MEDIUM; GOOD INDURATION CEMENT TYPE(S): DOLOMITE CEMENT ACCESSORY MINERALS: ORGANICS-01% FOSSILS: FOSSIL FRAGMENTS Induratin varies, however, majority of ample has good induration.

1125 - 1127.3 AS ABOVE

1127.3- 1128.1 DOLOSTONE; YELLOWISH GRAY TO DARK GRAYISH YELLOW
15% POROSITY: INTERCRYSTALLINE, INTERGRANULAR
PIN POINT VUGS; 90-100% ALTERED; SUBHEDRAL
GRAIN SIZE: MEDIUM; RANGE: MICROCRYSTALLINE TO COARSE
MODERATE INDURATION
CEMENT TYPE(S): DOLOMITE CEMENT
ACCESSORY MINERALS: ORGANICS-02%
OTHER FEATURES: HIGH RECRYSTALLIZATION
FOSSILS: FOSSIL FRAGMENTS
Unable to identify fossils due to high recrystalization
Organic laminations present.

1128.1- 1130 DOLOSTONE; YELLOWISH GRAY
02% POROSITY: INTERCRYSTALLINE, PIN POINT VUGS
50-90% ALTERED; SUBHEDRAL
GRAIN SIZE: MICROCRYSTALLINE
RANGE: MICROCRYSTALLINE TO MEDIUM; GOOD INDURATION
CEMENT TYPE(S): DOLOMITE CEMENT, CALCILUTITE MATRIX
SPARRY CALCITE CEMENT
ACCESSORY MINERALS: ORGANICS-01%
OTHER FEATURES: CALCAREOUS
FOSSILS: FOSSIL FRAGMENTS
Unable to identify fossils due to high recrystalization
Organic laminations present. Weak reaction to HCl and
alizarin but enough to interpret dolomitic alteration as
less than complete.

1130 - 1132 DOLOSTONE; YELLOWISH GRAY
04% POROSITY: PIN POINT VUGS, INTERCRYSTALLINE
50-90% ALTERED; SUBHEDRAL
GRAIN SIZE: MICROCRYSTALLINE
RANGE: MICROCRYSTALLINE TO MEDIUM; GOOD INDURATION
CEMENT TYPE(S): DOLOMITE CEMENT, CALCILUTITE MATRIX
SPARRY CALCITE CEMENT
ACCESSORY MINERALS: ORGANICS-01%
OTHER FEATURES: CALCAREOUS
FOSSILS: FOSSIL FRAGMENTS
Unable to identify fossils due to high recrystalization
Organic laminations present. Weak reaction to HCl and
alizarin but enough to interpret dolomitic alteration as less than complete.

1132 - 1133.8 DOLOSTONE; YELLOWISH GRAY

02% POROSITY: PIN POINT VUGS, INTERCRYSTALLINE 50-90% ALTERED; SUBHEDRAL GRAIN SIZE: MICROCRYSTALLINE RANGE: MICROCRYSTALLINE TO MEDIUM; GOOD INDURATION

CEMENT TYPE(S): DOLOMITE CEMENT, CALCILUTITE MATRIX SPARRY CALCITE CEMENT OTHER FEATURES: CALCAREOUS

FOSSILS: FOSSIL FRAGMENTS, ECHINOID

Unable to identify fossils due to high recrystalization One cast identified as dorsal echinoid. Organic laminations present. Weak reaction to HCl and alizarin but enough to interpret dolomitic alteration as less than complete.

1133.8- 1135.7 DOLOSTONE; YELLOWISH GRAY

04% POROSITY: INTERGRANULAR, MOLDIC, INTERCRYSTALLINE 50-90% ALTERED; SUBHEDRAL GRAIN SIZE: MICROCRYSTALLINE RANGE: MICROCRYSTALLINE TO VERY FINE; GOOD INDURATION

CEMENT TYPE(S): DOLOMITE CEMENT, CALCILUTITE MATRIX ACCESSORY MINERALS: ORGANICS-01% OTHER FEATURES: CALCAREOUS, FOSSILIFEROUS

FOSSILS: MOLLUSKS, BRYOZOA, ECHINOID, FOSSIL MOLDS FOSSIL FRAGMENTS

Cotains recrystalized allochems which appear to be forams however, they are not identifiable. Textural equivalent of fossiliferous packstone-grainstone.

1135.7- 1137.3 DOLOSTONE; YELLOWISH GRAY

03% POROSITY: VUGULAR, MOLDIC, PIN POINT VUGS 50-90% ALTERED; SUBHEDRAL

GRAIN SIZE: MICROCRYSTALLINE

RANGE: MICROCRYSTALLINE TO VERY FINE; GOOD INDURATION CEMENT TYPE(S): DOLOMITE CEMENT, CALCILUTITE MATRIX SPARRY CALCITE CEMENT

SEDIMENTARY STRUCTURES: BIOTURBATED

OTHER FEATURES: CALCAREOUS, HIGH RECRYSTALLIZATION FOSSILS: BENTHIC FORAMINIFERA, ECHINOID, BRYOZOA, MOLLUSKS

Trace pyrite; milliolids; Zones of high fossil content interpreted from bioturbation.

1137.3- 1140 DOLOSTONE; YELLOWISH GRAY

FOSSIL MOLDS

04% POROSITY: INTERGRANULAR, PIN POINT VUGS INTERCRYSTALLINE; 50-90% ALTERED; SUBHEDRAL GRAIN SIZE: MICROCRYSTALLINE RANGE: MICROCRYSTALLINE TO VERY FINE; MODERATE INDURATION CEMENT TYPE(S): DOLOMITE CEMENT, CALCILUTITE MATRIX SPARRY CALCITE CEMENT OTHER FEATURES: CALCAREOUS

FOSSILS: BRYOZOA, BENTHIC FORAMINIFERA Possible amphistegina, milliolids, and coral.

1140 - 1145 AS ABOVE

1145 - 1146.2 DOLOSTONE; YELLOWISH GRAY TO DARK GRAYISH YELLOW 10% POROSITY: INTERCRYSTALLINE, INTERGRANULAR

PIN POINT VUGS; 50-90% ALTERED; SUBHEDRAL

GRAIN SIZE: MEDIUM

RANGE: MICROCRYSTALLINE TO MICROCRYSTALLINE

MODERATE INDURATION

CEMENT TYPE(S): DOLOMITE CEMENT

OTHER FEATURES: HIGH RECRYSTALLIZATION

FOSSILS: FOSSIL FRAGMENTS

Althrough contains structures which appear to be skeletal unable to identify (high recrystalization). Some sections are poorly indurated.

1146.2- 1148.5 DOLOSTONE; YELLOWISH GRAY

03% POROSITY: INTERCRYSTALLINE, PIN POINT VUGS

INTERGRANULAR; 50-90% ALTERED; SUBHEDRAL

GRAIN SIZE: VERY FINE; RANGE: MICROCRYSTALLINE TO COARSE

GOOD INDURATION

CEMENT TYPE(S): DOLOMITE CEMENT

OTHER FEATURES: HIGH RECRYSTALLIZATION

FOSSILS: FOSSIL FRAGMENTS

Althrough contains structures which appear to be skeletal unable to identify (high recrystalization). Induration ranges between moderate and good.

1148.5- 1149 DOLOSTONE; YELLOWISH GRAY TO DARK GRAYISH YELLOW

08% POROSITY: INTERCRYSTALLINE, INTERGRANULAR, VUGULAR

90-100% ALTERED; SUBHEDRAL

GRAIN SIZE: MEDIUM; RANGE: MICROCRYSTALLINE TO MEDIUM

POOR INDURATION

CEMENT TYPE(S): DOLOMITE CEMENT ACCESSORY MINERALS: ORGANICS-01%

OTHER FEATURES: HIGH RECRYSTALLIZATION

1149 - 1152.1 DOLOSTONE; YELLOWISH GRAY

02% POROSITY: VUGULAR, PIN POINT VUGS; 90-100% ALTERED

SUBHEDRAL

GRAIN SIZE: VERY FINE; RANGE: MICROCRYSTALLINE TO MEDIUM

GOOD INDURATION

CEMENT TYPE(S): DOLOMITE CEMENT

OTHER FEATURES: HIGH RECRYSTALLIZATION

Some structure exist that appear to be of skeletal origin however, unable to identify them because of high recrystal-

ization.

1152.1- 1154 DOLOSTONE; YELLOWISH GRAY TO DARK GRAYISH YELLOW

08% POROSITY: INTERCRYSTALLINE, INTERGRANULAR, VUGULAR

90-100% ALTERED; SUBHEDRAL

GRAIN SIZE: MICROCRYSTALLINE

RANGE: MICROCRYSTALLINE TO MEDIUM; GOOD INDURATION

CEMENT TYPE(S): DOLOMITE CEMENT

ACCESSORY MINERALS: ORGANICS-02%

OTHER FEATURES: HIGH RECRYSTALLIZATION

FOSSILS: FOSSIL FRAGMENTS

Some structure exist that appear to be of skeletal origin however, unable to identify them because of high recrystal-

ization.

1154 - 1157.5 DOLOSTONE; YELLOWISH GRAY

03% POROSITY: PIN POINT VUGS, VUGULAR, INTERCRYSTALLINE

90-100% ALTERED; SUBHEDRAL

GRAIN SIZE: MICROCRYSTALLINE

RANGE: MICROCRYSTALLINE TO MEDIUM; GOOD INDURATION

CEMENT TYPE(S): DOLOMITE CEMENT ACCESSORY MINERALS: ORGANICS-02%

OTHER FEATURES: HIGH RECRYSTALLIZATION, SPECKLED

Organic speckling visible under microscope.

1157.5- 1160 AS ABOVE

1160 - 1161.5 DOLOSTONE; YELLOWISH GRAY TO DARK YELLOWISH BROWN
03% POROSITY: PIN POINT VUGS, INTERCRYSTALLINE
90-100% ALTERED; SUBHEDRAL
GRAIN SIZE: VERY FINE; RANGE: MICROCRYSTALLINE TO MEDIUM
GOOD INDURATION
CEMENT TYPE(S): DOLOMITE CEMENT
OTHER FEATURES: HIGH RECRYSTALLIZATION

FOSSILS: FOSSIL FRAGMENTS

1161.5- 1162.5 GRAINSTONE; YELLOWISH GRAY TO GRAYISH ORANGE
05% POROSITY: VUGULAR, INTERCRYSTALLINE
GRAIN TYPE: CRYSTALS; 70% ALLOCHEMICAL CONSTITUENTS
GRAIN SIZE: FINE; RANGE: MICROCRYSTALLINE TO COARSE
MODERATE INDURATION
CEMENT TYPE(S): DOLOMITE CEMENT, SPARRY CALCITE CEMENT
OTHER FEATURES: HIGH RECRYSTALLIZATION
FOSSILS: FOSSIL FRAGMENTS
Specks of green mineral; Good reaction to HCl

1162.5- 1163 DOLOSTONE; VERY LIGHT ORANGE TO GRAYISH BROWN
01% POROSITY: VUGULAR, INTERCRYSTALLINE, LOW PERMEABILITY
90-100% ALTERED; SUBHEDRAL
GRAIN SIZE: MICROCRYSTALLINE
RANGE: CRYPTOCRYSTALLINE TO MEDIUM
ACCESSORY MINERALS: CALCILUTITE-03%
OTHER FEATURES: CALCAREOUS
FOSSILS: FOSSIL FRAGMENTS
Fossils resemble mollusks and barnacles and are less
dolomatized; Fossils increase with depth of interval

1163 - 1164 WACKESTONE; YELLOWISH GRAY TO LIGHT OLIVE GRAY
02% POROSITY: PIN POINT VUGS, VUGULAR, INTERCRYSTALLINE
GRAIN TYPE: CRYSTALS, CALCILUTITE, INTRACLASTS
30% ALLOCHEMICAL CONSTITUENTS
GRAIN SIZE: MICROCRYSTALLINE
RANGE: CRYPTOCRYSTALLINE TO MEDIUM
CEMENT TYPE(S): GYPSUM CEMENT, CALCILUTITE MATRIX
SPARRY CALCITE CEMENT
SEDIMENTARY STRUCTURES: BEDDED
ACCESSORY MINERALS: CLAY-15%
OTHER FEATURES: MEDIUM RECRYSTALLIZATION, DOLOMITIC
FOSSILS: FOSSIL FRAGMENTS
Greenish clay in matrix

1164 - 1167 PACKSTONE; GRAYISH ORANGE TO GRAYISH BROWN
15% POROSITY: VUGULAR, POSSIBLY HIGH PERMEABILITY
GRAIN TYPE: SKELETAL, CRYSTALS, INTRACLASTS
70% ALLOCHEMICAL CONSTITUENTS
GRAIN SIZE: FINE; RANGE: CRYPTOCRYSTALLINE TO MEDIUM
CEMENT TYPE(S): CALCILUTITE MATRIX, CALCILUTITE MATRIX
OTHER FEATURES: MEDIUM RECRYSTALLIZATION, FOSSILIFEROUS
FOSSILS: FOSSIL FRAGMENTS, ECHINOID, BENTHIC FORAMINIFERA
MILIOLIDS
Echinoid spines and multiple forams; Hard to identify due
to recrystalization; Possibly Amphistegina sp. or
Nummulites sp.; Increase in larger mollusk fossils with

depth

1167 - 1169 DOLOSTONE; GRAYISH ORANGE TO GRAYISH BROWN 10% POROSITY: VUGULAR, INTERCRYSTALLINE; 90-100% ALTERED EUHEDRAL GRAIN SIZE: FINE; RANGE: MICROCRYSTALLINE TO MEDIUM GOOD INDURATION CEMENT TYPE(S): DOLOMITE CEMENT, SPARRY CALCITE CEMENT ACCESSORY MINERALS: ORGANICS-05% OTHER FEATURES: CALCAREOUS Small reaction to HCl; slow reaction to Aliz. Red; Euhedral rhombohedral crystals (tranlucent); Increase in cement with depth (decrease in porosity) 1169 - 1173 DOLOSTONE; GRAYISH ORANGE TO DARK YELLOWISH BROWN 01% POROSITY: FRACTURE, INTERCRYSTALLINE, LOW PERMEABILITY 90-100% ALTERED; ANHEDRAL GRAIN SIZE: VERY FINE; RANGE: MICROCRYSTALLINE TO MEDIUM GOOD INDURATION CEMENT TYPE(S): DOLOMITE CEMENT, SILICIC CEMENT ACCESSORY MINERALS: CALCILUTITE-03% FOSSILS: FOSSIL FRAGMENTS Larger more euhedral crystals within fractures; Specks of greenish mineral 1173 - 1174 DOLOSTONE; GRAYISH ORANGE TO DARK YELLOWISH BROWN 03% POROSITY: FRACTURE, INTERCRYSTALLINE; 90-100% ALTERED SUBHEDRAL GRAIN SIZE: FINE; RANGE: MICROCRYSTALLINE TO MEDIUM GOOD INDURATION CEMENT TYPE(S): DOLOMITE CEMENT FOSSILS: FOSSIL FRAGMENTS, FOSSIL MOLDS 1174 - 1178.5 DOLOSTONE; GRAYISH ORANGE TO DARK YELLOWISH BROWN 01% POROSITY: FRACTURE, INTERCRYSTALLINE, LOW PERMEABILITY 90-100% ALTERED; ANHEDRAL GRAIN SIZE: VERY FINE; RANGE: MICROCRYSTALLINE TO MEDIUM GOOD INDURATION CEMENT TYPE(S): DOLOMITE CEMENT, SILICIC CEMENT ACCESSORY MINERALS: CALCILUTITE-03% FOSSILS: FOSSIL FRAGMENTS Pockets of loose crystals/less indurated (see 1174'); Large cavities throughout interval 1178.5- 1179 DOLOSTONE; DARK YELLOWISH ORANGE TO MODERATE YELLOWISH BROWN 02% POROSITY: FRACTURE, VUGULAR, INTERCRYSTALLINE 90-100% ALTERED; SUBHEDRAL GRAIN SIZE: VERY FINE; RANGE: MICROCRYSTALLINE TO MEDIUM MODERATE INDURATION CEMENT TYPE(S): DOLOMITE CEMENT FOSSILS: FOSSIL FRAGMENTS, FOSSIL MOLDS Loose less indurated crystals at 1178.5-1179.0' 1179 - 1180 DOLOSTONE; MODERATE YELLOWISH BROWN TO DARK YELLOWISH BROWN POROSITY: FRACTURE, VUGULAR, INTERCRYSTALLINE 90-100% ALTERED; SUBHEDRAL GRAIN SIZE: MICROCRYSTALLINE

RANGE: CRYPTOCRYSTALLINE TO FINE

precipitated matrix

Large cavity (~1.5" diam.) at 1179.8'; Large crystals in

- 1180 1183 DOLOSTONE; GRAYISH ORANGE TO GRAYISH BROWN
 <1% POROSITY: FRACTURE, INTERCRYSTALLINE
 POSSIBLY HIGH PERMEABILITY; 90-100% ALTERED; ANHEDRAL
 GRAIN SIZE: MICROCRYSTALLINE
 RANGE: CRYPTOCRYSTALLINE TO FINE; GOOD INDURATION
 CEMENT TYPE(S): DOLOMITE CEMENT, SILICIC CEMENT
 FOSSILS: FOSSIL FRAGMENTS, FOSSIL MOLDS
 Slightly silicified
- 1183 1183.9 DOLOSTONE; VERY LIGHT ORANGE TO DARK YELLOWISH ORANGE
 05% POROSITY: VUGULAR, INTERCRYSTALLINE
 POSSIBLY HIGH PERMEABILITY; 90-100% ALTERED; SUBHEDRAL
 GRAIN SIZE: FINE; RANGE: CRYPTOCRYSTALLINE TO MEDIUM
 MODERATE INDURATION
 CEMENT TYPE(S): DOLOMITE CEMENT
 ACCESSORY MINERALS: CALCILUTITE-02%
- 1183.9- 1184 DOLOSTONE; VERY LIGHT ORANGE TO GRAYISH BROWN
 02% POROSITY: PIN POINT VUGS, INTERCRYSTALLINE
 LOW PERMEABILITY; 90-100% ALTERED; ANHEDRAL
 GRAIN SIZE: MICROCRYSTALLINE
 RANGE: CRYPTOCRYSTALLINE TO VERY FINE; GOOD INDURATION
 CEMENT TYPE(S): DOLOMITE CEMENT
 Slightly silicified
- DOLOSTONE; GRAYISH ORANGE TO GRAYISH BROWN
 04% POROSITY: VUGULAR, INTERCRYSTALLINE, LOW PERMEABILITY
 90-100% ALTERED; SUBHEDRAL
 GRAIN SIZE: MICROCRYSTALLINE
 RANGE: CRYPTOCRYSTALLINE TO VERY FINE; GOOD INDURATION
 CEMENT TYPE(S): DOLOMITE CEMENT, SPARRY CALCITE CEMENT
 SILICIC CEMENT
 SEDIMENTARY STRUCTURES: MOTTLED
 ACCESSORY MINERALS: HEAVY MINERALS-03%, CALCILUTITE-01%
 OTHER FEATURES: CALCAREOUS
 Silicified dolomite mottled with vuggy crystaline dolomite
 Presence of large vugs (~1/4") with crystals
- 1187.5- 1195 DOLOSTONE; GRAYISH ORANGE TO GRAYISH BROWN
 03% POROSITY: INTERCRYSTALLINE, VUGULAR, PIN POINT VUGS
 50-90% ALTERED; SUBHEDRAL
 GRAIN SIZE: VERY FINE; RANGE: CRYPTOCRYSTALLINE TO MEDIUM
 GOOD INDURATION
 CEMENT TYPE(S): DOLOMITE CEMENT, SPARRY CALCITE CEMENT

SILICIC CEMENT

SEDIMENTARY STRUCTURES: INTERBEDDED, MOTTLED

ACCESSORY MINERALS: CALCILUTITE-02%

OTHER FEATURES: CALCAREOUS, FOSSILIFEROUS

FOSSILS: FOSSIL FRAGMENTS, FOSSIL MOLDS

Dense silicified dolomite interbedded with vuggy crystaline dolomite (with high porosity); Speckled with green clay

1195 - 1195.3 PACKSTONE; VERY LIGHT ORANGE TO GRAYISH ORANGE

15% POROSITY: INTERCRYSTALLINE, VUGULAR

POSSIBLY HIGH PERMEABILITY

GRAIN TYPE: INTRACLASTS, CRYSTALS, CALCILUTITE

70% ALLOCHEMICAL CONSTITUENTS

GRAIN SIZE: FINE; RANGE: CRYPTOCRYSTALLINE TO MEDIUM

MODERATE INDURATION

CEMENT TYPE(S): CALCILUTITE MATRIX, SPARRY CALCITE CEMENT

OTHER FEATURES: DOLOMITIC, LOW RECRYSTALLIZATION

FOSSILS: FOSSIL FRAGMENTS, FOSSIL MOLDS

Difficult to determine true thickness of this packstone.

1195.3- 1199 DOLOSTONE; GRAYISH BROWN

02% POROSITY: VUGULAR, INTERCRYSTALLINE, LOW PERMEABILITY

90-100% ALTERED; ANHEDRAL

GRAIN SIZE: MICROCRYSTALLINE

RANGE: CRYPTOCRYSTALLINE TO MICROCRYSTALLINE

GOOD INDURATION

CEMENT TYPE(S): DOLOMITE CEMENT, SILICIC CEMENT

SEDIMENTARY STRUCTURES: INTERBEDDED

ACCESSORY MINERALS: CALCITE-01%

OTHER FEATURES: CALCAREOUS

Interbedded and vugs lined with calcite and larger

subhedral to euhedral dolomite crystals

1199 - 1205.4 DOLOSTONE; GRAYISH BROWN TO DARK YELLOWISH BROWN

01% POROSITY: VUGULAR, INTERCRYSTALLINE, LOW PERMEABILITY

90-100% ALTERED; ANHEDRAL

GRAIN SIZE: MICROCRYSTALLINE

RANGE: CRYPTOCRYSTALLINE TO FINE; GOOD INDURATION

CEMENT TYPE(S): DOLOMITE CEMENT, SILICIC CEMENT

ACCESSORY MINERALS: CALCILUTITE-02%, CALCITE-<1%

OTHER FEATURES: CALCAREOUS

FOSSILS: FOSSIL FRAGMENTS, FOSSIL MOLDS, MOLLUSKS

Slightly silicified (increase near bottom of interval)

Grain size and CaCO3 content variable throughout interval

Fossils not dolomatized

1205.4- 1207 DOLOSTONE; GRAYISH ORANGE TO GRAYISH BROWN

<1% POROSITY: INTERCRYSTALLINE, LOW PERMEABILITY

90-100% ALTERED; ANHEDRAL

GRAIN SIZE: MICROCRYSTALLINE

RANGE: CRYPTOCRYSTALLINE TO VERY FINE; GOOD INDURATION

CEMENT TYPE(S): DOLOMITE CEMENT

ACCESSORY MINERALS: HEAVY MINERALS-<1%

OTHER FEATURES: CALCAREOUS

1207 TOTAL DEPTH

Appendix C2. Lithologic Log for Core Hole 2 at the ROMP 119.5 Well Site in Marion County, Florida

LITHOLOGIC WELL LOG PRINTOUT SOURCE - FGS

WELL NUMBER: W-19228 COUNTY - MR19228

TOTAL DEPTH: 1466 FT. LOCATION: T.173 R.20E S.08 14 SAMPLES FROM 1160 TO 1446 FT. LAT = 29D 01M 54S

LON = 82D 19M 18S

COMPLETION DATE: N/A ELEVATION: 59 FT

OTHER TYPES OF LOGS AVAILABLE - NONE

OWNER/DRILLER: SOUTHWEST FLORIDA WATER MANAGEMENT DISTRICT (ROMP 119.5 DEEP)

WORKED BY:SCOTT BARRETT DYER 012611
LATITUDE SECONDS ROUNDED DOWN FROM 54.17 TO 54
ELEVATION ROUNDED DOWN FROM 59.13 TO 59
BOTH LATITUDE AND ELEVATION ARE SURVEYED DATA
CORE RECOVERY FAIR TO POOR DEPENDING ON INTERVAL
1162.2 POSSIBLE HIGH TOP FOR OLDSMAR, BUT NOT OUR PICK OF
OF CONFIDENCE

1160.0 - 1234.0 124AVPK AVON PARK FM. 1234.0 - 1466.0 124OLDM OLDSMAR LIMESTONE

- 1160.0- 1162.3 DOLOSTONE; YELLOWISH GRAY TO VERY LIGHT ORANGE 25% POROSITY: INTERGRANULAR, PIN POINT VUGS, VUGULAR 90-100% ALTERED; EUHEDRAL GRAIN SIZE: MEDIUM; RANGE: FINE TO COARSE; GOOD INDURATION CEMENT TYPE(S): DOLOMITE CEMENT ACCESSORY MINERALS: GLAUCONITE-03%, CALCITE-03% OTHER FEATURES: CALCAREOUS, HIGH RECRYSTALLIZATION SPECKLED, FOSSILIFEROUS
- 1162.3- 1163.2 PACKSTONE; VERY LIGHT ORANGE
 30% POROSITY: VUGULAR, INTERGRANULAR, MOLDIC
 GRAIN TYPE: CRYSTALS, CALCILUTITE, SKELETAL
 70% ALLOCHEMICAL CONSTITUENTS
 GRAIN SIZE: MEDIUM; RANGE: MICROCRYSTALLINE TO VERY COARSE
 MODERATE INDURATION
 CEMENT TYPE(S): CALCILUTITE MATRIX
 ACCESSORY MINERALS: ORGANICS-08%, GLAUCONITE-02%
 OTHER FEATURES: LOW RECRYSTALLIZATION, CHALKY
 FOSSILIFEROUS
 FOSSILS: FOSSIL FRAGMENTS, FOSSIL MOLDS
 THIN SECTION OF FOSILIFEROUS LIMESTONE OR PACKSTONE WITH
 GLAUCONITE, CONTAINS BENTHIC FORAMS OF SIZE THAT MAY
 INDICATE OLDSMAR, BUT TOO RECRYSTALIZED SUCH THAT DETAILS
 ARE NOT OBSERVABLE.
- 1163.2- 1163.4 DOLOSTONE; VERY LIGHT ORANGE
 30% POROSITY: VUGULAR, INTERGRANULAR, MOLDIC
 90-100% ALTERED; SUBHEDRAL
 GRAIN SIZE: MEDIUM; RANGE: FINE TO COARSE; GOOD INDURATION
 CEMENT TYPE(S): DOLOMITE CEMENT
 ACCESSORY MINERALS: GLAUCONITE-08%, SHELL-03%
 OTHER FEATURES: CALCAREOUS, SPECKLED
 HIGH RECRYSTALLIZATION
- 1163.4- 1164.1 DOLOSTONE; VERY LIGHT ORANGE TO YELLOWISH GRAY 25% POROSITY: INTERGRANULAR, INTERCRYSTALLINE PIN POINT VUGS; 90-100% ALTERED; EUHEDRAL GRAIN SIZE: COARSE; RANGE: FINE TO COARSE; GOOD INDURATION CEMENT TYPE(S): DOLOMITE CEMENT ACCESSORY MINERALS: GLAUCONITE-15%, SHELL-02% OTHER FEATURES: GRANULAR, HIGH RECRYSTALLIZATION Page 1

CRYSTALLINE, SPECKLED

FOSSILS: FOSSIL FRAGMENTS, FOSSIL MOLDS

1164.1- 1165 DOLOSTONE; YELLOWISH GRAY

25% POROSITY: INTERGRANULAR, INTERCRYSTALLINE

PIN POINT VUGS; 90-100% ALTÉRED; SUBHEDRAL

GRAIN SIZE: COARSE; RANGE: FINE TO COARSE; GOOD INDURATION

CEMENT TYPE(S): DOLOMITE CEMENT

ACCESSORY MINERALS: GLAUCONITE-10%

OTHER FEATURES: HIGH RECRYSTALLIZATION, GRANULAR, SPECKLED

FOSSILIFEROUS

FOSSILS: FOSSIL FRAGMENTS, FOSSIL MOLDS

- 1165 1170 1170-1187 60% RECOVERY VUGGY COLLAPSE MAYBE CAVERNOUS
- 1170 1176 DOLOSTONE; YELLOWISH GRAY 20% POROSITY: INTERGRANULAR, VUGULAR, INTERCRYSTALLINE 50-90% ALTERED; SUBHEDRAL

GRAIN SIZE: COARSE; RANGE: FINE TO COARSE; GOOD INDURATION

CEMENT TYPE(S): DOLOMITE CEMENT ACCESSORY MINERALS: GLAUCONITE-03%

OTHER FEATURES: HIGH RECRYSTALLIZATION, CRYSTALLINE

FOSSILIFEROUS

FOSSILS: FOSSIL FRAGMENTS, FOSSIL MOLDS

1176 - 1177 DOLOSTONE; GRAYISH BROWN

20% POROSITY: INTERGRANULAR, VUGULAR, INTERCRYSTALLINE

90-100% ALTERED; SUBHEDRAL

GRAIN SIZE: COARSE; RANGE: FINE TO COARSE; GOOD INDURATION

CEMENT TYPE(S): DOLOMITE CEMENT

ACCESSORY MINERALS: GLAUCONITE-01%

OTHER FEATURES: HIGH RECRYSTALLIZATION, CRYSTALLINE

FOSSILIFEROUS

1 FOOT SECTION SAME CHARACTERISTICS AS ABOVE AND BELOW EXCEPT DARKER BROWN ATTRIBUTED TO SECONDARY IRON STAINING

1177 - 1188 DOLOSTONE; YELLOWISH GRAY

20% POROSITY: INTERGRANULAR, VUGULAR, INTERCRYSTALLINE

50-90% ALTERED; SUBHEDRAL

GRAIN SIZE: COÁRSE; RANGE: FINE TO COARSE; GOOD INDURATION

CEMENT TYPE(S): DOLOMITE CEMENT

OTHER FEATURES: HIGH RECRYSTALLIZATION, CRYSTALLINE

FOSSILIFEROUS

FOSSILS: FOSSIL FRAGMENTS, FOSSIL MOLDS

NEXT 20 FT ONLY 55% RECOVERY, HIGHLY VUGGED AND DARKER VUGS HAVE SECONDARY SUCROSIC CALCITE ON VUGG EDGES LIMITED

FOSSIL FRAGMENTS AND MOLDS, FRACTURES PRESENT

1188 - 1208 DOLOSTONE; GRAYISH BROWN TO MODERATE YELLOWISH BROWN 20% POROSITY: INTERGRANULAR, VUGULAR, INTERCRYSTALLINE

90-100% ALTERED; SUBHEDRAL

GRAIN SIZE: MEDIUM; RANGE: FINE TO COARSE; GOOD INDURATION CEMENT TYPE(S): DOLOMITE CEMENT

ACCESSORY MINERALS: GLAUCONITE-01%, CALCILUTITE-01% OTHER FEATURES: HIGH RECRYSTALLIZATION, CRYSTALLINE

FROSTED, SUCROSIC

FOSSILS: FOSSIL FRAGMENTS, FOSSIL MOLDS

DOLOSTONE; GRAYISH BROWN TO MODERATE YELLOWISH BROWN 1208 - 1234

30% POROSITY: VUGULAR, FRACTURE

POSSIBLY HIGH PERMEABILITY; 50-90% ALTERED; SUBHEDRAL

GRAIN SIZE: FINE; RANGE: MICROCRYSTALLINE TO MEDIUM

POOR INDURATION

W-19228_ROMP 119.5 DEEP
CEMENT TYPE(S): DOLOMITE CEMENT
ACCESSORY MINERALS: CALCILUTITE-01%, ORGANICS-01%
OTHER FEATURES: HIGH RECRYSTALLIZATION, CRYSTALLINE
FROM 1208-1234 LESS THAN 50%RECOVERY. CORE RECOVERED IS

RUBBLE OF CORE. CLEARLY VUGS AND COLLAPSE OF FORMATION OVER THIS INTERVAL. MOSTLY RECRYSTALIZED FINE GRAIN DOLO WITH SECONDARY GRANULAR SUBHEDRAL DOLO CRYSTAL PRESENT IN VOIDS, FRACTURES AND ON EDGES OF COBBLE OPEN TO VOID.

- 1234 1235 OUT OF PLACE DARKER 30 34 DOLO RUBBLE WITH SIGNIGICANT DRILL MARKS. APPEARS TO BEREMNANT OF 1234 AND ABOVE
- 1235 1237 MORE DARK 30 34 RUBBLE SEEMINGLY OUT OF PLACE FROM ABOVE
- 1237 1244 DOLOSTONE; VERY LIGHT ORANGE 25% POROSITY: FRACTURE, VUGULAR POSSIBLY HIGH PERMEABILITY; 50-90% ALTERED; SUBHEDRAL GRAIN SIZE: FINE; RANGE: VERY FINE TO COARSE GOOD INDURATION CEMENT TYPE(S): DOLOMITE CEMENT ACCESSORY MINERALS: CALCILUTITE-02%, ORGANICS-02% OTHER FEATURES: HIGH RECRYSTALLIZATION, CALCAREOUS POOR SAMPLE FOSSILS: FOSSIL FRAGMENTS, ORGANICS, FOSSIL MOLDS FROM 1234 TO 1244 ONLY 60% RECOVERY. WHAT WAS RECOVERED THAT DID NOT APPEAR OUT OF PLACE WAS LIGHTER IN COLOR MORE GRITY TEXTURE, LESS CRYSTALINE AND CONTAINED MORE FOSSIL MOLDS AND RECRYSTALIZED FOSSIL FRAGMENTS AND NOTICEABLE AOMOUNTS OF ORGANICS AND POSSIBLE IRONSULPHIDE MINS
- 1244 1247 DOLOSTONE; GRAYISH BROWN TO MODERATE YELLOWISH BROWN 30% POROSITY: VUGULAR, FRACTURE POSSIBLY HIGH PERMEABILITY; 50-90% ALTERED; SUBHEDRAL GRAIN SIZE: FINE; RANGE: MICROCRYSTALLINE TO MEDIUM POOR INDURATION CEMENT TYPE(S): DOLOMITE CEMENT ACCESSORY MINERALS: CALCILUTITE-01%, ORGANICS-01% OTHER FEATURES: HIGH RECRYSTALLIZATION, CRYSTALLINE 1244-1247 MORE 30 34 RUBBLE SEEMINGLY OUT OF PLACE FROM 1234 AND ABOVE
- 1247 1272 DOLOSTONE; MODERATE YELLOWISH BROWN TO VERY LIGHT ORANGE 30% POROSITY: FRACTURE, VUGULAR POSSIBLY HIGH PERMEABILITY; 50-90% ALTERED; SUBHEDRAL GRAIN SIZE: VERY FINE; RANGE: MICROCRYSTALLINE TO FINE GOOD INDURATION CEMENT TYPE(S): DOLOMITE CEMENT FROM 1244 0 1272 ONLY 3 FEET OF CORE. LOOKS LIKE RUBBLE PRIOR TO 1234 AND 1244
- 1272 1276.4 DOLOSTONE; GRAYISH BROWN
 30% POROSITY: FRACTURE, VUGULAR
 POSSIBLY HIGH PERMEABILITY; 50-90% ALTERED; SUBHEDRAL
 GRAIN SIZE: VERY FINE; RANGE: MICROCRYSTALLINE TO MEDIUM
 GOOD INDURATION
 CEMENT TYPE(S): DOLOMITE CEMENT
 ACCESSORY MINERALS: CALCILUTITE-01%, ORGANICS-01%
 PYRITE-01%
 OTHER FEATURES: HIGH RECRYSTALLIZATION, CRYSTALLINE
 POOR SAMPLE
 FOSSILS: FOSSIL MOLDS, FOSSIL FRAGMENTS

- 1276.4- 1297.3 FROM 1276-1297 MOSTLY RUBBLE AND 50% RECOVERY
- 1297.3- 1297.3 DOLOSTONE; VERY LIGHT ORANGE TO GRAYISH ORANGE 25% POROSITY: FRACTURE, VUGULAR POSSIBLY HIGH PERMEABILITY; 50-90% ALTERED; SUBHEDRAL GRAIN SIZE: VERY FINE; RANGE: MICROCRYSTALLINE TO FINE GOOD INDURATION CEMENT TYPE(S): DOLOMITE CEMENT ACCESSORY MINERALS: CALCILUTITE-01%, ORGANICS-01% PYRITE-01% OTHER FEATURES: HIGH RECRYSTALLIZATION, CRYSTALLINE SUCROSIC, GRANULAR, POOR SAMPLE FOSSILS: FOSSIL MOLDS
- 1297.3- 1300 DOLOSTONE; VERY LIGHT ORANGE TO GRAYISH ORANGE 25% POROSITY: INTERGRANULAR, FRACTURE, PIN POINT VUGS 50-90% ALTERED; SUBHEDRAL GRAIN SIZE: VERY FINE; RANGE: MICROCRYSTALLINE TO FINE GOOD INDURATION CEMENT TYPE(S): DOLOMITE CEMENT ACCESSORY MINERALS: PYRITE-02%, CALCILUTITE-01% ORGANICS-01% OTHER FEATURES: HIGH RECRYSTALLIZATION, GRANULAR FOSSILS: FOSSIL FRAGMENTS, ORGANICS 1300-1317.3 ALTERNATING BEDS OF VF SANDY TEXTUREED AND MICRO CRYSTALINE DOLOSTONE BEDS
- 1300 1301.2 DOLOSTONE; VERY LIGHT ORANGE TO GRAYISH ORANGE 20% POROSITY: FRACTURE, PIN POINT VUGS, INTERCRYSTALLINE 50-90% ALTERED; ANHEDRAL GRAIN SIZE: MICROCRYSTALLINE RANGE: MICROCRYSTALLINE TO FINE; GOOD INDURATION CEMENT TYPE(S): DOLOMITE CEMENT ACCESSORY MINERALS: PYRITE-02%, CALCILUTITE-01% ORGANICS-01% OTHER FEATURES: HIGH RECRYSTALLIZATION, CRYSTALLINE FOSSILIFEROUS FOSSILS: FOSSIL FRAGMENTS, ORGANICS
- 1301.2- 1310.2 DOLOSTONE; VERY LIGHT ORANGE TO GRAYISH ORANGE 25% POROSITY: INTERGRANULAR, FRACTURE, PIN POINT VUGS 50-90% ALTERED; SUBHEDRAL GRAIN SIZE: VERY FINE; RANGE: MICROCRYSTALLINE TO FINE GOOD INDURATION CEMENT TYPE(S): DOLOMITE CEMENT ACCESSORY MINERALS: CALCILUTITE-01%, ORGANICS-01% PYRITE-01% OTHER FEATURES: HIGH RECRYSTALLIZATION, GRANULAR FOSSILS: FOSSIL FRAGMENTS, ORGANICS
- 1310.2- 1312.2 DOLOSTONE; VERY LIGHT ORANGE TO GRAYISH ORANGE 20% POROSITY: FRACTURE, PIN POINT VUGS, INTERCRYSTALLINE 50-90% ALTERED; ANHEDRAL GRAIN SIZE: MICROCRYSTALLINE RANGE: MICROCRYSTALLINE TO FINE; GOOD INDURATION CEMENT TYPE(S): DOLOMITE CEMENT ACCESSORY MINERALS: PYRITE-01%, CALCILUTITE-01% ORGANICS-01% OTHER FEATURES: HIGH RECRYSTALLIZATION, CRYSTALLINE FOSSILS: FOSSIL FRAGMENTS, ORGANICS
- 1312.2- 1317 DOLOSTONE; VERY LIGHT ORANGE Page 4

25% POROSITY: INTERGRANULAR, PIN POINT VUGS, FRACTURE

50-90% ALTERED; SUBHEDRAL

GRAIN SIZE: VERY FINE; RANGE: MICROCRYSTALLINE TO FINE

GOOD INDURATION

CEMENT TYPE(S): DOLOMITE CEMENT

ACCESSORY MINERALS: PYRITE-01%, ORGANICS-01%

OTHER FEATURES: HIGH RECRYSTALLIZATION, GRANULAR

FOSSILS: FOSSIL MOLDS

1317 - 1329 DOLOSTONE; VERY LIGHT ORANGE TO GRAYISH BROWN

25% POROSITY: INTERGRANULAR, VUGULAR, MOLDIC

50-90% ALTERED; SUBHEDRAL GRAIN SIZE: VERY FINE; RANGE: MICROCRYSTALLINE TO FINE

GOOD INDURATION

CEMENT TYPE(S): DOLOMITE CEMENT

ACCESSORY MINERALS: ORGANICS-01%, PYRITE-01%

OTHER FEATURES: HIGH RECRYSTALLIZATION, GRANULAR, SUCROSIC

POOR SAMPLE

FOSSILS: FOSSIL MOLDS

1329 - 1347.5 DOLOSTONE; GRAYISH BROWN

20% POROSITY: FRACTURE, INTERCRYSTALLINE; 50-90% ALTERED

SUBHEDRAL

GRAIN SIZE: MICROCRYSTALLINE

RANGE: MICROCRYSTALLINE TO FINE

OTHER FEATURES: POOR SAMPLE, HIGH RECRYSTALLIZATION

1320-1347.5 ONLY 2 FT CORE RUBBLE. POSSIBLE CAVERNOUS AREA FRAGS RECOVERED ARE DARKER BROWN DOLO W/ MORE CRYSTALINE THAN VERY FINE GRANULAR TEXTURE AND LESS MOLDIC 1347-1356 SEVERAL FRAGMENTS OF SEEMINGLY SECONDARY DOLO SUBHEDRAL

CRYSTALS IN FRACTURES AND VUG AREAS

1347.5- 1356.1 DOLOSTONE; DARK YELLOWISH BROWN

20% POROSITY: FRACTURE, INTERCRYSTALLINE; 50-90% ALTERED

ANHEDRAL

GRAIN SIZE: MICROCRYSTALLINE

RANGE: MICROCRYSTALLINE TO FINE

ACCESSORY MINERALS: CALCILUTITE-02%

OTHER FEATURES: HIGH RECRYSTALLIZATION, CRYSTALLINE

1356.1- 1365 WACKESTONE; VERY LIGHT ORANGE

25% POROSITY: INTERGRANULAR, FRACTURE

POSSIBLY HIGH PERMEABILITY

GRAIN TYPE: CALCILUTITE, CRYSTALS, SKELETAL

60% ALLOCHEMICAL CONSTITUENTS

GRAIN SIZE: COARSE; RANGE: VERY FINE TO VERY COARSE

MODERATE INDURATION

CEMENT TYPE(S): CALCILUTITE MATRIX, GYPSUM CEMENT

ACCESSORY MINERALS: GYPSUM-20%, GLAUCONITE-01%, PYRITE-01%

ORGANICS-01%

OTHER FEATURES: CALCAREOUS, GRANULAR

HIGH RECRYSTALLIZATION, PLATY

FOSSILS: FOSSIL FRAGMENTS, ORGANICS

1365 - 1368 DOLOSTONE; GRAYISH ORANGE TO VERY LIGHT ORANGE

25% POROSITY: INTERGRANULAR, VUGULAR POSSIBLY HIGH PERMEABILITY; 50-90% ALTERED; EUHEDRAL GRAIN SIZE: MEDIUM; RANGE: FINE TO VERY COARSE

MODERATE INDURATION

CEMENT TYPE(S): DOLOMITE CEMENT

OTHER FEATURES: GRANULAR, HIGH RECRYSTALLIZATION, SUCROSIC

FOSSILS: FOSSIL FRAGMENTS, ORGANICS

1368 - 1377 DOLOSTONE; GRAYISH BROWN TO GRAYISH ORANGE
25% POROSITY: INTERGRANULAR, VUGULAR
POSSIBLY HIGH PERMEABILITY; 50-90% ALTERED; SUBHEDRAL
GRAIN SIZE: VERY FINE; RANGE: MICROCRYSTALLINE TO MEDIUM
MODERATE INDURATION
CEMENT TYPE(S): DOLOMITE CEMENT
ACCESSORY MINERALS: PYRITE-01%, IRON STAIN-01%
ORGANICS-01%

- 1377 1379.5 DOLOSTONE; GRAYISH BROWN TO MODERATE YELLOWISH BROWN 30% POROSITY: INTERGRANULAR, FRACTURE, VUGULAR 50-90% ALTERED; EUHEDRAL GRAIN SIZE: FINE; RANGE: FINE TO COARSE MODERATE INDURATION CEMENT TYPE(S): DOLOMITE CEMENT ACCESSORY MINERALS: PYRITE-01%, IRON STAIN-01% OTHER FEATURES: GRANULAR, SUCROSIC, HIGH RECRYSTALLIZATION
- 1379.5- 1387

 DOLOSTONE; GRAYISH BROWN
 20% POROSITY: FRACTURE, INTRAGRANULAR; 50-90% ALTERED
 SUBHEDRAL
 GRAIN SIZE: VERY FINE; RANGE: MICROCRYSTALLINE TO FINE
 GOOD INDURATION
 CEMENT TYPE(S): DOLOMITE CEMENT
 ACCESSORY MINERALS: GLAUCONITE-01%
 OTHER FEATURES: HIGH RECRYSTALLIZATION, CRYSTALLINE
 1382.5-1384 POOR RECOVERY WHAT RECOVERED HAS SECONDARY
 EUHEDRAL DOLO RHOMBS ON EDGES AND WHAT SEEMS TO BE VUGS
- 1387 1397 DOLOSTONE; GRAYISH BROWN TO MODERATE YELLOWISH BROWN 20% POROSITY: FRACTURE, INTERCRYSTALLINE; 50-90% ALTERED SUBHEDRAL GRAIN SIZE: MICROCRYSTALLINE RANGE: MICROCRYSTALLINE TO FINE; GOOD INDURATION CEMENT TYPE(S): DOLOMITE CEMENT ACCESSORY MINERALS: GLAUCONITE-01%, IRON STAIN-01% CALCILUTITE-01% OTHER FEATURES: POOR SAMPLE, HIGH RECRYSTALLIZATION 1387-1397 ONLY 1 FOOT OF RUBBLE. WHAT RECOVERED HAS CRYSTALINE CHARACTER
- 1397 1410 1397-1410 NO RECOVERY
- 1410 1417 DOLOSTONE; DARK YELLOWISH BROWN TO MODERATE YELLOWISH BROWN 20% POROSITY: FRACTURE; 50-90% ALTERED; SUBHEDRAL GRAIN SIZE: MICROCRYSTALLINE RANGE: MICROCRYSTALLINE TO FINE; GOOD INDURATION ACCESSORY MINERALS: IRON STAIN-03%, GLAUCONITE-01% OTHER FEATURES: POOR SAMPLE 1410-1417 ONE FOOT OF RUBBLE, DARK MASSIVE CRYSTALINE DOLO
- 1417 1427 DOLOSTONE; DARK YELLOWISH BROWN TO MODERATE YELLOWISH BROWN 20% POROSITY: FRACTURE, INTERCRYSTALLINE; 50-90% ALTERED ANHEDRAL GRAIN SIZE: MICROCRYSTALLINE RANGE: MICROCRYSTALLINE TO MEDIUM; GOOD INDURATION CEMENT TYPE(S): DOLOMITE CEMENT ACCESSORY MINERALS: IRON STAIN-03% OTHER FEATURES: POOR SAMPLE, HIGH RECRYSTALLIZATION CRYSTALLINE 1417-1427 ONLY 1.5 FOOT OF RUBBLE, DARK CRYSTALINE DOLO WITH SECONDARY SUBHEDRAL CRYSTALS ON EDGES

W-19228_ROMP 119.5 DEEP 1427 - 1436 DOLOSTONE; DARK YELLOWISH BROWN 20% POROSITY: INTERCRYSTALLINE, FRACTURE POSSIBLY HIGH PERMEABILITY; 50-90% ALTERED; ANHEDRAL GRAIN SIZE: GRAVEL; RANGE: VERY FINE TO GRAVEL GOOD INDURATION CEMENT TYPE(S): DOLOMITE CEMENT ACCESSORY MINERALS: CALCILUTITE-01% OTHER FEATURES: POOR SAMPLE, HIGH RECRYSTALLIZATION CRYSTALLINE 1427-1436 1 SMALL BAG OF COARSE GRAINS UP TO 2CM PEBBLES OF DARK BROWN DOLO STONES, SOME HAVE SECONDARY CRYSTALS 1436 - 1446 DOLOSTONE; DARK YELLOWISH BROWN TO MODERATE YELLOWISH BROWN 20% POROSITY: INTERCRYSTALLINE, FRACTURE POSSIBLY HIGH PERMEABILITY; 50-90% ALTERED; ANHEDRAL GRAIN SIZE: GRAVEL; RANGE: VERY FINE TO GRAVEL GOOD INDURATION CEMENT TYPE(S): DOLOMITE CEMENT ACCESSORY MINERALS: CALCILUTITE-01% OTHER FEATURES: POOR SAMPLE, HIGH RECRYSTALLIZATION CRYSTALLINE $1436\text{-}1446\ 1$ SMALL BAG OF COARSE TO 1 CM PEBBLES OF DOLO STONES, 20% BAG IS 2MM-.25MM EUHEDRAL DOLO CRYSTALS 1446 - 1456 AS ABOVE 1456 - 1466 DOLOSTONE; DARK YELLOWISH BROWN TO MODERATE YELLOWISH BROWN 20% POROSITY: INTERCRYSTALLINE, FRACTURE POSSIBLY HIGH PERMEABILITY; 50-90% ALTERED; ANHEDRAL GRAIN SIZE: VERY FINE; RANGE: VERY FINE TO GRAVEL GOOD INDURATION CEMENT TYPE(S): DOLOMITE CEMENT ACCESSORY MINERALS: CALCILUTITE-01% OTHER FEATURES: POOR SAMPLE, HIGH RECRYSTALLIZATION **CRYSTALLINE** 1 SMALL BAG, MOSTLY DUST/FINES LARGEST PEBBLE IS .5CM

1466 TOTAL DEPTH

Appendix D. Digital Photographs of Core Samples Retrieved from Core Hole 1 and 2 at the ROMP 119.5 Well Site in Marion County, Florida

166 Hydrogeology, Water Quality, and Well Construction at the ROMP 119.5 – Ross Pond Site in Marion County, Florida











170 Hydrogeology, Water Quality, and Well Construction at the ROMP 119.5 – Ross Pond Site in Marion County, Florida





172 Hydrogeology, Water Quality, and Well Construction at the ROMP 119.5 – Ross Pond Site in Marion County, Florida





174 Hydrogeology, Water Quality, and Well Construction at the ROMP 119.5 – Ross Pond Site in Marion County, Florida





176 Hydrogeology, Water Quality, and Well Construction at the ROMP 119.5 – Ross Pond Site in Marion County, Florida





178 Hydrogeology, Water Quality, and Well Construction at the ROMP 119.5 – Ross Pond Site in Marion County, Florida





180 Hydrogeology, Water Quality, and Well Construction at the ROMP 119.5 – Ross Pond Site in Marion County, Florida





182 Hydrogeology, Water Quality, and Well Construction at the ROMP 119.5 – Ross Pond Site in Marion County, Florida





184 Hydrogeology, Water Quality, and Well Construction at the ROMP 119.5 – Ross Pond Site in Marion County, Florida





186 Hydrogeology, Water Quality, and Well Construction at the ROMP 119.5 – Ross Pond Site in Marion County, Florida























194 Hydrogeology, Water Quality, and Well Construction at the ROMP 119.5 – Ross Pond Site in Marion County, Florida





























204 Hydrogeology, Water Quality, and Well Construction at the ROMP 119.5 – Ross Pond Site in Marion County, Florida

















210 Hydrogeology, Water Quality, and Well Construction at the ROMP 119.5 – Ross Pond Site in Marion County, Florida





212 Hydrogeology, Water Quality, and Well Construction at the ROMP 119.5 – Ross Pond Site in Marion County, Florida





214 Hydrogeology, Water Quality, and Well Construction at the ROMP 119.5 – Ross Pond Site in Marion County, Florida





216 Hydrogeology, Water Quality, and Well Construction at the ROMP 119.5 – Ross Pond Site in Marion County, Florida





218 Hydrogeology, Water Quality, and Well Construction at the ROMP 119.5 – Ross Pond Site in Marion County, Florida

















224 Hydrogeology, Water Quality, and Well Construction at the ROMP 119.5 – Ross Pond Site in Marion County, Florida





























234 Hydrogeology, Water Quality, and Well Construction at the ROMP 119.5 – Ross Pond Site in Marion County, Florida

















240 Hydrogeology, Water Quality, and Well Construction at the ROMP 119.5 – Ross Pond Site in Marion County, Florida












244 Hydrogeology, Water Quality, and Well Construction at the ROMP 119.5 – Ross Pond Site in Marion County, Florida





246 Hydrogeology, Water Quality, and Well Construction at the ROMP 119.5 – Ross Pond Site in Marion County, Florida























254 Hydrogeology, Water Quality, and Well Construction at the ROMP 119.5 – Ross Pond Site in Marion County, Florida





























264 Hydrogeology, Water Quality, and Well Construction at the ROMP 119.5 – Ross Pond Site in Marion County, Florida













































Appendix E. Geophysical Log Suites for the ROMP 119.5 Well Site in Marion County, Florida

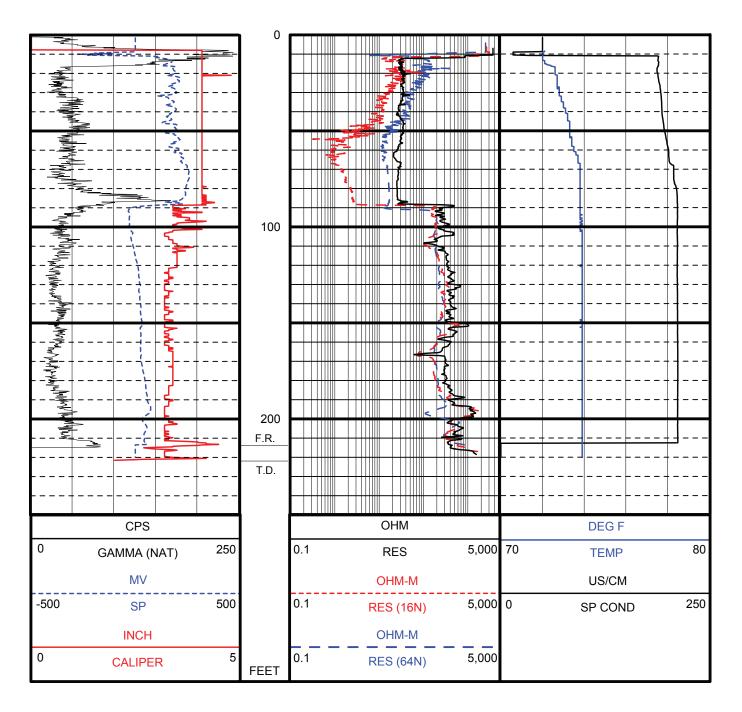


Figure E1. Geophysical log suite for core hole 1 from land surface to 220 feet bls conducted at the ROMP 119.5 well site. Logging was performed on March 23, 2005, using tools 9074C (caliper/gamma) and 8044C (multi-tool). Casing at the time of logging was 4-inch temporary steel set at 87 feet bls. The vertical axis scale is 2 inches per 100 feet. Horizontal axes for tracks 1 and 3 are linear and track 2 is logarithmic.

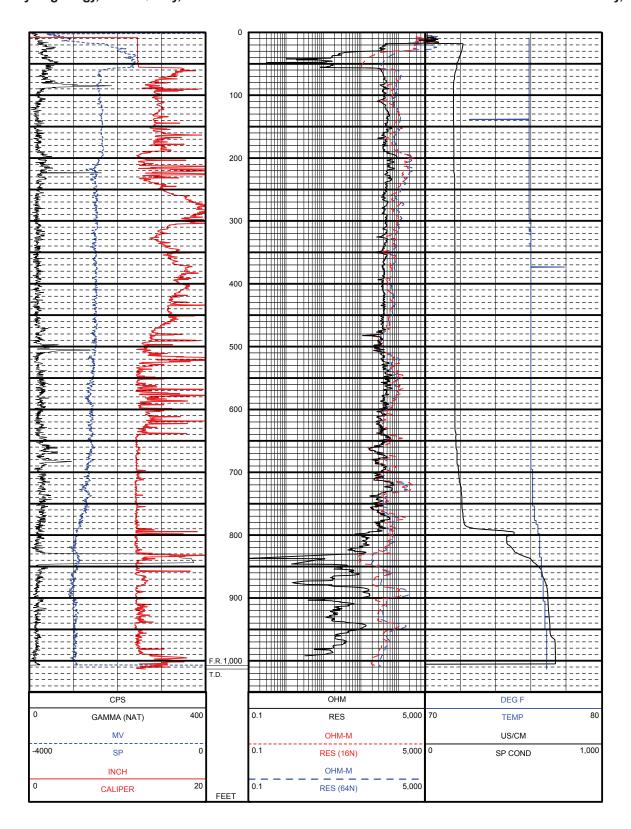


Figure E2. Geophysical log suite for core hole 2 from land surface to 1,013 feet bls conducted at the ROMP 119.5 well site. Logging was performed on November 9, 2007, using tools 9165C (caliper/gamma) and 8044C (multi-tool). Casing at the time of logging was 12-inch steel set at 55 feet bls. The vertical axis scale is 0.65 inches per 100 feet. Horizontal axes for tracks 1 and 3 are linear and track 2 is logarithmic.

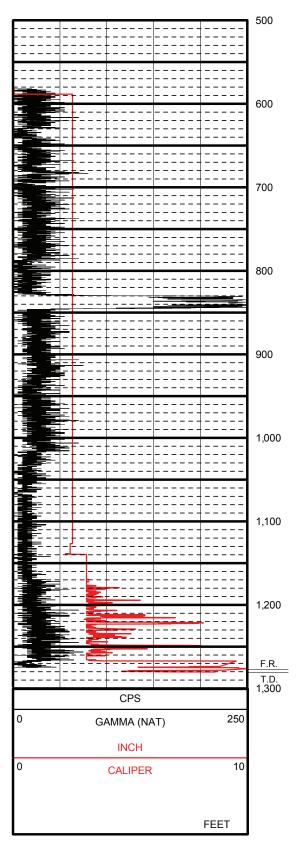


Figure E3. Geophysical log suite for core hole 2 from 581 to 1,281 feet bls conducted at the ROMP 119.5 well site. Logging was performed on May 6, 2008, using tool 9165C (caliper/gamma). Casing at the time of logging was 2.5-inch temporary steel set at 1,137 feet bls and 3-inch temporary steel set at 1,176 feet bls. The vertical axis scale is 0.9 inches per 100 feet.

Appendix F. Slug Test Data Acquisition Sheets for the ROMP 119.5 Well Site in Marion County, Florida

SLUG TEST - DATA ACQUISITION SHEET ST NO. **General Information** Wellsite: ROMP 119.5 - Ross Pond Date: 3/11/05 Well: Corehole 1 Performed by: JL, CK, TD Test Interval (ft - ft bls) Well Depth (ft bls) 100 Date of Last Development Test Casing Height (ft als) 5.05 Test Casing Diameter (in) 411 Initial Static WL (ft btoc) 15.31,10,26 6/2 Final Static WL (ft btoc) Test Casing Type HW 75' Slot Size & Filter Pack Type Test Interval Length (ft) Annulus Casing Height (ft als) Initial Annulus WL (ft btoc) NIA

	Type (psi)	Serial No.	Purpose 8	Depth (ft btoc)	Reading in air (ft)	Submergence (ft)
Transducer #1	15	5596	test casing	HW-21.81	0.006	
Transducer #2	10	7036	pressure		0.003	
Transducer #3			annulus		,	
	Spacer Length _ Spacer OD Comments: _	N/A N/A Log-Imin S	Surface Mode	*	▼ static 1	alling head test)

	Test A	Test B	Test C	Test D
Target Diplacement (ft)	5	2	5	
Initiation method	preumodic (HW)	preunalic (HW)	pnematic (HW)	<u> </u>
Rising/Falling head	rising	· rising	rising	
Pre-test XD #1	6.33	6.29	4.33	1000
Pre-test XD #2	5.12	2.25	5.10	
Expected Displacement (ft)	5,12	2.231	5.10	
Observed Displacement (ft)	4.32	1.686	3.63	
Slug Discrepancy (%)	16 w/o	240/0	29 M	
Max Rebound above Static				
Post-test XD #1. Residual Dev. from H _o (%)	6.29	6.31	6.30	
Data Logger File Name	r 114,5_PTIA_ 25-100	-119.5_P71B-25-100	1119.5_ PTIC-25-100	-
Specific Conductance (uS)	245	. #	· H	
Temperature (C)	21.4	μ.	. 71	
Lithology K _h	Packstone/Grainstone	. 11	11	
Other				1839
Comments	No packer, no space	-, 4"HW@25'2/s	. 4" pnewatic Lead	

SLUG TEST - DATA ACQUISITION SHEET ST NO. 2 **General Information** Wellsite: ROMP 119.5 - Ross Pond Date: 3/15/05 Well: Corehole 1 Performed by: JL,CK Well Depth (ft bls) Test Interval (ft - ft bls) 104-140 140 Test Casing Height (ft als) Date of Last Development 5.9 3/15/05 Test Casing Diameter (in) Initial Static WL (ft btoc) 2.38 Test Casing Type NQ Final Static WL (ft btoc)

Slot Size & Filter Pack Type

Initial Annulus WL (ft btoc) 12.30, 10.9 L/s

Test Interval Length (ft)

Annulus Casing Height (ft als)

36

1.4

	Type (psi)	Serial No.	Purpose &	Depth (ft btoc)	Reading in air (ft)	Submergence (ft)
Transducer #1	15	5596	test casing	22.7 (NQ)	0.021	
Transducer #2	10	7036	pressure		0.009	
Transducer #3	20	6473	annulus	15	0.004	
		/ 1.1		A	displ 1	
(0.8)				ostart *	▼ static	wL

	Test A	Test B	Test C	Test D
Target Diplacement (ft)	4	2	4	
Initiation method	pnematic	pnemiatic	pnermatic	
Rising/Falling head	rising	rising	rising	
Pre-test XD #1	5.6	5.83	4.31	
Pre-test XD #2	4.26	2.38	2.64	
xpected Displacement (ft)	4.26	2.36	4.31	
bserved Displacement (ft)	3.97	2,29	4.23	
Slug Discrepancy (%)	- 1	340	2%	v
lax Rebound above Static		A CANADA MANANA MANANA		
Post-test XD #1	5.22	5.24	5.25	
Residual Dev. from H _o (%)		5		
Data Logger File Name	r119.5-PT2A-104-140	-119.5-8TDB-104-140	-119.5_PT21-104-140	
Specific Conductance (uS)	305	11	11	
Temperature (C)	22.8	11	11	
Lithology	Dolomitic Packstone	11	. 11	
K _h				
Other				
Comments	Packer set @ 104'	bls. HWA 27'bls	. No preunatic has	d wloldspa
7	7ft x 1"diam) 10			- 10/4 5/4

SLUG TEST - DATA ACQUISITION SHEET ST NO. 3 **General Information** Wellsite: ROMP 119.5 - Ross Pond Date: Performed by: JL, CK, TD Well: Corehole 1 Well Depth (ft bls) Test Interval (ft - ft bls) 197-220 220 Test Casing Height (ft als) Date of Last Development 6,05 3/21/05 Test Casing Diameter (in) Initial Static WL (ft btoc) 2.38 18.18, 12.13615 Test Casing Type Final Static WL (ft btoc) NQ Test Interval Length (ft) Slot Size & Filter Pack Type NIA 23 Annulus Casing Height (ft als) 12.35, 70.95 6/5 Initial Annulus WL (ft btoc) 1.4

	Type (psi)	Serial No.	Purpose &	Depth (ft btoc)	Reading in air (ft)	Submergence (ft)
Transducer #1	15	5596	test casing	23.68 (NG)	0.009	
Transducer #2	10	703C	pressure		0.016	
Transducer #3	20	6473	annulus	15 (HW)	0.003	
Color		on-Imin, sur		start *	▼ static	alling head test)

	Test A	Test B	Test C	Test D
Target Diplacement (ft)	4	2	4	2
Initiation method	pneumatic	pneumatic	pneumatic	· presmatic
Rising/Falling head	risina	rising	rising	rising
Pre-test XD #1	5.31	5.31	5,43	5.14
Pre-test XD #2	0.02	0.02	0.05	0.01
Expected Displacement (ft)	4.325	2.633	4.01	2.25
Observed Displacement (ft)	4.240	1.686	3.60	1.85
Slug Discrepancy (%)	2%	172/0	10%	1840
Max Rebound above Static				
Post-test XD #1	5.31	5.13	5.14	5:17
Residual Dev. from H _o (%)	04.	3%	5%	1.%
Data Logger File Name	-117.5.PT3A-197-220	r119,5-PT3B-197-200	-119.5-PT3C-197-2	20-r14.5-PT3D-1
Specific Conductance (uS)	264	rt.	//	//
Temperature (C)	22.9	" ii	"	1/
Lithology K _h	fractured Dolostone		"	11
Other				
Comments	Press. Gause malfunct 17f1 x 14diam), old			

Note: This issue may have stightly offset subsequent tests (after 3A) - wh appear off by 1,2'

Re-Attempt of PT#3 *

Wellsite: R	OMP 119.5 - Ross Pond	Date: 3/14/
Well: C	orehole 1	Performed by: Jと, Ť
Well Depth (ft bls)	225	Test Interval (ft - ft bls) 197-225
Test Casing Height (ft als)	4.98 5.74	Date of Last Development 3/24/05
Test Casing Diameter (in)	2.38	Initial Static WL (ft btoc) 17,70 . 11,94 bl
Test Casing Type	NQ	Final Static WL (ft btoc) 17.69
Test Interval Length (ft)	28	Slot Size & Filter Pack Type N/A
Annulus Casing Height (ft als)	1,4	Initial Annulus WL (ft btoc) //. 8, 10, 4 b/s

	Type (psi)	Serial No.	Purpose &	Depth (ft btoc)	Reading in air (ft)	Submergence (ft)
Transducer #1	15	5596	test casing	24.2 (Na)	0.014	
Transducer #2	10	7034	pressure		-6.011	
Transducer #3	20	6473	annulus	20 (HW)	0,005	
(0/1)	Data Logger _/ Spacer Length _	HERMIT3000 (ecresy)	X		ossible rebound (or max falling head test)

82	Test A	Test B	Test C	Test D
Target Diplacement (ft)	4	2.5	4	5
Initiation method	pnematic	preumatic	pnermatic	prematic
Rising/Falling head	rising	rising	risina	risins
Pre-test XD #1	6.45	6.45	6.40	6,47
Pre-test XD #2	8.04	8.06	8.07	8.07
Expected Displacement (ft)	4.03	2.55	3.94	5.67
Observed Displacement (ft)	3.91	2.50	3.45	5,16
Slug Discrepancy (%)	3%	2%	8%	2%
Max Rebound above Static				
Post-test XD #1	6.45	6.46	6,46	6.47
Residual Dev. from H _o (%)				
Data Logger File Name	RP_PT4A-197.225	AP-PT4B-197-225	RP-PT4C-197-225	RP-PT4D-197-225
Specific Conductance (uS)	24.5 CONTROL 1	· li	Ц	//
Temperature (C)	22.9	1/	71	11
Lithology	fractured Dolostone	U	11	· /ı
, K _h				
Other	785		50000	

Comments NO pne matic head woold spacer (7ft x 1"), old prifice (0.51" diam)

* Spec. Cond. from WQ#3 (previous test, same interval), Packer set@ 197 ft

Notes: Slug Discrepancy <10%; Residual Deviation from Ho < 5%; and Maximum Rebound < Spacer Placement above Static

ST NO.

Wellsite: R0	OMP 119.5 - Ross Pond		Date: 4/20/05
Well: Co	orehole 1	Perfor	med by: JL,TD
Well Depth (ft bls)	285	Test Interval (ft - ft bls)	247-285
Test Casing Height (ft als)	6.66	Date of Last Development	4/19/05
Test Casing Diameter (in)	2.38	Initial Static WL (ft btoc)	16.70, 10.04 6/5
Test Casing Type	NQ	Final Static WL (ft btoc)	16.67
Test Interval Length (ft)	38	Slot Size & Filter Pack Type	NIA
Annulus Casing Height (ft als)	1,4	Initial Annulus WL (ft btoc)	11.32. 9.92 3/5

- comme	Type (psi)	Serial No.	Purpose &	Depth (ft btoc)	Reading in air (ft)	Submergence (ft)
Transducer #1	15	5594	test casing	229 (NQ)	0.002	
Transducer #2	10	7036	pressure		0.019	
Transducer #3	20	6473	annulus	20 (HW)	-0.002	
(011)		7 ft	chiley.)	X		ossible rebound (or max
(e11)	Spacer Length _ Spacer OD Comments: _	7 ++	. mode, 0.0@	stort #		falling head test)

est Data		* Invalid		
	Test A	(Test B)	Test C	Test D
Target Diplacement (ft)	4	2.5	Ч	2,5
Initiation method	prematic	preumatic	prematic	prematic
Rising/Falling head	rising	rising	rising	vising
Pre-test XD #1	6.14	6.15	6.15	6.15
Pre-test XD #2	8.51	8.51	8.51	8.51
Expected Displacement (ft)	4.04	2.49	3.97	2.57
Observed Displacement (ft)	3,85	2.15	3.72	2.66
Slug Discrepancy (%)	5a/.	140/0	6 %	60%
Max Rebound above Static				
Post-test XD #1	6.15	6.15	6.15	6.15
Residual Dev. from H _o (%)				
Data Logger File Name	RP- PT 5A - 247-285	PP. PTSB_ 247-285	RP- PTSC - 247-285	RP-PT5D-247-28
Specific Conductance (uS)	279	H	11	11
Temperature (C)	24.1	ıı ı	1)	11
Lithology	Wackestone/Grainstone	11	11	71
Kh				
Other	**************************************			
Comments	Test Binnedid /14	10/ skadese.) man	be leaking from p	adear Na me unati

Comments Test B invalid. / 14% slugdesc.), man be leaking from packer. No premotic head moldspacer (7ffx1"), old orifice (0.51" diam), Packer setta 2474 bls

ST NO. 6

Wellsite: RC	MP 119.5 - Ross Pond		Date: 4/25/05
Well: Co	rehole 1	Perfo	rmed by: JL,CK, TD
Well Depth (ft bls)	365	Test Interval (ft - ft bls)	321-365
Test Casing Height (ft als)	4.82	Date of Last Development	4/25/05
Test Casing Diameter (in)	2.38	Initial Static WL (ft btoc)	16.53,11.71 6/5
Test Casing Type	Na	Final Static WL (ft btoc)	14.58
Test Interval Length (ft)	44	Slot Size & Filter Pack Type	N/A
Annulus Casing Height (ft als)	1.4	Initial Annulus WL (ft btoc)	12.75, 11.36/5

	Type (psi)	Serial No.	Purpose &	Depth (ft btoc)	Reading in air (ft)	Submergence (ft)
Transducer #1	15	5594	test casing	23.03 (Na)	0.004	
Transducer #2	10	7034	pressure		0.007	
Transducer #3	20	6473	annulus	20 (HW)	-0.014	
	Spacer Length _ Spacer OD	. /"	mode, 0.0 p	.1. + *	▼ static	falling head test)

9 3 50	Test A	Test B	Test C	Test D
Target Diplacement (ft)	4	2.5	4	5
Initiation method	pnermatic	preimatic	prematic	pneumatic
Rising/Falling head	rising	rising	risins	rising
Pre-test XD #1	6.47	6.16 moss.	6,20	6.16
Pre-test XD #2	8.05	8.06	8.06	8.07
Expected Displacement (ft)	3,95	2.42	3.91	4.92
Observed Displacement (ft)	3.60	2.39	3.82	4.79
Slug Discrepancy (%)	946	1%	2%	34
Max Rebound above Static				
Post-test XD #1				
Residual Dev. from H _o (%)				
Data Logger File Name	RP. PT6A_321-365	RP-PTCB-321-365	RP- PTCC- 321-365	RP. PT6D-321-36
Specific Conductance (uS)	290 .	11	11	"
Temperature (C)	25.0	11	11	II.
Lithology	Packstone/Wackstone	h	η	"
K _h				
Other				
Comments	NO prematic ho	ad Packer set @	321ft bls, old spa	cer (7ft x1").
	Id orifice (0,51			

ST NO. **General Information** Wellsite: ROMP 119.5 - Ross Pond Date: 4/28/05 Well: Corehole 1 Performed by: JL, CK, TD 445 361-445 Well Depth (ft bls) Test Interval (ft - ft bls) Test Casing Height (ft als) Date of Last Development 4/08/05 41.59 Initial Static WL (ft btoc) 17.57, 12.18 6/s Test Casing Diameter (in) 2.38 Final Static WL (ft btoc) 17.55 Test Casing Type NQ Test Interval Length (ft) Slot Size & Filter Pack Type 84 NIA Annulus Casing Height (ft als) Initial Annulus WL (ft btoc) 1.4

	Type (psi)	Serial No.	Purpose &	Depth (ft btoc)	Reading in air (ft)	Submergence (ft)
Transducer #1	15	3594	test casing	24,0 (NO)	0,011	
Transducer #2	10	7036	pressure		0,010	
Transducer #3	20	6473	annulus	20 (HW)	-0.006	
	Spagger I anoth					ossible rebound (or max
		og-Iministrfit esting Began:		1 t	displ. f	falling head test)

	Test A	Test B	Test C	Test D
Target Diplacement (ft)	4 .	2.5	4	5
Initiation method	promatic	prematic	pnermatic	prevnatic
Rising/Falling head	rising	rising	rising	rising
Pre-test XD #1	6.45	6.45	6.45	6.46
Pre-test XD #2	7.81	7.81	7.81	7.81
expected Displacement (ft)	4.10	2.51	4.16	5,08
bserved Displacement (ft)	3.96	2.43	4.11	4.71
Slug Discrepancy (%)	3%	54.	176	3 4/0
Max Rebound above Static				
Post-test XD #1	6.45	6.45	6.44	6.46
Residual Dev. from H _o (%)				
Data Logger File Name	RP- PT7A-361-445	fu		Section 1
Specific Conductance (uS)	293	it	11	и
Temperature (C)	22.7	11	11	11
Lithology k	uckstone/Packstone	Li .	ų .	11
K _h				
Other				
Comments.	Va prematicher	d. Packerseta:	361 ft bls. old sp.	ver (1ft x1"
	old prifice (0.51" dia	, ,		

ST NO. 8

Wellsite: R	OMP 119.5 - Ross Pond	Date: 5/4/05
Well: Co	orehole 1	Performed by: JL, CK, TD
Well Depth (ft bls)	505	Test Interval (ft - ft bls) 456 - 505
Test Casing Height (ft als)	4.95	Date of Last Development 5/3/os
Test Casing Diameter (in)	2.38	Initial Static WL (ft btoc) 18.51, 13.56 6/5
Test Casing Type	NQ	Final Static WL (ft btoc) 18.39
Test Interval Length (ft)	49	Slot Size & Filter Pack Type N/A
Annulus Casing Height (ft als)	1.4	Initial Annulus WL (ft btoc)

	Type (psi)	Serial No.	Purpose &	Depth (ft btoc)	Reading in air (ft)	Submergence (ft)
Transducer #1	15	5596	test casing	25 (NO)	0,018	
Transducer #2	10	7036	pressure		0.014	
Transducer #3	20	6473	annulus	20 (HW)	6:007	
		HERMITSOOD (LIRLEY.)			ossible rebound (or max
e e	Spacer Length _ Spacer OD Comments: <u>/</u>	Tft 1" -ost Imin , surf. n esting Bayan: 1	node, 0.0@ cfa	rc† †		falling head test)

	Test A	Test B	Test C	Test D
Target Diplacement (ft)	2.5	4	Ч	3
Initiation method	prematic	prementic	precunatio	previolic
Rising/Falling head	rising	riking	rising	rising
Pre-test XD #1	6.56	6.56	6.56	6.58
Pre-test XD #2	4.84	6.84	6.84	6.84
Expected Displacement (ft)	2.41	3.92	4.0	3.0
Observed Displacement (ft)	2.08	3.77	3.84	2.79
Slug Discrepancy (%)	14%	44/0	4%	7%
Max Rebound above Static	0.8 			
Post-test XD #1	6.56	6,54	6.58	6.59
Residual Dev. from H _o (%)				
Data Logger File Name	P- PT8A- 456-565	_		
Specific Conductance (uS)	414 .	lt	//	//
Temperature (C)	25.0	11	11	"
Lithology U	Inchestone/Mudstone	L	U	п
K _h				
Other				

ST NO. 9

		HOLD TO SEE THE SECOND	OT NO.
eneral Information	a mily		
Wellsite; R	OMP 119.5 - Ross Pond		Date: 5/12/05
Well: Co	orehole 1	Perfo	rmed by: JL, CK, TD
Well Depth (ft bls)	565	Test Interval (ft - ft bls)	536-565
Test Casing Height (ft als)	4.63	Date of Last Development	5/12/05
Test Casing Diameter (in)	2.38	Initial Static WL (ft btoc)	18.95, 14.32 6/5
Test Casing Type	NO	Final Static WL (ft btoc)	18.95
Test Interval Length (ft)	29	Slot Size & Filter Pack Type	NA
Appulus Casing Height (ft als)	14	Initial Annulus WI (ft btoc)	

	Type (psi)	Serial No.	Purpose &	Depth (ft btoc)	Reading in air (ft)	Submergence (ft)
Transducer #1	15	5596	test casing	25 (NG)	0.004	
Transducer #2	10	7034	pressure		-0.002	
Transducer #3	20	6473	annulus	20 (HW)	-0.015	16
	Spacer Length _ Spacer OD	. /"	. mode, 0.0@ st		□ ∇ static	falling head test)

	Test A	Test B	Test C	Test D
Target Diplacement (ft)	4	2.5	2.5	
Initiation method	prematic	preimatic	preimatic	
Rising/Falling head	rising	risins	rising	
Pre-test XD #1	6.04	6.04	6.05	
Pre-test XD #2	7.09	7.09	7.1	
expected Displacement (ft)	4,03	2.35	2.519	
bserved Displacement (ft)	3.77	2.44	2.624	
Slug Discrepancy (%)	6.5%	44.	4%	
Max Rebound above Static	25 			
Post-test XD #1	6.04	6.04	6.05	
Residual Dev. from H _o (%)				
Data Logger File Name	P-PT9A-534-545	RP. P7913-534-545	RP_PT9C-534-565	
Specific Conductance (uS)	1045	11	"/	
Temperature (C)	25.1	11	W .	
Lithology	Wackestone	11	11	
K _h				
Other		4		
Comments	NB promatiche	nd. Packer set @ 5	36 ftb/s, old space	- 6ft x1"
	old orifice 10.5			

ST NO. 10

Wellsite: ROMP 119.5 - Ross Pond		Date: 5/19/
Well: Co	orehole 1	Performed by: JL,C
Well Depth (ft bls)	637	Test Interval (ft - ft bls) 670-637
Test Casing Height (ft als)	4.92	Date of Last Development 5/18/55
Test Casing Diameter (in)	2.38	Initial Static WL (ft btoc) 19.66, 14.74 b)
Test Casing Type	NQ	Final Static WL (ft btoc) / 9.64
Test Interval Length (ft)	27	Slot Size & Filter Pack Type N/A
annulus Casing Height (ft als)	1.4	Initial Annulus WL (ft btoc)

	Type (psi)	Serial No.	Purpose &	Depth (ft btoc)	Reading in air (ft)	Submergence (ft)
Transducer #1	20	6473	test casing	26 (NO)	-0.016	
Transducer #2	10	7036	pressure		- 0.006	2000
Transducer #3	20	6493	annulus	20 (HW)	-0.001	
	Data Logger _ Spacer Length	HERM 173000	(eureey)			ossible rebound (or max falling head test)

	Test A	Test B	Test C	Test D
Target Diplacement (ft)	2	4	3	2
Initiation method	precimatic	prematic	pnematic	prevmatic
Rising/Falling head	rising	risins	rising	nising
Pre-test XD #1	6.36	6.37	6.37	6.37
Pre-test XD #2	6.87	6.88	6.88	6.88
Expected Displacement (ft)	1.97	3.98	3.01	201
Observed Displacement (ft)	2.02	3.94	2.75	1.70
Slug Discrepancy (%)	2 %	14/0	94/6	5 %
Max Rebound above Static				
Post-test XD #1	6.36	6.37	6.37	6.37
Residual Dev. from H _o (%)				
Data Logger File Name	RP_PT10A_610-637	RP- PTIOB- 610-637	RP_PTIOC-610-637	RP_ DTIOD-610-6
Specific Conductance (uS)	1746			
Temperature (C)	25.8			
Lithology	Pack stone			
, K _h				
Other	#1 J		2 VIII -	

old or: file (6.51" diam.)

Notes: Slug Discrepancy <10%; Residual Deviation from H_o < 5%; and Maximum Rebound < Spacer Placement above Static

eneral Information		ST NO. /	/
	MP 119.5 - Ross Pond	Date: 5/24/05	-
Well: Co	rehole 1	Performed by: JL, CK, 7	_
Well Depth (ft bls)	680	Test Interval (ft - ft bls) 656 - 680	
Test Casing Height (ft als)	4.21	Date of Last Development 5/26/05	
Test Casing Diameter (in)	2.38	Initial Static WL (ft btoc) 19.82, 15:61 61s	
Test Casing Type	NO	Final Static WL (ft btoc)	
Test Interval Length (ft)	24	Slot Size & Filter Pack Type N/A	
Annulus Casing Height (ft als)	1,4	Initial Annulus WL (ft btoc)	

D. Carrie	Type (psi)	Serial No.	Purpose &	Depth (ft btoc)	Reading in air (ft)	Submergence (ft)
Transducer #1	15	6292	test casing	26 (NO)	0.020	
Transducer #2	10	7034	pressure		0,008	& Notused, Pour
Transducer #3	20	6493	annulus	20 (NW)	-0.006	
	Spacer OD.	. 1.25"		, , ,	□ ∇ static	falling head test)
	Comments: <u>/</u>	esting Began.		nar' I		

	Test A	Test B	Test C	Test D
Target Diplacement (ft)	3.32 (5/25)	7		
Initiation method	Pour - in 5/15			
Rising/Falling head	Falling			
Pre-test XD #1	8.5	- not recovered	2.45	31 34.70511
Pre-test XD #2	6.33		1112-21-21	
Expected Displacement (ft)				
Observed Displacement (ft)				
Slug Discrepancy (%)	\$) 			
Max Rebound above Static	tis nec		505 (30,000,00	
Post-test XD #1	1,0,0,0,0,0			
Residual Dev. from H₀ (%)				
Data Logger File Name	P- PT11A-656-680	January and the second		
Specific Conductance (uS)	120	V 70 - 1	Cinl's	
Temperature (C)	25.0	. Used temp. from #		
Lithology				
K _h				200
Other				270
Comments /	Vew Corehole OD = :	3.032" due to bitch	ange, Packers	eta cs6ff bl
The state of the s		"diam.), old space	,	

SLUG TEST - DATA ACQUISITION SHEET ST NO. 12 **General Information** Wellsite: ROMP 119.5 - Ross Pond Date: 6/9/05 Performed by: JL, TD Well: Corehole 1 Well Depth (ft bls) 860 Test Interval (ft - ft bls) Date of Last Development Test Casing Height (ft als) 4.83 Test Casing Diameter (in) Initial Static WL (ft btoc) 20,43. 2.38 Final Static WL (ft btoc) 20.37 Test Casing Type NO Slot Size & Filter Pack Type Test Interval Length (ft) 40 Initial Annulus WL (ft btoc) Annulus Casing Height (ft als) 1.4

	Type (psi)	Serial No.	Purpose &	Depth (ft btoc)	Reading in air (ft)	Submergence (ft)
Transducer #1	10	7036	test casing	25 (NQ)	0.005	
Transducer #2			pressure			
Transducer #3	20	6493	annulus	20 (HW)	-0.003	
	Spacer Length _ Spacer OD.				▼ static	

	Test A	Test B	Test C	Test D
Target Diplacement (ft)	1	2	I	
Initiation method	Pour-in Slug	Pour-in Slug	Pour-in Slus	
Rising/Falling head	Falling	Falling	Falling	
Pre-test XD #1	4.63	4,66	4.67	413000
Pre-test XD #2	6.69	4.70	4.69	
Expected Displacement (ft)	NA	N/A	N/A	
Observed Displacement (ft)	0.675	1,677	0.752	
Slug Discrepancy (%)	N/A	NA	N/A	*
Max Rebound above Static	*			
Post-test XD #1	4.66	4.67	4.69	
Residual Dev. from H _o (%)				
Data Logger File Name	RP. PTIDA_820-860	RP. PT1213-820-840	RP-PT126-820-860	
Specific Conductance (uS)	2290	μ	ıt	
Temperature (C)	24.5	11	ti .	
Lithology	PACKSTONE	11	15	- 85
K _h			1977 at 11 12 1 2 2 2 2 2 2 2 2 2 2 2 2 2 2 2	
Other	4 6	2 2 2000	Contract Con	

new orifice (0.75 "diam.)

SLUG TEST - DATA ACQUISITION SHEET ST NO. 13 **General Information** Wellsite: ROMP 119.5 - Ross Pond Date: 6/16/05 Performed by: JL, TD, CK Well: Corehole 1 Well Depth (ft bls) 1010 Test Interval (ft - ft bls) 980-1010 Test Casing Height (ft als) 4.73 Date of Last Development 6/16/05 Test Casing Diameter (in) Initial Static WL (ft btoc) 2.38 18.58, 13.85 6/5 Test Casing Type Final Static WL (ft btoc) 18.85 NO Test Interval Length (ft) Slot Size & Filter Pack Type 30 Annulus Casing Height (ft als) Initial Annulus WL (ft btoc) 1,4

	Type (psi)	Serial No.	Purpose &	Depth (ft btoc)	Reading in air (ft)	Submergence (ft)
Transducer #1	15	6292	test casing	26 (NB)	0.016	
Transducer #2	10	7036	pressure		0.015	
Transducer #3	20	6493	annulus	20 (HV)	0,002	
*		HERMIT3000 €	TO ALL CONTRACTOR	\$ (HW)	max po	ossible rebound (or max falling head test)

	Test A	Test B	Test C	Test D
Target Diplacement (ft)	4	2	3	4
Initiation method	prematic	pneimatic	pnermatic .	pre-matic
Rising/Falling head	rising	rising	vising	rising
Pre-test XD #1	7.42	7.42	7.42.	7.41
Pre-test XD #2	7.18	7.17	7.17	7.17
Expected Displacement (ft)	4.04	2.11	3.01	4.14
Observed Displacement (ft)	4.14	2.01	2.89	3.97
Slug Discrepancy (%)	3%	5%	4%	. 440
Max Rebound above Static	4			
Post-test XD #1				
Residual Dev. from H _o (%)				
Data Logger File Name	RP_ PT13A - 980-1010	RP_PTBB_980-1010	RP_PT13C-980-1010	RP-PT13D-980-101
Specific Conductance (uS)	1687	И	1/	11
Temperature (C)	27.3	1/	н	11
Lithology	Grainstone.	11	"	/1
K _h			201922	
Other	23 10 1			
	1/ / 1 -	- 116.11	Packerset & 980	0111 11

Same test as ST13 La New spacer *

Wellsite: RC	MP 119.5 - Ross Pond		Date: 6/17/05	
Well: Corehole 1		Performed by: TD, CK		
Well Depth (ft bls)	1010	Test Interval (ft - ft bls)	980-1010	
Test Casing Height (ft als)	4.73	Date of Last Development	6/16/05	
Test Casing Diameter (in)	2.38	Initial Static WL (ft btoc)	18.85,14.126/	
Test Casing Type	NO	Final Static WL (ft btoc)	18.85	
Test Interval Length (ft)	30	Slot Size & Filter Pack Type	N/A	
Annulus Casing Height (ft als)	1.4	Initial Annulus WL (ft btoc)		

	Type (psi)	Serial No.	Purpose &	Depth (ft btoc)	Reading in air (ft)	Submergence (ft)
Transducer #1	15	6292	test casing	26 (NQ)	-0.001	
Transducer #2	10	7036	pressure		0.004	
Transducer #3		· .	annulus	*		
	Data Logger H Spacer Length	10ft	(CURLEY)	A		ossible rebound (or max falling head test)

	Test A	Test B	Test C	Test D
Target Diplacement (ft)	4	2	3	4
Initiation method	prematic	pnermatie	presmatic	prematic
Rising/Falling head	rising	rising	risins	rising
Pre-test XD #1	7.24	7.24	7,23	7.24
Pre-test XD #2	NIA	NA	NIA	NA
Expected Displacement (ft)	3.991	1.999	3,051	3,935
Observed Displacement (ft)	4.037	1,877	3,059	3.819
Slug Discrepancy (%)	140	6%	0.3%	3%
Max Rebound above Static	593		200	
Post-test XD #1 Residual Dev. from H _o (%)	7.23	7.24	7.24	7.24
Data Logger File Name	RP- ST14A- 980-1010	RP_ 571413-780-1010	RP 57146-980-1010	RP-STHD-980-1
Specific Conductance (uS)	1687 .	11	//	"/
Temperature (C)	27.3	1/	. "/	4
Lithology K _h	Grainstone	4	n ,	" .
Other	NA a most lend	Palearen la asn	Abls, newspacer	1051 × 1125").

New or : fice (0.75 "diam.)

Notes: Slug Discrepancy <10%; Residual Deviation from Ho < 5%; and Maximum Rebound < Spacer Placement above Static

Wellsite: R0	OMP 119.5 - Ross Pond		Date:	7/11/05
Well: Co	orehole 1	Perform	ned by:	JL, TD
Well Depth (ft bls)	1070	Test Interval (ft - ft bls)	1050-	1070
Test Casing Height (ft als)	4.31	Date of Last Development	7/11/1	3610
Test Casing Diameter (in)	2.38	Initial Static WL (ft btoc)	17,3/, 1	3.06/5
Test Casing Type	NQ	TELEN - 1 - 1 - 1 - 1 - 1 - 1 - 1 - 1 - 1 -	17.40	
Test Interval Length (ft)	20	Slot Size & Filter Pack Type	NI	A
annulus Casing Height (ft als)	1.4	Initial Annulus WL (ft btoc)		

120	Type (psi)	Serial No.	Purpose &	Depth (ft btoc)	Reading in air (ft)	Submergence (ft)
Transducer #1	15	6292	test casing	23(NQ)	0,008	
Transducer #2	10	7034	pressure		-0.149	
Transducer #3	20	6493	annulus	20 (HW)	-0.014	
		HERMT3000 (C	(RLEY)			ossible rebound (or max
	Spacer Length _ Spacer OD Comments: _/		made, 0.00s	start #		falling head test)

2.40	Test A	Test B	Test C	Test D
Target Diplacement (ft)	4	2	3	4
Initiation method	prematic	pnermatic	prevmate	pnermatie
Rising/Falling head	rising	rising	nisina	rising
Pre-test XD #1	5.68	5.66	5.62	5.61
Pre-test XD #2	8.40	8.40	8.40	8,40
Expected Displacement (ft)	4.08	1.55	2.48	3.69
Observed Displacement (ft)	3.78	1.57	2.48	3,82
Slug Discrepancy (%)	7%	. 0%	odo	04
Max Rebound above Static	•			
Post-test XD #1	5.66	5.65	5,41	5.61
Residual Dev. from H _o (%)				
Data Logger File Name K	- ST ISA-1050-1070	RP_STISB_1050-1070	RP_STISC-1050-1070	RP- STISD - 1050-107
Specific Conductance (uS)	1832	ų	(I	11
Temperature (C)	20.4	IJ	n,	"
Lithology 6	rainstone / Puckstone	И	А	"
K _h				
Other				
Comments A	10 precuration head	Packer set @ 1050+	4 6/s, new spacer	(10f+ x1.625")

Wellsite: R0	OMP 119.5 - Ross Pond	VII.29	Date: 7/14/05
Well: Co	orehole 1	Perfor	med by: JL, TD
Well Depth (ft bls)	1130	Test Interval (ft - ft bls)	1105-1130
Test Casing Height (ft als)	4.52	Date of Last Development	7/14/05
Test Casing Diameter (in)	2.38	Initial Static WL (ft btoc)	17.19,12.676/5
Test Casing Type	NO	Final Static WL (ft btoc)	17.21
Test Interval Length (ft)	25	Slot Size & Filter Pack Type	NA
nnulus Casing Height (ft als)	1.4	Initial Annulus WL (ft btoc)	

	Type (psi)	Serial No.	Purpose &	Depth (ft btoc)	Reading in air (ft)	Submergence (ft)
Transducer #1	15	6292	test casing	23 (NR)	-0,035	
Transducer #2	20	4477	pressure		-0.356	
Transducer #3		1.10=	annulus	20 (HW)		
	Data Logger <u>I:</u> Spacer Length	10-54 10-54		70 (HW)		ossible rebound (or max falling head test)
	Data Logger /: Spacer Length Spacer OD. Comments: /	HEKMIT3000 KI	RLEY).	*	max po displ. f	falling head test)

	Test A	Test B	Test C	Test D
Target Diplacement (ft)	3	2	3	4
Initiation method	proumatic	pre-matic	pnematic	pnermatic
Rising/Falling head	rising	risina	nisins	risins
Pre-test XD #1	5.77	. 5,77	5.77	5.77
Pre-test XD #2	8.97	8.97	8.97	8.97
Expected Displacement (ft)	3.04	2.09	3.05	4.53
Observed Displacement (ft)	2.92	1,99	3.25	4.74
Slug Discrepancy (%)	440	54/	0%	· 0%
Max Rebound above Static				
Post-test XD #1	5,77	5.77	5,77	5.77
Residual Dev. from H _o (%)	- White		- AND HAD 1844	
Data Logger File Name	P-ST16A-1105-1130	RP_57/LB_11057/30	RP_57/66_1105-1130	RP_5716121105-
Specific Conductance (uS)	1733	V	11	1/
Temperature (C)	26.7	1/	"	"
Lithology	Grainstone	Ч	11	11
K _h				
Other				

SLUG TEST	- DATA	ACQUISITION	SHEET

	Silvs Packer Test No. 17
	racker rest No. 11
	Date: 4/17/08
Perfor	med by: 55L
ft - ft bls)	1162-1207
elopment	12/17/08
(ft btoc)	24 19 17 54 1-12

Site Name: R	OMP 119.5 Ross Pond		Date: L	1/17/08
Well: Lo	ower Floridan Corehole (CH2) Perfor	med by: 5	JL
Well Depth (ft bls)	1207	Test Interval (ft - ft bls)	1162-120	7
Test Casing Height (ft als)	6.65	Date of Last Development	12/17/08	
Test Casing Diameter (in)	2.38	Initial Static WL (ft btoc)	24,19	17.54 bmp
Test Casing Type	NQ	Final Static WL (ft btoc)	24.63	- Eurl moved
Test Interval Length (ft)	46	Slot Size & Filter Pack Type	NA	during te
Annulus Casing Height (ft als)	0.80.	Initial Annulus WL (ft btoc)	17.30	16.5' bmp.
		. *	17.41	

Set-up Information	11000000				Reading	
	Туре	Serial No.	Purpose & I	Depth (ft)	Air	Submerged
Channel 1 (blue)	15 psi	?	Test Casing	27.0	0.03	2.67
Channel 2 (red)	15 psi	0704727	Surf. Press.		-0,06	-0.06
Channel 3 (yellow)	15 psi	0704728	Annulus	22.0	-0.04	4.54
Spacer Length Spacer OD.	Log · Linear (Step) step 1 = 0.1; step 2 = 1; step 3 = 60 seconds .5 feet 1. C25 inch Raised Na rods u in NO @ 1157'b)	Reference Spacer Placement yellor printo 3"NN cass s. with Jomes el	w tape 3ft fr boot sins and	Start 2ft.	of Test yellow to O stoli Displaced (maybe +/-stal uppfer el	Pe V

Test Data	Magnitude:	2++	1 ft.	0.5ft	2++
ALL AMERICAN		Test A	Test B	Test C	Test D
	Initiation method	pneumatic	prevmatic	preconatic	pnermatic
- Ris	sing/Falling head	rising	rising	rising	rising
(NQ)	Pre-test Sub. #1		2.59	2.51	2.49
* (NW)	Pre-test Sub. #2	4.54	4.51.	4.48	4.46
H. Expected [Displacement (ft)	2.052	1:121	0,535	2.029
U, Observed I	Displacement (ft)	2,345	1,319	0.754	2,124
	Discrepancy (%)		18%	41%	5%
Max Reboi	und above Static	1.392	0.821	0.396	1.399
F	Post-test Sub. #1	2.59	2,54	2.49	2.46
Residual D	Dev. from H _o (%)	290.	20%	170	140
Data Lo	ogger File Name	RP_PT17A-1162-1207	RP_PT/73_1162-1207	RP_PT17C_1161-1207	
	onductance (uS)	1297	1297	1297	1297
	Temperature (C)	27.4	27.4	27.4	27.4
Spender 1	Lithology	Fractured/Vuggy DOLOSTONE	lı	и	11
Stypinsile	Temperature (C) Lithology Other Comments	702071 7000			
J. KD	Comments	Na promute head	1. Parkers et @ 11/2	off 6/s, newspace	-changed a sain
		(5F1 x 1.625 in.).			
		new orlfice (0.7		1	
lotes: Slug Discrep				Spacer Placement above Sta	atic

Well Site Data Forms_ROMP119.5

CTA	10	19
STA	10.	1

Wellsite:	ROMP 119.5 - Ros	ss Pond	Date: 6	112/08
Well:	Corehole 2	Perfor	med by: ゴス	SL, KA
Well Depth (ft bls)	1347	Test Interval (ft - ft bls)	1162-134	7
Test Casing Height (ft als)	6.90	Date of Last Development	6/11/08	
Test Casing Diameter (in)	2.375	Initial Static WL (ft btoc)	26.89	19,99 bmp
Test Casing Type	NOID	Final Static WL (ft btoc)	NM	
Test Interval Length (ft)	185	Slot Size & Filter Pack Type	NA	
Annulus Casing Height (ft als)	0.75	Initial Annulus WL (ft btoc)	18.89	

	Type (psi)	Serial No.	Purpose & I	Depth (ft btoc)	Reading in air (ft)	Submergence (ft)
Transducer #1	(blue) 15 psi	?	test casing	30,0	-0.04	3.20
Transducer #2	(red) 15 psl	0764727	pressure		-0,06	-0.08
Transducer #3	(yellow) 15 psi	0704728	annulus	24.0	-0.10	5.11
	Spacer Length_	1.625 inch		à'		falling head test)
		1982 element ins	a 1157 inside	NO T	>	WL

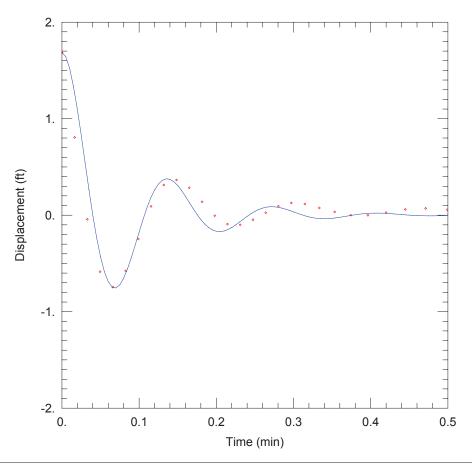
est Data	2++			
	Test A	Test B	Test C	Test D
Target Diplacement (ft)	20	1.4	. 1.,0	2.0
Initiation method	prematic	preimatic	preimatic	preumatic
Rising/Falling head	rising	risins	rising	rising
NO Pre-test XD #1	3.20	3.25	3,25	3.28
NW Pre-test XD #2	5.11	5.12	5,09	5.11;
Expected Displacement (ft)	2,08	1.421	1.113	2.036
Observed Displacement (ft)	2.022	1.362	1.091	1.97.0
Slug Discrepancy (%)	:3%	4%	2%	3%
Max Rebound above Static	2.027	1,362	1.128	1.97
Post-test XD #1	3.20	3.24	3.26	3.29
Residual Dev. from H _o (%)	0%	0%	0%	0%
Data Logger File Name	RP_ PT 18A_1162+347	RP_PT18B_1162-134	7 RP PT 18 C_ 1162-134	
Specific Conductance (uS)	2513	[/	, (11
Temperature (C)	3/.1	(1	11	11
Lithology	Fractured/vuggy	11	'/	"
K _h			1	"
Other				
Comments	Upper element is	flated inside N	Q rods @ 11571	lover element
-	inside NW (N	W set @ 1162'), new orifice (o.	
tes: Slug Discrepancy <10%; Residual	Deviation from H _o < 5%; a			

General Info	rmation						
	Wellsite:	ROMP 119.5	- Ross Po	nd		Date:	6/16/08
	Well:	Corchole 2	- Carlo Carl		Perfor	med by:	221
W	ell Depth (ft bls)	1347	·=-=-si	Test Interva	(ft - ft bls)	1162-1	347
Test Casing Height (ft als) 6.96' amp		np	Date of Last Development		6/11/	08	
Test Casing Diameter (in) HW-4,00. / NW-3.00			Initial Static WL (ft btoc)		26.4	131	
Test Casing Type of 246 1/260-1166		-1162	Final Static V	VL (ft btoc)	26.0	15	
Test Interval Length (ft) 185			Slot Size & Filter	Pack Type	NA		
Annulus Casir	ng Height (ft als)	MA		Initial Annulus V	VL (ft btoc)	:NA	
Set-up Inform	mation	?	XD usually	used for annulu	s, rather t	han XD	w/spacer*
-	Type (psi)	Serial No.	Purpose	& Depth (ft btoc)	Reading in	n air (ft)	Submergence (ft
ransducer #1	blue 15 psi	0704728)	test casing	32.0	-0:0	4	POWING STATE
ransducer #2	red 15 psi	0704727	pressure	NA	-0.0	6	
raneducar #3			annulus	-			

	Type (psi)	Serial No.	Purpose & Depth (ft btoc)		Reading in air (ft)	Submergence (ft)
Transducer #1	blue 15 psi	0704728)	test casing	32.0	-0:06	224112
Transducer #2	red 15 psi	6704727	pressure	NA	-0.06	
Transducer #3			annulus			
* (N⊙ r Note: Reading in Air	odstripped)	No parker, Uso or pneumalic her nterval ordside	HW/NW stri	tine NA	100,000 40	WL - Nccessøry* Possible displ. (rising head

est Data			100	, .
=	Test A	Test B	Test C	Test D
Target Diplacement (ft)	2.0.	1.7	1.4	2.0
Initiation method	preumatic.	pneumatic	precunt: c	precmatic
Rising/Falling head	rising	rising	rising	rising
Pre-test XD #1	5.44	5.44	5.47	5,47
Pre-test XD #2	NA	NA	NA	NA
Expected Displacement (ft)	1.986	1.744	1.48'	2,044
Observed Displacement (ft)	1.978	1.751	1.48	2.059
Slug Discrepancy (%)	8%	6%	0%	1%
Max Rebound above Static	2.103	1.912	1.641	2.059
Post-test XD #1	5,43	5.45	5.47	5.47
Residual Dev. from H _o (%)	0%	0%	0%	1%
Data Logger File Name	RPST19A-1102-1347	RP ST17A_1162-1347	RP_ STIGC_1162-1347	RP. ST 19D- 1162-134
Specific Conductance (uS)	2513	ν' .	"	il
Temperature (C)	31.1.	"	"	11
Lithology	fractured/vussy	11	4,	1)
K _h		2		
Other	20			
en orifice: Other Comments	No Packer or Spy	eer * Used HW a	edapter for pace	matic head to
.73 51		rval atside HW/		
			acer Placement above Static	4.3

Appendix G. Slug Test Curve-Match Analyses for the ROMP 119.5 Well Site in Marion County, Florida



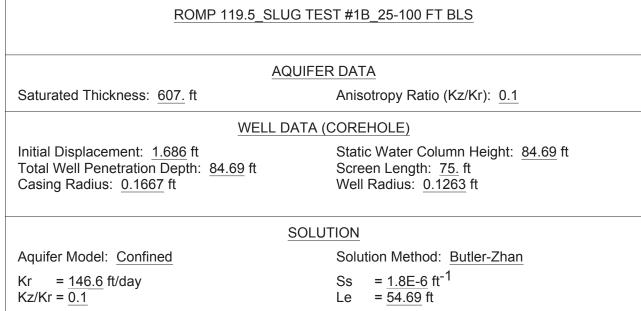
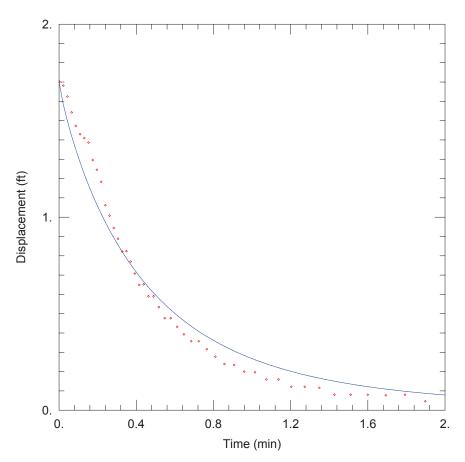


Figure G1. Curve-match analysis for slug test #1B performed in core hole 1 at the ROMP 119.5 well site in Marion County, Florida.



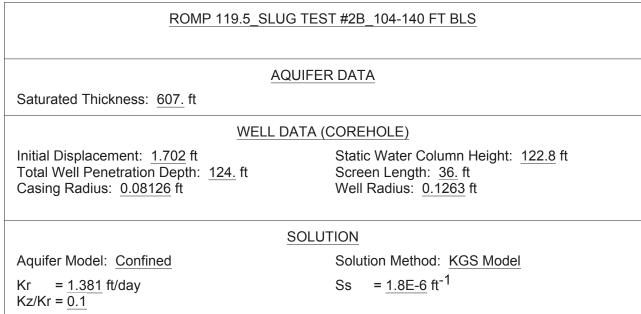
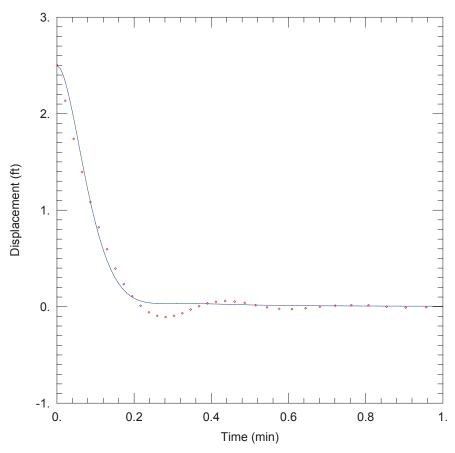
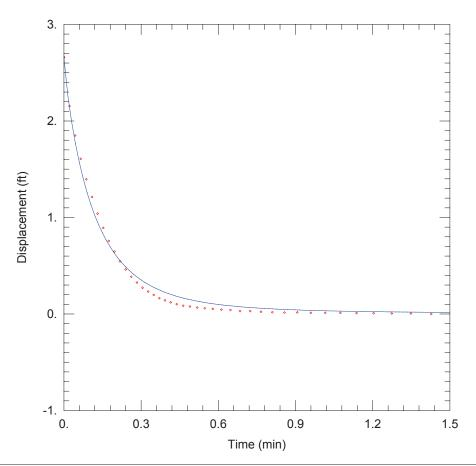


Figure G2. Curve-match analysis for slug test #2B performed in core hole 1 at the ROMP 119.5 well site in Marion County, Florida.



ROMP 119.5_SLUG TEST #4B_197-225 FT BLS					
AQL	JIFER DATA				
Saturated Thickness: 607. ft	Anisotropy Ratio (Kz/Kr): 1.				
WELL DATA (COREHOLE)					
Initial Displacement: 2.501 ft Total Well Penetration Depth: 209. ft Casing Radius: 0.08126 ft	Static Water Column Height: 207.3 ft Screen Length: 28. ft Well Radius: 0.1263 ft				
SOLUTION					
Aquifer Model: Confined	Solution Method: Butler-Zhan				
Kr = 8.83 ft/day Kz/Kr = 1.	Ss = $\frac{1.8E-6}{344.2}$ ft				

Figure G3. Curve-match analysis for slug test #4B performed in core hole 1 at the ROMP 119.5 well site in Marion County, Florida.



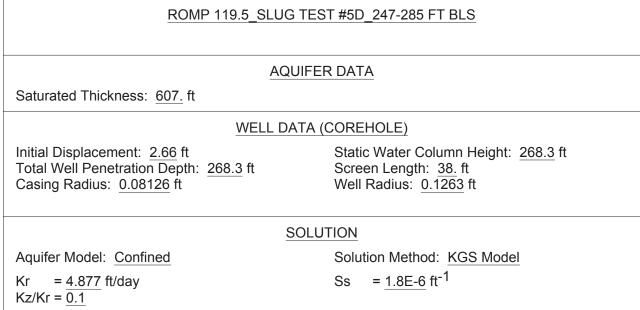
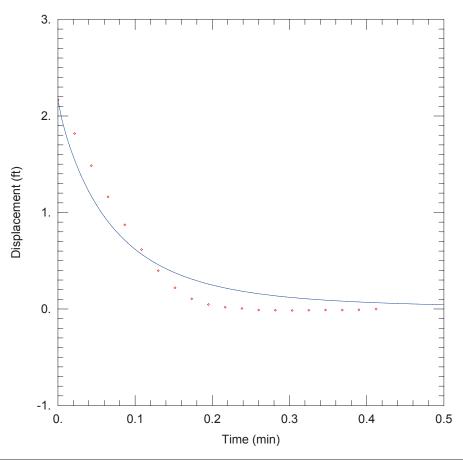
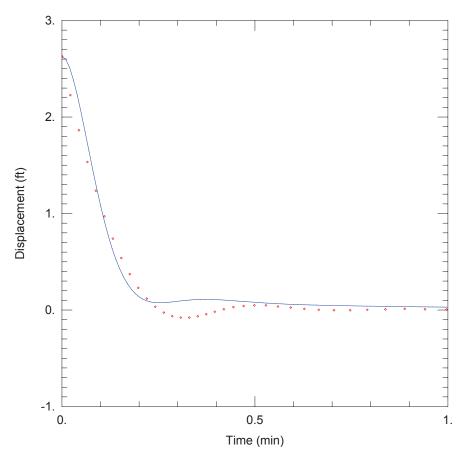


Figure G4. Curve-match analysis for slug test #5D performed in core hole 1 at the ROMP 119.5 well site in Marion County, Florida.



ROMP 119.5_SLUG TEST #6B_321-365 FT BLS					
AQUI	FER DATA				
Saturated Thickness: 607. ft					
WELL DAT	A (COREHOLE)				
Initial Displacement: 2.168 ft Total Well Penetration Depth: 349. ft Casing Radius: 0.08126 ft	Static Water Column Height: 353.3 ft Screen Length: 44. ft Well Radius: 0.1263 ft				
SO	LUTION				
Aquifer Model: Confined	Solution Method: KGS Model				
$Kr = \frac{6.921}{0.1} \text{ ft/day}$ $Kz/Kr = \frac{0.1}{0.1}$	Ss = $1.8E-6$ ft ⁻¹				

Figure G5. Curve-match analysis for slug test #6B performed in core hole 1 at the ROMP 119.5 well site in Marion County, Florida.



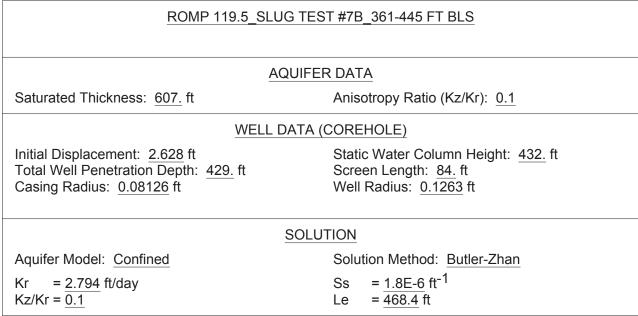
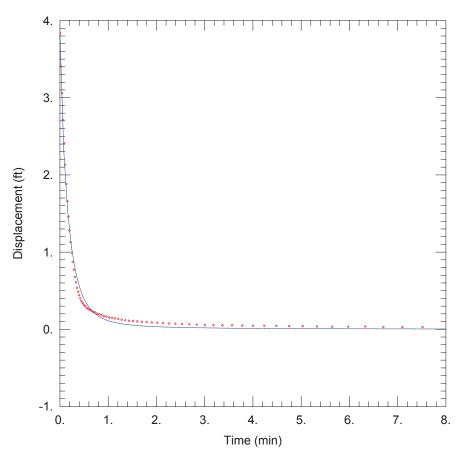
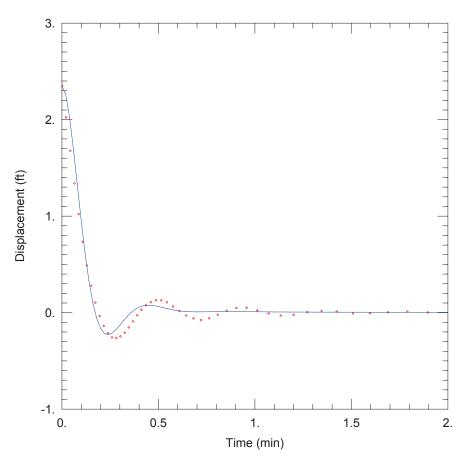


Figure G6. Curve-match analysis for slug test #7B performed in core hole 1 at the ROMP 119.5 well site in Marion County, Florida.



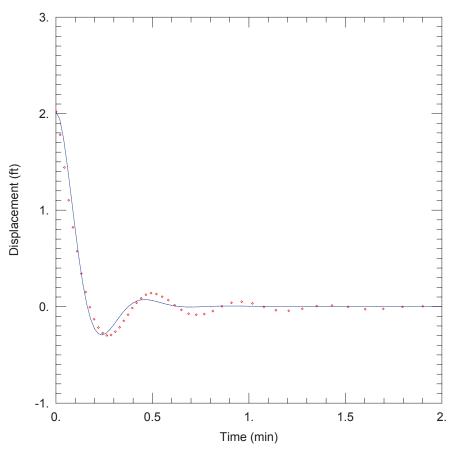
ROMP 119.5_SLUG	TEST #8C_456-505 FT BLS
AQU	IFER DATA
Saturated Thickness: 607. ft	Anisotropy Ratio (Kz/Kr): 0.1
WELL DA	TA (COREHOLE)
Initial Displacement: 3.84 ft Total Well Penetration Depth: 489. ft Casing Radius: 0.08126 ft	Static Water Column Height: 491.4 ft Screen Length: 49. ft Well Radius: 0.1263 ft
SC	DLUTION
Aquifer Model: Confined	Solution Method: Butler-Zhan
Kr = 2.587 ft/day Kz/Kr = 0.1	Ss = $\frac{1.8E-6}{10.}$ ft

Figure G7. Curve-match analysis for slug test #8C performed in core hole 1 at the ROMP 119.5 well site in Marion County, Florida.



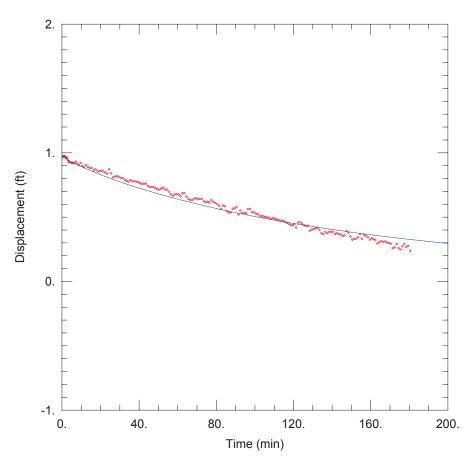
ROMP 119.5_SLUG T	EST #9B_536-565 FT BLS
AQUII	FER DATA
Saturated Thickness: 607. ft	Anisotropy Ratio (Kz/Kr): 0.1
WELL DAT	A (COREHOLE)
Initial Displacement: 2.351 ft Total Well Penetration Depth: 549. ft Casing Radius: 0.08126 ft	Static Water Column Height: 550.7 ft Screen Length: 29. ft Well Radius: 0.1263 ft
SO	LUTION
Aquifer Model: Confined	Solution Method: Butler-Zhan
Kr = 11. ft/day Kz/Kr = 0.1	Ss = $\frac{1.8E-6}{544.7}$ ft

Figure G8. Curve-match analysis for slug test #9B performed in core hole 1 at the ROMP 119.5 well site in Marion County, Florida.



ROMP 119.5_SLUG T	EST #10A_610-637 FT BLS
AQUI	FER DATA
Saturated Thickness: 607. ft	Anisotropy Ratio (Kz/Kr): 0.1
WELL DAT	A (COREHOLE)
Initial Displacement: 2.02 ft Total Well Penetration Depth: 621. ft Casing Radius: 0.08126 ft	Static Water Column Height: 622.3 ft Screen Length: 27. ft Well Radius: 0.1263 ft
SO	LUTION
Aquifer Model: Confined	Solution Method: Butler-Zhan
Kr = 27.71 ft/day Kz/Kr = 0.1	Ss = $\frac{1.8E-6}{553.6}$ ft

Figure G9. Curve-match analysis for slug test #10A performed in core hole 1 at the ROMP 119.5 well site in Marion County, Florida.



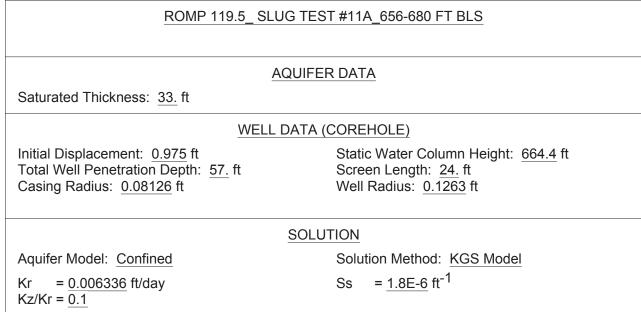
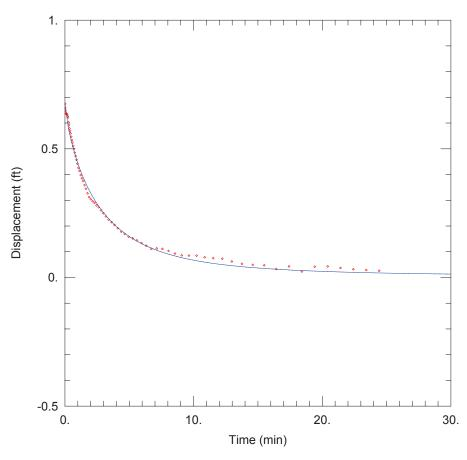
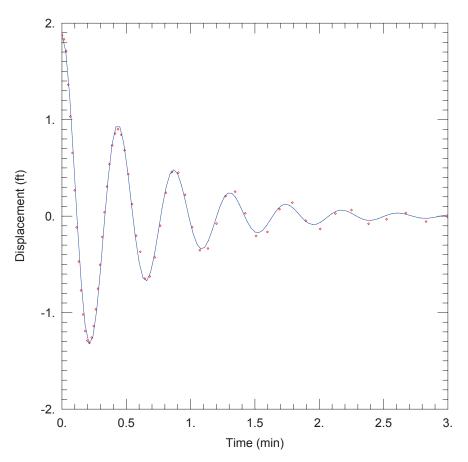


Figure G10. Curve-match analysis for slug test #11A performed in core hole 1 at the ROMP 119.5 well site in Marion County, Florida.



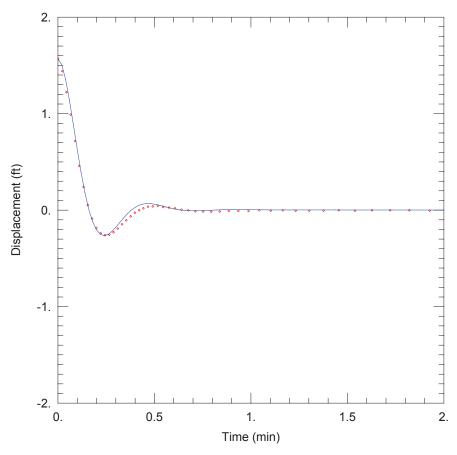
ROMP 119.5_SLUG 1	TEST #12A_820-860 FT BLS
AQU	IFER DATA
Saturated Thickness: 197. ft	
WELL DA	TA (COREHOLE)
Initial Displacement: <u>0.675</u> ft Total Well Penetration Depth: <u>237</u> ft Casing Radius: <u>0.09514</u> ft	Static Water Column Height: 844.4 ft Screen Length: 40. ft Well Radius: 0.1263 ft
SC	DLUTION
Aquifer Model: Confined	Solution Method: KGS Model
Kr = 0.181 ft/day Kz/Kr = 0.1	Ss = $5.011E-5$ ft ⁻¹

Figure G11. Curve-match analysis for slug test #12A performed in core hole 1 at the ROMP 119.5 well site in Marion County, Florida.



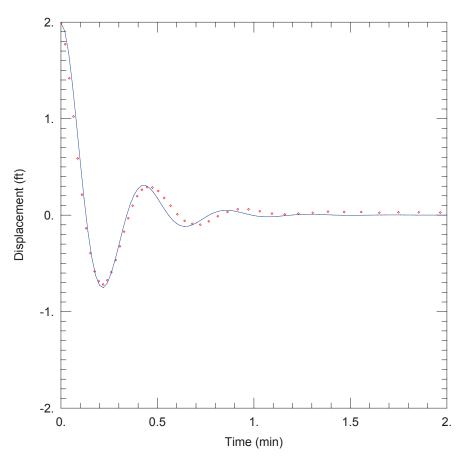
ROMP 119.5_SLUG TE	EST #14B_980-1010 FT BLS
AQUI	FER DATA
Saturated Thickness: 1079. ft	Anisotropy Ratio (Kz/Kr): 0.1
WELL DATA	A (COREHOLE 1)
Initial Displacement: 1.877 ft Total Well Penetration Depth: 31. ft Casing Radius: 0.06878 ft	Static Water Column Height: 995.9 ft Screen Length: 30. ft Well Radius: 0.1263 ft
SC	LUTION
Aquifer Model: Confined	Solution Method: Butler-Zhan
Kr = 89.97 ft/day Kz/Kr = 0.1	Ss = $\frac{1.8E-6}{553.8}$ ft

Figure G12. Curve-match analysis for slug test #14B performed in core hole 1 at the ROMP 119.5 well site in Marion County, Florida. Saturated thickness of aquifer estimated based on structure surface map of the base of the Floridan aquifer system (Miller, 1986).



ROMP 119.5_SLUG TE	ST #15B_1050-1070 FT BLS
AQUI	FER DATA
Saturated Thickness: 1079. ft	Anisotropy Ratio (Kz/Kr): 0.1
WELL DATA	A (COREHOLE 1)
Initial Displacement: 1.566 ft Total Well Penetration Depth: 89. ft Casing Radius: 0.06878 ft	Static Water Column Height: 1057. ft Screen Length: 20. ft Well Radius: 0.1263 ft
SO	LUTION
Aquifer Model: Confined	Solution Method: Butler-Zhan
Kr = 14.25 ft/day Kz/Kr = 0.1	Ss = $\frac{1.8E-6}{578.6}$ ft

Figure G13. Curve-match analysis for slug test #15B performed in core hole 1 at the ROMP 119.5 well site in Marion County, Florida. Saturated thickness of aquifer estimated based on structure surface map of the base of the Floridan aquifer system (Miller, 1986).



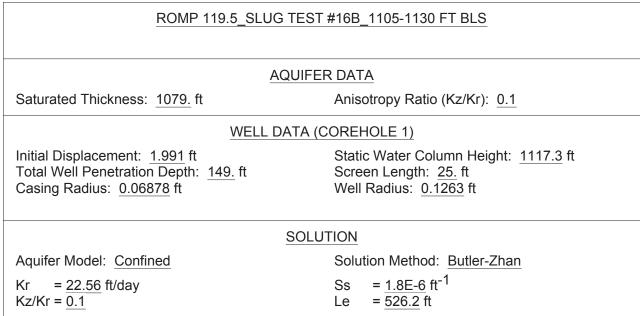
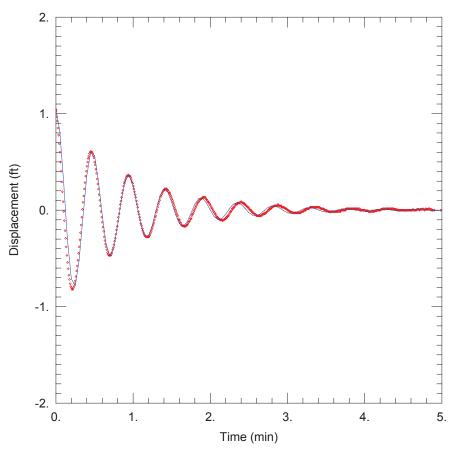
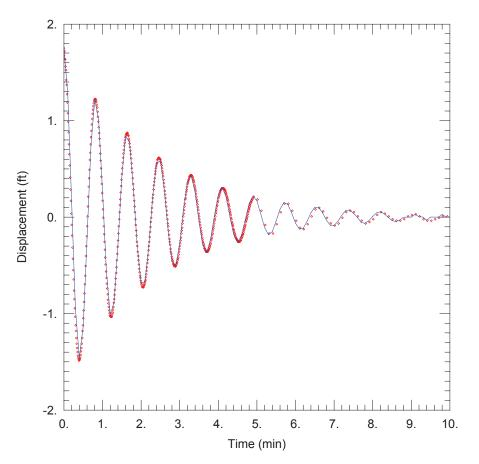


Figure G14. Curve-match analysis for slug test #16B performed in core hole 1 at the ROMP 119.5 well site in Marion County, Florida. Saturated thickness of aquifer estimated based on structure surface map of the base of the Floridan aquifer system (Miller, 1986).



ROMP 119.5_SLUG TE	ST #17B_1162-1207 FT BLS
AQUI	FER DATA
Saturated Thickness: 1079. ft	Anisotropy Ratio (Kz/Kr): 0.1
WELL DATA	A (COREHOLE 2)
Initial Displacement: 1.04 ft Total Well Penetration Depth: 226. ft Casing Radius: 0.06838 ft	Static Water Column Height: 1189.5 ft Screen Length: 45. ft Well Radius: 0.1263 ft
SC	LUTION
Aquifer Model: Confined	Solution Method: Butler-Zhan
$Kr = \frac{138.5}{0.1}$ ft/day $Kz/Kr = \frac{0.1}{0.1}$	Ss = $\frac{2.071E-6}{643.6}$ ft ft

Figure G15. Curve-match analysis for slug test #17B performed in core hole 2 at the ROMP 119.5 well site in Marion County, Florida. Saturated thickness of aquifer estimated based on structure surface map of the base of the Floridan aquifer system (Miller, 1986).



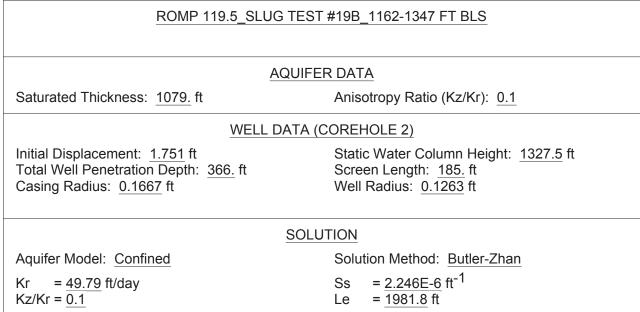


Figure G16. Curve-match analysis for slug test #19B performed in core hole 2 at the ROMP 119.5 well site in Marion County, Florida. Saturated thickness of aquifer estimated based on structure surface map of the base of the Floridan aquifer system (Miller, 1986).

Appendix H. Daily Water Levels Recorded During Exploratory Core Drilling and Testing at the ROMP 119.5 Well Site in Marion County, Florida

Table H1. Daily water levels recorded during exploratory core drilling and testing at the ROMP 119.5 well site in Marion County, Florida

[ft, feet; bls, below land surface; NAVD 88, North American Vertical Datum of 1988; NM, not measured; well alternate names from table 1; well locations are shown in figure 2; well as-built diagrams are in Appendix B]

Comments			HW casing @ 25 ft bls		Packer set (a) 104 ft bls							Packer set @ 197 ft bls						Packer set @ 247 ft bls				Packer set @ 321 ft bls			Packer set @ 361 ft bls
Rain Gauge (inches)		0.42	0.00	0.03	NM	09.0	0.26	0.03	0.32	1.50	0.03	NM	2.75	0.03	00.00	00.00	00.00	00.00	00.00	00.00	0.38	NM	0.00	0.70	0.03
MW5 (Marion) Static Water Level (ff NAVD 88)		NM	NM	50.32	NM	NM	NM	NM	NM	NM	NM	NM	NM	NM	NM	52.65	NM	NM	NM	NM	NM	NM	NM	NM	46.04
MW5 (Marion) Static Water Level (ft bls)		NM	NM	NM	NM	NM	NM	NM	NM	8.79	NM	NM	NM	NM	NM	6.29	NM	NM	NM	NM	6.73	NM	NM	NM	6.82
MW3 Static Water Level (ft NAVD 88)	•	NM	NM	NM	NM	NM	NM	NM	NM	NM	NM	NM	NM	NM	NM	NM	NM	NM	NM	NM	NM	NM	NM	NM	NM
MW3 Static Water Level (ft bls)		NM	NM	NM	NM	NM	NM	NM	NM	NM	NM	NM	NM	NM	NM	NM	NM	NM	NM	NM	NM	NM	NM	NM	NM
MW2 Static Water Level (ft NAVD 88)		NM	NM	NM	NM	NM	NM	NM	NM	NM	NM	NM	NM	NM	NM	NM	NM	NM	NM	NM	NM	NM	NM	NM	NM
MW2 Static Water Level (ft bls)		NM	NM	NM	NM	NM	NM	NM	NM	NM	NM	NM	NM	NM	NM	NM	NM	N	NM	NM	NM	NM	NM	NM	NM
MW1 Static Water Level (ft NAVD 88)		NM	NM	NM	NM	NM	NM	NM	NM	NM	NM	NM	NM	NM	53.34	53.02	52.97	52.92	52.86	NM	52.73	NM	52.71	52.72	52.64
MW1 Static Water Level (ft bls)		NM	NM	NM	NM	NM	NM	NM	NM	NM	NM	NM	NM	NM	8.31	8.63	89.8	8.73	8.79	NM	8.92	NM	8.94	8.93	9.01
WS Static Water Level (ft NAVD 88)		51.23	51.21	51.08	NM	51.20	51.21	51.03	51.11	51.18	51.43	NM	52.35	52.48	53.31	53.01	52.95	52.92	52.87	NM	52.74	NM	52.70	52.81	52.70
WS Static Water Level (ft bls)		10.54	10.56	10.69	N	10.57	10.56	10.74	10.66	10.59	10.34	NM	9.42	9.29	8.46	8.76	8.82	8.85	6.8	NM	9.03	NM	9.07	8.96	6.07
Corehole Static Water Level (ft NAVD 88)		51.76	51.44	51.08	50.40	51.06	51.29	50.83	49.77	NM	49.84	49.74	50.55	NM	NM	51.01	51.99	51.66	51.8	51.02	50.78	49.99	51.04	50.14	48.72
Corehole Static Water Level (ft bls)		9.94	10.26	10.62	11.30	10.64	10.41	10.87	11.93	NM	11.86	11.96	11.15	NM	NM	10.69	9.71	10.04	9.90	10.68	10.92	11.71	10.66	11.56	12.98
Corehole Total Depth (ft bls)		50	25-100*	100	104-140*	140	200	220	220	225	225	197-225*	225	197	100	235	265	247-285*	305	365	365	321-365*	385	425	361-445*
Deepest Casing Depth (ft bls)		25	25	87	87	87	87	87	87	87	87	87	87	87	100	225	225	225	225	225	225	225	225	225	225
Щ Щ	1	8:30	8:40	8:50	16:30	8:10	8:10	9:00	8:15	8:30	8:45	10:43	9:00	8:45	00:6	10:00	8:30	8:20	8:10	8:00	9:30	11:00	8:30	8:30	8:20
Date	Corehole	3/10/05	3/11/05	3/15/05	3/15/05	3/17/05	3/18/05	3/21/05	3/22/05	3/23/05	3/24/05	3/24/05	3/28/05	3/29/05	4/14/05	4/18/05	4/19/05	4/20/05	4/21/05	4/22/05	4/25/05	4/25/05	4/26/05	4/27/05	4/28/05

[ft, feet; bls, below land surface; NAVD 88, North American Vertical Datum of 1988; NM, not measured; well alternate names from table 1; well locations are shown in figure 2; well as-built diagrams are in Appendix B] Table H1. (continued) Daily water levels recorded during exploratory core drilling and testing at the ROMP 119.5 well site in Marion County, Florida

		Commonte				Packer set @ 456 ft bls					Packer set @ 536 ft bls					Packer set @ 610 ft bls					Packer set @ 656 ft bls							
		Rain Gauge	(called)	0.40	0.00	0.00	1.00	1.25	0.00	0.00	0.13	0.00	0.00	90.0	0.01	0.00	0.00	0.17	0.00	0.01	0.00	1.05	2.25	0.05	0.00	0.36	0.00	0.00
MW5	Static Water	Level (ft NAVD	3	WN	NM	NM	NM	NM	NM	NM	NM	NM	NM	NM	NM	NM	NM	51.59	NM	NM	NM	NM	NM	45.28	NM	NM	NM	NM
MW5	(Marion) Static	Water Level	(it bis)	86.9	NM	NM	NM	29.9	NM	NM	NM	NM	NM	NM	7.2	NM	NM	7.43	NM	NM	NM	NM	NM	7.58	NM	7.57	NM	NM
MW3	Static Water	Level (ft NAVD	6	ΣN	NM	NM	NM	NM	NM	NM	NM	NM	NM	NM	NM	NM	NM	NM	NM	NM	NM	NM	NM	NM	NM	NM	NM	NM
	MW3 Static	Water Level	(IL DIS)	N N	NM	NM	NM	NM	NM	NM	NM	NM	NM	NM	NM	NM	NM	NM	NM	NM	NM	NM	NM	NM	NM	NM	NM	NM
MW2	Static Water	Level (ft NAVD	6	W N	NM	NM	NM	NM	NM	NM	NM	NM	NM	NM	NM	NM	NM	NM	NM	NM	NM	NM	NM	NM	NM	NM	NM	NM
	MW2 Static	Water Level	(IL MIS)	M N	NM	NM	NM	NM	NM	NM	NM	NM	NM	NM	NM	NM	NM	NM	NM	NM	NM	NM	NM	NM	NM	NM	NM	NM
MM	Static Water	Level (ft NAVD	9	52.54	52.54	52.51	52.56	52.91	52.87	52.83	52.79	52.72	52.52	52.51	52.46	52.42	52.40	52.25	NM	NM	NM	NM	NM	NM	NM	52.32	52.31	52.24
		Water Level	(IL DIS)	9.11	9.11	9.14	60.6	8.74	8.78	8.82	8.86	8.93	9.13	9.14	9.19	9.23	9.25	9.4	Dry	Dry	9.42	Dry	NM	9.42	Dry	9.33	9.34	9.41
	WS Static Water	Level (ft NAVD	6	52.59	52.54	52.50	52.72	52.96	52.91	52.88	52.83	52.75	52.53	52.52	52.46	52.43	52.37	52.23	52.21	52.14	52.08	51.95	NM	52.39	52.43	52.40	52.35	52.29
	WS Static	Water Level	(ICDIS)	9.18	9.23	9.27	9.05	8.81	8.86	8.89	8.94	9.03	9.24	9.25	9.31	9.34	9.4	9.54	9.56	69.63	69.6	9.82	NM	9.38	9.34	9.37	9.42	9.48
Corehole	Static Water	Level (ft NAVD	6	49.81	50.02	48.14	49.76	47.60	47.75	47.75	47.38	47.73	47.51	47.09	47.85	46.96	47	47.77	47.67	47.27	46.85	47.03	47.09	NA	46.96	46.98	47.06	47.39
	Corehole Static	Water Level	(ILDIS)	11.89	11.68	13.56	11.94	14.10	13.95	13.95	14.32	13.97	14.19	14.61	13.85	14.74	14.7	13.93	14.03	14.43	15.61	14.67	14.61	NA	14.74	14.72	14.64	14.31
	Corehole	Total Depth	(ILDIS)	445	485	456-505*	505	515	530	545	536-565*	575	909	909	630	610-637*	637	640	099	089	*089-959	089	720	740	092	785	810	850
	Deepest	Casing Depth	(ICDIS)	225	225	225	225	225	225	225	225	225	225	225	225	225	225	225	225	225	225	225	225	225	225	225	225	225
		Ë		10:15	8:15	9:15	8:20	9:55	8:30	8:30	8:20	8:20	10:20	8:35	8:30	8:30	8:45	10:35	8:40	8:30	8:20	10:00	8:10	7:30	7:45	9:30	7:55	8:00
		o t ec	Date	5/2/05	5/3/05	5/4/05	5/2/05	2/6/9	5/10/05	5/11/05	5/12/05	5/13/05	5/16/05	5/17/05	5/18/05	5/19/05	5/20/05	5/23/05	5/24/05	5/25/05	5/26/05	5/31/05	6/1/05	6/2/05	9/3/02	9/9/9	9/1/02	9/8/9

[ft, feet; bls, below land surface; NAVD 88, North American Vertical Datum of 1988; NM, not measured; well alternate names from table 1; well locations are shown in figure 2; well as-built diagrams are in Appendix B] Table H1. (continued) Daily water levels recorded during exploratory core drilling and testing at the ROMP 119.5 well site in Marion County, Florida

		Comments	Packer set @ 820 ft bls						Packer set @ 980 ft bls													Packer set @ 1,050 ft bls				Packer set @ 1,105 ft bls		
	Rain Gauge	(inches)	1.50	90.0	0.92	0.05	0.00	2.50	90.0	4.50	0.10	0.56	1.40	0.00	2.50	0.48	0.08	1.50	0.00	0.00	2.15	NM	1.50	0.51	0.54	NM	0.38	0.40
MW5	(Marion) Static Water Level (ft NAVD	(88)	NM	NM	NM	NM	NM	NM	NM	46.39	NM	NM	NM	52.76	NM	NM	NM	NM	NM	NM	NM	NM	NM	NM	NM	NM	53.89	NM
	MW5 (Marion) Static Water Level	(ft bis)	NM	NM	7.49	NM	NM	NM	NM	6.47	NM	NM	NM	NM	5.99	NM	NM	5.58	NM	NM	5.45	NM	NM	NM	NM	NM	NM	5.15
	MW3 Static Water Level (ft NAVD	(88)	NM	NM	NM	NM	NM	NM	NM	NM	NM	NM	NM	NM	NM	NM	NM	NM	NM	NM	NM	NM	NM	NM	NM	NM	NM	NM
	MW3 Static Water Level	(# bis)	NM	NM	NM	NM	NM	NM	NM	NM	NM	NM	NM	NM	NM	NM	NM	NM	NM	NM	NM	NM	NM	NM	NM	NM	NM	NM
	MW2 Static Water Level (ft NAVD	(88)	NM	NM	NM	NM	NM	NM	NM	NM	NM	NM	NM	NM	NM	NM	NM	NM	NM	NM	NM	NM	NM	NM	NM	NM	NM	NM
	MW2 Static Water Level	(# bls)	NM	NM	NM	NM	NM	NM	NM	NM	NM	NM	NM	NM	NM	NM	NM	NM	NM	NM	NM	NM	NM	NM	NM	NM	NM	NM
	Static Water Level (ft NAVD	(88	52.32	52.41	52.52	52.51	52.56	52.66	52.86	53.21	53.22	53.25	53.31	53.39	53.48	53.62	53.72	54.07	53.92	53.82	53.99	NM	54.14	54.28	54.40	NM	54.25	54.23
		(ft bis)	9.33	9.24	9.13	9.14	60.6	8.99	8.79	8.44	8.43	8.4	8.34	8.26	8.17	8.03	7.93	7.58	7.73	7.83	99.7	NM	7.51	7.37	7.25	NM	7.4	7.42
	WS Static Water Level (ff NAVD	(88	52.53	52.54	52.73	52.68	52.64	53.02	53.27	53.34	53.30	53.33	53.48	53.52	53.68	53.85	53.92	54.03	53.83	53.73	53.99	NM	54.28	54.45	54.53	NM	54.16	54.18
	WS Static Water Level	(ft bis)	9.24	9.23	9.04	60.6	9.13	8.75	8.5	8.43	8.47	8.44	8.29	8.25	8.09	7.92	7.85	7.74	7.94	8.04	7.78	NM	7.52	7.32	7.24	NM	7.61	7.59
	Static Water Level (ff NAVD	88	46.1	47.19	47.03	46.64	47.47	48.75	46.07	47.58	47.87	47.76	NM	49.44	49.13	48.06	44.86	49.48	48.16	50.09	48.67	NM	48.57	49.41	49.1	NM	49.38	49.51
	Corehole Static Water Level	(ft bis)	15.60	14.51	14.67	15.06	14.23	12.95	14.12	14.12	13.83	13.94	NM	12.26	12.57	13.64	16.84	12.22	13.54	11.61	13.03	13.00	13.13	12.29	12.60	12.67	12.32	12.19
	Φ	(ft bis)	820-860*	006	920	096	1,000	1,005	980-1,010*	1,010	1,027	1,032	1,032	1,039	1,042	1,044	1,044	1,044	1,044	1,055	1,070	1,050-1,070*	1,070	1,110	1,130	1,105-1,130*	1,130	1,145
	Deepest Casing Depth	(# bls)	225	225	225	225	225	225	225	225	225	225	225	225	225	225	225	225	225	225	225	225	225	225	225	225	225	225
<u>B</u>	i	Time	8:00	8:00	8:45	8:00	7:45	8:00	7:50	9:30	8:00	7:30	8:20	8:30	7:50	8:30	8:30	10:00	8:15	8:20	9:45	14:00	8:20	8:15	8:20	13:39	8:40	8:30
Appendix B]	i	Date	50/6/9	6/10/05	6/13/05	6/14/05	6/15/05	6/16/05	6/17/05	6/20/05	6/21/05	6/22/05	6/23/05	6/24/05	6/28/05	6/29/05	90/08/9	7/5/05	20/2//	2/8/05	7/11/05	7/11/05	7/12/05	7/13/05	7/14/05	7/14/05	7/19/05	7/20/05

[ft, feet; bls, below land surface; NAVD 88, North American Vertical Datum of 1988; NM, not measured; well alternate names from table 1; well locations are shown in figure 2; well as-built diagrams are in Appendix B] Table H1. (continued) Daily water levels recorded during exploratory core drilling and testing at the ROMP 119.5 well site in Marion County, Florida

	Rain	(inches) Comments	0.32	0.00	0.24	0.00	0.00	0.82		0.00	0.00	0.00	0.00	NM Packer set @ 1,162 ft bls	0.00	0.00	0.00	0.00	0.00	0.07	0.00	0.00	0.00	0.00	0.00	0.00	0.00	0.00	0.00	00.00
MW5 (Marion)	Static Water Level		NM	NM	NM	NM	NM	NM		NM	46.95	46.95	46.96	NM	46.94	46.91	46.83	46.79	46.67	46.63	46.56	46.51	46.46	46.33	46.29	46.25	46.20	46.05	45.99	45.90
MW5	(Marion) Static Water	(ft bls)	NM	NM	5.44	NM	NM	5.85		NM	NM	NM	NM	NM	NM	NM	NM	NM	NM	NM	NM	NM	NM	NM	NM	NM	NM	NM	NM	NM
MW3	Static Water Level	(88) (88)	NM	NM	NM	NM	NM	NM		NM	44.07	44.02	44.05	NM	44.24	44.22	NM	44.05	43.91	43.86	43.79	43.73	43.75	43.80	43.79	43.61	43.68	43.58	43.48	43.40
	MW3 Static Water	_	NM	NM	NM	NM	NM	NM		NM	17.82	17.87	17.84	NM	17.65	17.67	NM	17.84	17.98	18.03	18.1	18.16	18.14	18.09	18.1	18.28	18.21	18.31	18.41	18.49
MW2	Static Water Level	(88) (88)	NM	NM	NM	NM	NM	NM		NM	46.36	46.35	46.40	NM	46.40	46.40	NM	46.27	46.13	46.07	46.02	45.98	45.97	45.85	45.81	45.78	45.70	45.60	45.56	45.47
	Static Water		NM	NM	NM	NM	NM	NM		NM	15.15	15.16	15.11	NM	15.11	15.11	NM	15.24	15.38	15.44	15.49	15.53	15.54	15.66	15.7	15.73	15.81	15.91	15.95	16.04
MW1	Static Water Level		54.17	54.11	53.92	53.88	53.77	53.67		NM	DRY	DRY	DRY	NM	DRY	DRY	NM	DRY	DRY	DRY	DRY	DRY	DRY	DRY	DRY	DRY	DRY	DRY	DRY	DRY
	Static Water	_	7.48	7.54	7.73	7.77	7.88	7.98		NM	DRY	DRY	DRY	NM	DRY	DRY	NM	DRY	DRY	DRY	DRY	DRY	DRY	DRY	DRY	DRY	DRY	DRY	DRY	DRY
	WS Static Water Level		54.13	54.05	53.88	53.85	53.73	53.65		NM	46.77	46.8	46.84	NM	46.76	46.79	NM	46.64	46.46	46.42	46.39	46.36	46.36	46.16	46.19	46.17	46.12	45.92	45.93	45.8
	Static Static Water	_	7.64	7.72	7.89	7.92	8.04	8.12		NM	14.9	14.87	14.83	NM	14.91	14.88	NM	15.03	15.21	15.25	15.28	15.31	15.31	15.51	15.48	15.5	15.55	15.75	15.74	15.87
Corehole	Static Water Level	(16 NA) (88)	50.21	50.28	50.52	50.35	49.91	49.98		43.91	NM	43.50	43.55	NM	43.57	43.76	43.27	43.25	44.04	44.35	44.93	43.29	NM	42.90	43.34	43.20	43.27	43.79	42.92	NM
	Corehole Static Water	(ft bls)	11.49	11.42	11.18	11.35	11.79	11.72		17.77	NM	18.18	18.13	17.54	18.11	17.92	18.41	18.43	17.64	17.33	16.75	18.39	NM	18.78	18.34	18.48	18.41	17.89	18.76	NM
	Corehole Total	(ft bls)	1,165	1,190	1,200	1,205	1,207	1,207		1,167	NM	1,197	1,207	1,162-1,207*	1,207	1,217	1,247	1,247	1,247	1,257	1,283	1,297	1,317	1,317	1,317	1,317	1,317	1,317	1,317	1,317
	Deepest Casing	(ft bls)	225	225	225	225	225	225		1,162	1,162	1,162	1,162	1,162	1,162	1,162	1,162	1,162	1,162	1,162	1,162	1,162	1,162	1,162	1,162	1,162	1,162	1,162	1,162	1,162
		Time	8:20	8:20	11:15	8:05	8:20	12:00	2 5	7:45	00:9	00:6	8:15	13:00	8:40	8:15	8:45	10:18	8:30	7:45	8:00	8:00	10:30	8:15	8:00	8:10	8:00	8:15	8:00	10:00
		Date	7/21/05	7/22/05	7/25/05	7/26/05	7/29/05	8/1/05	Corehole 2	4/14/08	4/15/08	4/16/08	4/17/08	4/17/08	4/21/08	4/22/08	4/24/08	4/25/08	4/28/08	4/29/08	4/30/08	5/1/08	5/2/08	8/2/08	80/9/5	80/L/9	80/8/9	5/12/08	5/13/08	5/15/08

[ft, feet; bls, below land surface; NAVD 88, North American Vertical Datum of 1988; NM, not measured; well alternate names from table 1; well locations are shown in figure 2; well as-built diagrams are in Appendix B] Table H1. (continued) Daily water levels recorded during exploratory core drilling and testing at the ROMP 119.5 well site in Marion County, Florida

Comments																			Packer set @ 1,162 ft bls									
Rain Gauge (inches)	0.00	0.00	0.00	0.00	NM	NM	0.70	0.00	2.20	0.00	0.00	0.00	0.00	1.40	0.00	0.03	0.00	1.05	NM	1.30	0.32	0.00	1.10	0.34	0.00	0.00	0.19	0.05
MW5 (Marion) Static Water Level (ft NAVD 88)	45.74	45.70	45.66	45.61	45.59	45.43	45.38	45.33	45.16	45.13	45.10	45.06	45.02	44.92	44.89	44.87	44.84	44.73	NM	44.57	44.55	44.52	44.44	44.43	44.41	44.40	44.31	44.30
MW5 (Marion) Static Water Level (ft bls)	WN	NM	NM	NM	NM	NM	NM	NM	NM	NM	NM	NM	NM	NM	NM	NM	NM	NM	NM	NM	NM	NM						
MW3 Static Water Level (ft NAVD	43.35	43.41	43.35	43.37	NM	NM	43.09	43.04	43.05	43.00	43.05	43.00	42.90	42.90	42.90	42.67	42.79	42.69	NM	42.74	42.67	42.62	42.74	42.79	42.75	42.75	42.75	42.74
MW3 Static Water Level (ft bls)	18.54	18.48	18.54	18.52	NM	NM	18.8	18.85	18.84	18.89	18.84	18.89	18.99	18.99	18.99	19.22	19.1	19.2	NM	19.15	19.22	19.27	19.15	19.1	19.14	19.14	19.14	19.15
MW2 Static Water Level (ft NAVD	45.44	45.31	45.29	45.25	NM	NM	45.03	45.03	44.88	44.87	44.89	44.88	44.81	44.70	44.70	44.67	44.66	44.55	NM	44.42	44.38	44.37	44.30	44.34	44.36	44.33	44.23	44.27
MW2 Static Water Level (ft bls)	16.07	16.2	16.22	16.26	NM	NM	16.48	16.48	16.63	16.64	16.62	16.63	16.7	16.81	16.81	16.84	16.85	16.96	NM	17.09	17.13	17.14	17.21	17.17	17.15	17.18	17.28	17.24
MW1 Static Water Level (ft NAVD	DRY	DRY	DRY	DRY	DRY	DRY	DRY	DRY	DRY	DRY	DRY	NM	DRY	DRY	DRY	DRY	DRY	DRY	DRY	DRY	DRY							
MW1 Static Water Level (ft bls)	DRY	DRY	DRY	DRY	DRY	DRY	DRY	DRY	DRY	DRY	DRY	NM	DRY	DRY	DRY	DRY	DRY	DRY	DRY	DRY	DRY							
WS Static Water Level (ft NAVD 88)	45.62	45.66	45.64	45.59	NM	NM	45.37	45.41	45.19	45.26	45.17	45.16	45.2	45.01	45.04	45.02	45.04	44.82	NM	44.68	44.65	44.73	44.57	44.65	44.68	44.64	44.48	44.57
WS Static Water Level (ft bls)	16.05	16.01	16.03	16.08	NM	NM	16.3	16.26	16.48	16.41	16.5	16.51	16.47	16.66	16.63	16.65	16.63	16.85	NM	16.99	17.02	16.94	17.1	17.02	16.99	17.03	17.19	17.1
Corehole Static Water Level (ft NAVD	42.67	42.87	42.97	42.97	42.88	42.38	42.63	NM	42.28	42.64	42.60	42.67	42.55	42.53	42.17	42.87	42.67	NM	NM	NM	NM	NM	NM	42.25	42.31	NM	42.00	42.03
Corehole Static Water Level (ft bls)	19.01	18.81	18.71	18.71	18.8	19.3	19.05	NM	19.4	19.04	19.08	19.01	19.13	19.15	19.51	18.81	19.01	NM	19.53	NM	NM	NM	NM	19.43	19.37	NM	19.68	19.65
Corehole Total Depth (ft bls)	1,317	1,317	1,317	1,317	1,317	1,317	1,317	1,317	1,327	1,337	1,337	1,337	1,347	1,347	1,347	1,347	1,347	1,347	1,162-1,347*	1,347	1,347	1,347	1,347	1,367	1,397	1,397	1,397	1,397
Deepest Casing Depth (ft bls)	1,162	1,162	1,162	1,162	1,162	1,162	1,162	1,162	1,162	1,162	1,162	1,162	1,162	1,162	1,162	1,162	1,162	1,162	1,162	1,162	1,162	1,162	1,347	1,347	1,347	1,347	1,347	1,347
Time	7:20	6:50	7:00	7:45	7:00	7:15	6:50	11:10	7:00	6:30	7:30	6:30	6:30	12:10	6:30	6:30	6:45	9:10	13:15	8:40	8:00	9:10	9:10	7:30	7:45	9:20	7:50	8:00
Appendix BJ	5/19/08	5/20/08	5/21/08	5/22/08	5/23/08	5/27/08	5/28/08	5/29/08	80/2/9	80/8/9	6/4/08	80/2/9	80/9/9	80/6/9	6/10/08	6/11/08	6/12/08	8/16/08	8/16/08	6/23/08	6/24/08	6/25/08	80/08/9	7/1/08	7/2/08	2/3/08	80/L/L	80/8/L

[ft, feet; bls, below land surface; NAVD 88, North American Vertical Datum of 1988; NM, not measured; well alternate names from table 1; well locations are shown in figure 2; well as-built diagrams are in Appendix B] Table H1. (continued) Daily water levels recorded during exploratory core drilling and testing at the ROMP 119.5 well site in Marion County, Florida

			Comments																				
		Rain	Gauge (inches) C	60.0	2.25	1.00	0.72	1.20	0.00	0.00	2.85	0.64	0.74	0.88	1.65	3.05	1.60	NM	5.90	0.44	0.00	0.14	NM
MW5 (Marion)	Static Water	Level	(# NAVD 88)	44.26	44.21	44.19	44.21	44.64	44.74	45.73	45.82	45.85	NM	NM	NM	NM	46.92	NM	NM	NM	NM	NM	49.76
MW5	(Marion) Static	Water	Level (ft bls)	NM	NM	NM	NM																
MW3	Static Water	Level	(ft NAVD 88)	42.72	42.87	42.82	42.76	42.85	NM	43.03	43.00	43.05	43.10	43.20	43.43	43.56	43.75	NM	44.49	45.02	46.06	46.49	NM
	MW3 Static	Water	(ft bls)	19.17	19.02	19.07	19.13	19.04	NM	18.86	18.89	18.84	18.79	18.69	18.46	18.33	18.14	NM	17.4	16.87	15.83	15.4	NM
MW2	Static Water	Level	(# NAVD 88)	44.24	44.14	44.18	44.20	44.40	NM	45.14	45.21	45.31	45.40	45.79	45.91	46.18	46.44	NM	49.08	49.45	49.52	49.27	NM
	MW2 Static	Water	(ft bls)	17.27	17.37	17.33	17.31	17.11	NM	16.37	16.3	16.2	16.11	15.72	15.6	15.33	15.07	NM	12.43	12.06	11.99	12.24	NM
MW	Static Water	Level	(# NAVD 88)	DRY	DRY	DRY	DRY	DRY	NM	DRY	NM	DRY	DRY	DRY	DRY	NM							
	MW1 Static	Water	(ft bls)	DRY	DRY	DRY	DRY	DRY	NM	DRY	NM	DRY	DRY	DRY	DRY	NM							
	WS Static Water	Level	(# NAVD 88)	44.51	44.23	44.44	44.55	44.62	NM	45.49	45.62	45.77	45.91	46.08	46.3	46.48	46.78	NM	49.72	49.85	49.62	49.31	NM
	WS	Water	(ft bls)	17.16	17.44	17.23	17.12	17.05	NM	16.18	16.05	15.9	15.76	15.59	15.37	15.19	14.89	NM	11.95	11.82	12.05	12.36	NM
Corehole	Static Water	Level	(# NAVD 88)	NM	43.79	43.00	42.65	NM	42.39	NM	42.41	42.66	42.66	42.60	NM	41.75	42.78	43.11	43.37	NM	NM	NM	NM
	Corehole Static	Water	Level (ft bls)	NM	17.89	18.68	19.03	NM	19.29	NM	19.27	19.02	19.02	19.08	NM	19.93	18.9	18.57	18.31	NM	NM	NM	NM
	Corehole	Total	Depth (ft bls)	1,397	1,417	1,417	1,417	1,420	1,427	1,427	1,434	1,434	1,436	1,446	1,446	1,456	1,456	1,456	1,466	1,466	1,466	1,466	NM
	Deepest	Casing	Depth (ft bls)	1,397	1,410	1,410	1,410	1,420	1,420	1,420	1,420	1,420	1,420	1,420	1,420	1,420	1,420	1,420	1,420	1,420	1,420	1,420	NM
			Time	9:40	00:6	7:30	7:30	10:45	7:00	9:05	7:10	6:30	6:45	7:00	9:07	7:50	7:00	7:00	7:00	8:45	9:45	10:00	NM
			Date	7/10/08	7/14/08	7/15/08	7/16/08	7/21/08	7/23/08	7/28/08	7/29/08	7/30/08	7/31/08	8/12/08	8/14/08	8/18/08	8/20/08	8/21/08	8/25/08	8/27/08	9/2/08	80/6/6	9/11/08

* Open interval isolated by packer or casing.

Appendix I. Aquifer Performance Test Data Acquisition Sheets for the ROMP 119.5 Well Site in Marion County, Florida

								U	FLDN	APT - L	eonardo
neral₂	Informat	tion:									(
	Site Name:	ROMP	119.5-	Ross Po	nd		Date:	5/4	109		
	ting Code:					Pref	ormed by:	Jason	LaRoc	he.	
	County:	Mari	on				S/T/R:	08	3/17/20),	
Pun	nped Well:	UFLON	AQ PRO	DUCTIO.	N WELL	PWI) P	umped Zo	ne OB(s):	MW2,	WS, 03	1,0B2,0B
Р	ump Type:	10" line	shaft to	r bine a	diesel				033,		
Test Rate	e/Duration:	~ 240	0 gom/	48-70	hrs.	Non-P	umped Zo	ne OB(s):	MWI	(Pry)	·
						shroud (2 1201F	, discha	rse to	NE end o	F Ross Pond
Setup Ir	formatio	n:									~ 2,000 ft awa
D	atalogger:	Leona	ardo				Time Syno		4/20/0		
Data	logger SN:	471	4				Tim	ne Datum:	Juson's	laptop 5	WF 12222
		Logging Schedule	Display Mode	Level Reference	Time Interval		Start Tir	me/Date	Stop Ti	me/Date	
Test	Name	(log-lin)	(TOC-Sur)	at start	(min)	Test Phase				XX XX:XX)	Comments
UFLDN-	Leonardo	linear	TOC	0.0	60	BKGD					same test for
. 1	1.7	109	TOC	continuous	10	DD					all 3 phases
		100	76C	continuous	10	REC					
		,									
			(100)	(33)	(300)	(300)			-		
學訓練語		CH1	CH 2	CH 3	CH4	CH 5 →	CH 6	CH 7	25.35799 (BRIEDSKE) 150.85mm (S.V.G.		chronized my Dason's) wl
^/e <u>//</u>		PWI	MW2	WS	OBI	OBZ	Spare		10" flow meter	Japtop/	095ers 4/28/0
er ht.	als ft	0.74	3.00	1.71	1.82	1.68	NA				* 151.3
OC elev	elev ft									<- Elev Re	
tatic W/L	btoc ft	19.87	21.41	20.00	20,22	20.17	NA				111109 16:00
tatic W/L	elev ft										tatic WL(btoc)
(D Rating	psi	50	20	20	20	20	20		NA	Note	
Serial No.		0809064	0809061	0809058	0901236	0901246	0901242 Not 1 1				
Reading In Air	ft	-0,/3	-0,12	-0.03	-0.07	-0.19	connected		8.90	,	
(D depth	btoc ft	60	50.	50	50	50	. NA (NA		
(D elev	elev ft										(D depth(btoc)
(D subm.	wl tape ft	40.13		30,00	29.78	29.83	NA		NA		ue of submergence
(D subm.	XD read ft	39.77	28.40	29.78	29.60	29.64	NA		NA		submergence
(D Diff.	ft 1817-2819 (2-22)			AND SEED SHAFT.	and the state		N.J. 18.54.555754.000	8.7000000000000000000000000000000000000	Managaran Paga	Subm. _{WL tape}	action with the steel live. There
Date	Time	CH1	CH 2	CH 3	CH 4	CH 5	CH 6	CH 7		Totalizer	
			MW2	W.S	OBI		5 pare	Javse		(g x 1000)	all and a
Units	>	subm	Subm.	sibm.	sohm.	50m	subm.		gpm	 	
111201	hura	2000	20.20	2017	00.16	2012			0 76	1/ / 253	
4/20/09			28.39			29.62			2.75	166203	
	15:01			7				1400/3500	0/25		Garge need le
4/2d69			+ pim		Test #					ļ	bause need le
1/20/09		23.44	Fice M	26.60		26.66	> in the	s = 2.2	2018	*	- 1 N
	1/4 / //	123.44	10611	2660	26.17	11. 66			1 (1 1 7)		
4/20/09	16:27		25.95		25.86		_		2010		

Notes: OT = Tuped reading

2.3/psi Totalizer

AQUIFER PERFORMANCE TEST - DATA ACQUISITION SHEET

UFLDNAPT-Leonardo

Site Name:	ROMP	119.5-	Ross Pa	nd		Date:	5/4/0	9		
Reporting Code:		VRP	,,,,,,,,,,,,,,,,,,,,,,,,,,,,,,,,,,,,,,,		Pre	formed by:		n La Rocl		,
County:		rion				S/T/R:		7/20		.
			er i siri eranganyan	BALO STEVENSON SWI	DEPTHE AND PRINCE		D BOOK VET VET VET V	Windowski property and	00 sc39ett victoria	ero se sovatoro
Datalogger: Leonardo	CH 1	CH 2	CH 3	CH 4	CH 5	CH 6	CH 7	CH 8	Totalizer	Notes
Date Time	PWI	MWZ	WS	0B)	035	Spare	test hand	10" flor	(g x 1000)	
4/22/09 10:51	39,43	27.38	29.29	28.68	29.17			-875.00		10.20 d
4/22/09 10:15	20.06	21.64	20,17	20.39	20.34	Finished	7 10:30		calculated	reads
4/22/09 10:15	39,94	28.34	29.83	29.41	29.64				calcularca	sibm, (tuped)
4/22/09 11:01	-> Donn	loaded	reonard				1 11 (, ,		
4/22/09/11:45	- Realiz			be cay			tally lef	ton all	PXDS	
4/22/09		red caps			re-che	ok XD	readings			
4/20/09/11:59	39.62	28.18	29,62	29,44	29.47	,		-875,00		now
4/28/09-> Re-in		10" flow		ich from	repair	/re-cali	bration	\Longrightarrow	000011,5	reading
4/28/09/12:40	39.54	28.22	29.50	28.95	29.39	–			(dis-conn	ected)
1128109 - Ch 4	WAS not	reading		connecte	d to loss	er today	, maltin	ctionsinl	en re-con	ned lo
4/28/09 -> 5mi	tched o	+ 10"	orifice	plate w	12" Or,					
4/28/09 13:00	20.17	21.65	20.31	20.53	20.49	finished	→ 13:20		, , ,	roads
4/28/09/ 13:00	39.83	28.35	29.69	27.47	29.51				calculated	tuped >
4/28/09-14:22	- Start	Pemp	(Pre-Te	s+#2)	1400 RI	MÉ		7,58	000011.5	
4128/09 14:25	24,52	27,13	26.88	-8.89	28.12		2525	2647	000024	manom. 2336
4/28/09 14:32	- Inch	ase Rf	M's to	1500	*			- hee	1100 260	
4/28/09 14:34	21,72	26.44	26.32	-9.12	27.15		2750	2857	000048	2563
4/28/09 - Gaus	e need!	e reads	2800	5pm - V	10 bound	ng, smac	of L			
1/28/09 14:42	- Inin	ease R	PM3 to	1600	* -					
4128/09 14:44	18:84	25,91	25.75	-8.62	26.39		3000	3079	000076	2789
4/28/09 - Garge	needle	reads	~ 2975							
4/28/09 15:13	17,93	25.05	25.27	-9,10	25,25	-	3000	3074	000172	NR
4/28/19 15:21	- Stop	Pimp (Pre- Tes	1#2)					000 182	
4/28/09 15:43	38.58	27.09	28.94	-9.35	28.03			15.03		
4/28/09 151.52	- Down	load L	eonardo							
4/29/09 12:08	39.55	27.99	29.46	-11,55	29.40			-875.00-	dis-	
4/29/09 13:08	> Snip	straight	connector	on Ch.4	4 hard	wine to	losger-	norksr	row *	
1/29/09 13:10	39,58	28.01	29.48	29,36	29.41		- 5	- 875.00		
4)29/09/14:25	39.60	28.03	29.50	29.37	29.43			-875.00		
5/4/09 0945	39.43	28.06	29.34	29,20	29,27			4,61	connected	
5/4/09 0956	20.25	21.78	20.45	20.63	20.60	finished-	≥ 10:10		btoc	toped rends
5/4/09 0956	39.75	28.22	29.55	29,37	29,40				calculated	Subm. (tuped
5/4/09 10:15	39.44	28.07	29,35	29.21	29.27			6.84	000182,5	, , ,
5/4/69 difference	0.31	0.15	0.20	0.16	0.13					
5/4/00 10:26	-> Dog	unloade	d Lio	nardo o	data, b	ick up on	Didnin	and in	mp drive	2 *
5/4/09 10:41	- Chec	ked vol					13.08 √			
5/4/09 10:42	→ Ver	ifled V	Vater lev	el in s						
lotes:	-> Check	red rai	nguage	- 0.00i	niches - 1	Vo Rain	since ins	talled a	n 4/26/	09

pase s

AQUIFER PERFORMANCE TEST - DATA ACQUISITION SHEET

UFLON APT-Leonardo

	∍neral Informa	tion				<i>p</i>			UFLU	J APT-	-eonara
	Site Name:		19 5_	Parp	.1		Date:	5/4/	09		
	Reporting Code:			1102210	na	Dor	formed by:		LaRoc	1,0	
	County:	Mar					S/T/R:		8/17/20		
		1101		- 1. a. C. Yell 1588 17 197	P 13 1957 a 2-2	L 1808SNASONAS	A CONTRACTOR OF THE PROPERTY O		B. MANTEN STORY OF THE PARTY OF	BIGGER LAND STORY	5-76-5492/1F.m.07/07
	Datalogger; Leonardo	CH 1	CH 2	CH 3	CH.4	CH 5	CH 6	CH 7	CH 8	Totalizer	Notes
	Date Time	PWI	MWZ	WS	0131	0B2	Spare	test	10" flow meter	(g x 1000)	RPMS
56	5/4/09 12:42	39.48	28.09	29.38		29.30			10.93	000 182,5	
51	5/4/09 12:52	-> star		AWD0	W/V			-			
51	5/4/09 12:53	-> Star						225	3120	000 191.0	1600
5L		-> Check	Flowing		24.44			2950	-	300 171.8	1600
ひ	5/4/09 13:04	19.67		25.77				0.06+	3004	000 239.0	// // -
エ	5/4/09 13:12	-> Cheda			ed le read			2950	-	000 0 3 1.0	1600
56	. 1 1	19.02		25.46	25.53			0000	3002		10011
12	5/4/09/14:08	- Check		24.90	dle read 24.06	34,64	*	2850	0.00	000400	1584
52	514/09 14:28	17,841 -> Down	24,50		data.			, , , ,	2991		
1	1				lle read		02 D: d	2900	jany d	000819	1585
5L	5/4/09 16:37	17.22	23,63	24.29	23.21	23.85	*	2700	2978	000 01-1	1203
TL TL	5/4/09 18:33	-> Check			le reads		<u>y</u>	1925		00 (17)	1584
, -	5/4/09 18:40	16.81	23.34	23.97	22.99	23.64	_	2785	2973	00 (11.7	1301
) <u> </u>	5/4/09 18:41.	> Down			data	03,01		non-t-	2713		
-1	5/4/09 18:52	-> Back				and	jemp d	ive X			
SL		- Check					*	2925		603242	1585
<u>5</u> L	5/5/09/07:23	16.13	22.87	23,02	22.72	23.38		W 10 0	2951		
5L	5/5/09/07:24		load La	/	data.		voltage	= 13.14			
54	5/5/09 10:17	- Rom'			,		1569-15		isincrea	ses to 1	585
52	5/5/09 10:12	16.03	22.90	22.98		23.44		,,,,,,,,,,,,,,,,,,,,,,,,,,,,,,,,,,,,,,,	2944		
5L	5/5/09.12:33	16.10	22.93	22.96	22.83	23.48			2965		
5L	5/5/09 12:40	- the de						2875		004321.5	1585
iL	5/5/09 -> Ping				Cropping		cally th	en rebi	and *		
٦_ ا	5/5/09/14:18	16.14	22.91	22.88	22.83	23.48			2955		
ĵ۱	5/5/09/14:37	-> Check	Flowme	Ler-Ne	edle rea	ds - 290	0*	2900		004659	1585
įΖ	5/5/09 16:18	-> Note	Piny	drops	in rpm.	for fe	usecond	s, recon	0 rs *		1 7
iŁ	5/5/09 16:25	- Check	Flowne:	Cr-Ne	dle rea	ds ~295	o f	2925		004971	1585
52	5/5/09 16:40	-16.03	22.91	22.85	22.86	23.51			2968		
		- Down			data						
		15.98			22.81	23.46		,	2951		
14		-> Down					All dar	a to Did	rive + j	imp driv	
7		-Check					100 X	2900		005468.5	1585
レ	5/6/09 07:47				22.68	23,34			2947		
1	5/6/09 07:48				data					,	
۲	5/6/09 08:00							2950	1 -16	007687.5	1595
1	5/6/09 > Surve	y in all	TO(ele	u. N/ ROP	DP transc	m - 50	rney fit	101 poo	K*	L	[.]

Notes: T= taped 20,5

pase 4 216734 **AQUIFER PERFORMANCE TEST - DATA ACQUISITION SHEET** UFLDN APT-Leonardo aneral Information: Site Name: ROMP 119,5-Ross Pond Date: 5/4/09 LWRP Jason La Roche Reporting Code: Performed by: 08/17/20 Marion S/T/R: County: CH1 CH2 CH 3 CH 4 CH 5 CH 6 CH 7 CH 8 Notes Datalogger: Leonardo Totalizer MW2 (g x 1000) RPMS Date Time PWI WS 031 0132 5pare 5/6/09 11:36 15.98 22.85 00,53 20.78 23.43 2960 008332.5 5/6/09 dle rea 2900 1585 11:43 - Check Flowmeter - Ne 5/6/09 -> Note: Penin rpm's, dropped momentar: 13:27 16.62 5/6/09 14:17 22.88 22.52 22.84 23.48 5/6/09 14:23 duta TL -> Pown 30.44 6+4 c = 31.5 N FT NOVD - Taped W/L i. 17:17 UFLON AQ SUYMONITOR (MW3) = - Tarped W/L ng AQ MONHOR(MWZ) == 27.03/6+0c= 34.9 D F+ N6VI 5/6/09 W/L UFLDN 5/6/09 18:25 - Pump surgin last 30 minut 56 over 2940 5/4/09 18:27 16.19 22.97 22.55 22,95 23.57 data lata to D and ju 5/6/09 18:29 > Dow Bukepall · drive pdrine -> Check 2850 009568.5 5/6/09 18:53 Flournet -Nee de reads ~ 285b 2953 06:14 15.59 22.90 22.32 22.40 23,44 5/7/69 JL 5/7/09 06:14 eluta buchup all dota to Pidri e and i 56 4/7/09-18:53 -> Leale in 10" pipe a connection Spring 011602.5 5/7/09/06:44 - Che A Flowing edle reads - 28 2875 1585 5/7/09/09:52 22,38 22.83 23.47 2940 13.61 22.95 5/7/09 09:54 - Download Leonardo 012175 bedle rads 2900 2875 1585 5/7/09 10:04 - Chew Flows 5/7/09 11:00 - Collect Was emple (Tim Crosby WDMP) for da macoolins liv ndard Conflete Kit s 5/7/09 well head, Sta ent to LAB read \$ 12850 1585 5/7/09/11:13 - Check Flow 2875 012370 meter-Needle WIL 5/7/09 11:34 -> Tuped W/L in VFIDN SOY Mon. (MW3) = 30.4/5ft btoc 31.50 ft NGVD = Touped W/L : 5/7/09 11:35 UFLDN Monitor (MWD) = 26.86ft 35.09 FF 16.96 23.02 22.45 22,92 23.55 2934 5/7/09/11:45 5/7/09 11:46 > Dounload Laonardo dala elen - Needle reads 3/7/09 11:52 - Check Flown 2900 2850 012480 1585 5/109 11:53 15.94 23.02 22.40 22.91 23.55 2931 5/7/09 11:54 - Pounloud Lebnardo data U FLDN SOY Hon (MW3) = 30.46 ft bloc 31.49++ NGVD 5/7/09 12:00 W/c i'h Taked W/L in UFLDMMonitor (MWZ) = 26.88 Ft btoc = 35.07 Ft NGVD 5/7/09 12:01 5/7/09 12:06 = Stalt RECOVERY 6 Pumpins 5/7)09 12:06 -> 5 to 34.92 24,18 23,53 24,55 24.87 16.51 5/7/09 12:10 JL Port 26.19ft btoc 5/7/09 12:16 MW3 #35.76 FT NGVD -Turned W/L 5/7/09 12:16 - Tured W/L 25.24 bfoc = 36,71 Ft NOVD MWZ T 5/7/09 12:45 -> Tap MW3 25.15ft btoc 36.80 FT NGUD T ed W/L = 24,42 Ft btoc IL 5/7/09 12:46 -> Toped W/L = 37,53 FH NGVD MW2 776 934 Mon 6:30 8:00 und 6:30-8:0076)5 2940-2919 -lineshed=

Tues . 5:30-

Tues 5:30 6:00

MW Addit

page 5

AQUIFER PERFORMANCE TEST - DATA ACQUISITION SHEET

5	Site Name:	ROMP	119.5-	ROSST	Pond		Date:	5/4/0	59		
	ting Code:		RP	1000	0101	Per	formed by:			20	
<u> </u>	County:		ioh			•	S/T/R:				
atalogger:	-conardo	CH1	CH 2	CH 3	CH 4	CH 5	CH 6	CH 7	CH 8	Totalizer	Notes
Date	Time	PWI	MWZ	WS	031	032	Spare	test	10" flow	(g x 1000)	200
5/7/09	13:48	37.49	26.09	26.74	27,63	27.79			13,53		
17/09	13:49	- Dow	T	Leona	rdo da	/					
5/7/09	13:54						che bat	erles t	o Leona	rdo->	-875,00
17/09		Audit .		onardo		,	Leonardo	5/7/09	14:03		
						Jas	on's PC	5/7/09	14:02	45	
17/09	14:13	>Tupe	1 rend	MW3		=	24.30 ft		ft	NGVD	
5)7/09	14:14	> Tuped		MWZ		7	23.66 Ft			NOVD	
5/7/09	14:16	- Fina		lizer	Readi	na =			*	0/2522	*
1/13/09	09:53	39.19	28.01	29.32	29.00	29,10	_		- 875,00		
13109	09:54	- Down	load Le	zonardo	data.	backip					
113109	09:57	-> Sto,	o RECO		1		(MW3)				
13/09	10:08	20,51	21.85	20.49	20.86	20.80		Finished:	10:18	btoc	rends
5/13/09	10:20	39,49	28.15	29.51	27.14	29.20				Calculated	sibm. taped
5/13/09	cale viated	3 0.30	0.14	0.19	0,14	0.10					
5/13/09			010	curred	a site	through	nout de	vation o	f test (Raln Gau.	se=0.0
5/13/07	-> Bre	ak don	n 1000	ins ezu	ip. cles	mup Sit	e				,
					.,	,					
					-						

											-

											· · · ·

Notes: T= Taped

012522

* TotaliLer

poral	Informat	tion			,	/			UF	DN AY	T-Donatell
							D-4	611	1) - 0		
				16022	ond						J-1111
Repor						Prefe				<u>-</u>	
				2 1 1		611					1 . 2 -
							umpea Zo	ne OB(s):			1,0152
											
											60.3
			G 80 1	013. 16"	steel	shroud (a 130 F	+ , disch	urge to	NEend	ratoo ftan
			\ 11				Ti Co		110-1		
)			-				
Datal	ogger SN:			Lovel	Time		Tim	ne Datum:	Ua SON'S	laptop	SWF 1222
		Schedule	Mode	Reference	Interval		Start Tir	ne/Date	Stop Ti	me/Date	
		(log-lin)	(TOC-Sur)	at start	(min)		(XX/XX/XX	XX XX:XX)	(XX/XX/XX	XX XX:XX)	Comments
UFLON	- Donatello	linew	TOC	0,0	60	BKGD					same test for
2 		105	TOC	continuous	10						all 3 phase.
3		109	TOC	continuous	10	REC					
4			<u> </u>								
5	Name of the Control o	CONCLUSION RECUTATION	Carlo de la carlo	TALE STRUMENT (SEC. SEC.)	NATIONAL STATE OF THE STATE OF		Market Market and Market and	Land web discussioned	051362 MON N 9916		
and the state of		• CH 1	CH 2	33771E 3722E CS	AND STREET, ST	1 19 70 TWO LESS OF CO. CV.	STATE CALL LACT	CH 7	CH8	1	
₩ell		- PW)	MWZ	WS					· .		
er ht.	als ft	0.74	3,00	1.71	1.82	1:48	NA:				
TOC elev	elev ft		<u> </u>								
static W/L	btoc ft	19.87	21.41	20.00	20.22	20.17	NA				4)16/09 16:00
static W/L	elev ft		ļ							TOC elev - s	tatic WL(btoc)
XD Rating	psi										
Serial No.							M - #				
Reading in Air	ft		-0.05	<u> </u>			connected				
XD depth	btoc ft	60	50	50	48	48	NA			700 1	
XD elev	elev ft										
XD subm.	wl tape ft					-	_			<u>-</u>	e of submergence
	XD read ft	39.82	28.39	29.9)	27.67	27.70	NA				
306000000000000000000000000000000000000	TORROW DE ARES	renin sisk albanetics.	Autobre interest	Carborite Washington 19	TAPE SELECTION	Regionales de l'espe	Sandansennage besoel	(SCLUSS AND SPECIAL CA	To the Law Level of the State	JAGGARNERY W VISIONS	TERROGENSTAN
Date	Time	24 1110 5 110 52 200 57	1427 1.477 1.07 4.143	207 40 201 40 2022	S17-043 C.AF.C.XIAC	45-522-12-4-772	31- 32 1232 AD 7411 2 5 44 .	CH 7	CH 8	建一种的一种	Notes
	建造作物 型型						,			(g x 1000)	
Units	>	Subm.	Subm.	subm.	subm.	subm.	subm.				
					,				607 10		
1/-			1 2 6 7 0	29.83	 ,	27.75			-875.00		
4/20/09	14:50	39.72			/ 1	1 1.					
4/20/09	14:45	-> Cha	nnel 4	jumper	'not w		-,	fart B		myway	<u> </u>
4/20/09	14:45	→ Cha	nnel 4	jumper (031A)	is wo		n Leo		KGD a	myway	<u> </u>
4/20/09	14:45	→ Cha → Cha → Sta	nnel 4 nnel 4 -+ BA	(031A) KGROU	is wo	rkins i	-,			myway	
4/20/09 4/20/09 4/20/09	14:45	→ Cha → Cha → Stal → Stal	nnel 4 nnel 4 + BA	(031A) KGROU	is wo IND -Test=	rkins i	on Leo				
	Report Pum Pt Test Rate Pump S Setup In Datal Test! 1 UFLON 2 3 4 5 Well ir ht. TOC elev static W/L XD Rating Serial No. Reading In Air XD depth XD elev XD subm. XD subm. XD subm. XD subm. Date	Site Name: Reporting Code: County: Pumped Well: Pump Type: Test Rate/Duration: Pump Set Depth: Setup Information Datalogger: Datalogger SN: Test Name 1	Reporting Code: County: Max Pumped Well: Pump Type: Test Rate/Duration: Pump Set Depth: Datalogger: Datalogger SN: Datalogger SN: I UFLON Donatello Test Name CH 1 Well ar ht. TOC elev static W/L Static W/L Static W/L A Donatello Serial No. Reading In Air XD Reading In Air XD elev elev ft XD subm. XD read ft Date Time CH 1 PW 1 A Donatello CH 1 A Donatello C	Site Name: Romp 119.5- Reporting Code: LWRP County: Marion Pumped Well: UFLDN AQ Pump Type: 10" Jineshoft Test Rate/Duration: Y2600 5pm / 4 Pump Set Depth: intrke Q 30' 1 Setup Information: Datalogger: Donal-clo Datalogger SN: 1/4(03) Logging Schedule (log-lin) (TOC-Sur) 1/4/03 Logging Schedule (log-lin) (TOC-Sur) 1/4/03 CH1 CH2 Well PW) MW2 ar ht. als ft 0.74 3.00 TOC elev elev ft static W/L btoc ft 19.87 21.41 static W/L elev ft XD Rating psi 50 20 Serial No. 0509045 0809043 Reading in Ali ft -0.05 -0.05 XD depth btoc ft 60 50 XD elev elev ft XD subm. WI tape ft 40.13 28.59 XD subm. XD read ft 39.82 28.39 XD Diff. ft Date Time CH1 CH2 PW MW2	Site Name: Romp 119.5 - Ross P Reporting Code: LwRP County: Marion Pumped Well: UFLDN AQ Product Pump Type: 10" Inveshaft Hyrbin Test Rate/Duration: Y 2600 gpm / 48-72 Pump Set Depth: Intake Q 80'bls. 16" Setup Information: Datalogger: Donatello Datalogger SN: 1/4(63) Logging Schedule (log-lin) Schedule (log-lin) Toc-lev Ponatello Setup Information: CH1 CH2 CH3 PWI MW2 WS Arht. als ft 0.74 3.00 1.71 TOC elev elev ft Static W/L btoc ft 19.87 21.41 20.00 Serial No. 0309045 0309043 0307059 Reading in Air ft -0.06 -0.02 -0.02 XD subm. Witape ft 40,13 28.59 30.00 XD subm. XD read ft 39.82 28.39 29.91 XD Diff. ft Date Time CH1 CH2 CH3 PWI MW2 WS	Site Name: Reporting Code: LwRP Reporting Code: LwRP County: Marion Pumped Well: UFLDN AQ Production Well Pump Type: 10" Invesheft tvrbine dicse Test Rate/Duration: Y 2600 spm / 48-73 hrs. Pump Set Depth: intride @ 80'bls. 16" steed Setup Information: Datalogger SN: 1/4/6 3 Level Time Interval Setup Information: Datalogger SN: 1/4/6 3 Level Time Interval Constitution Constitutio	Site Name: Romp 19.5 - Ross Pond Reporting Code: LwRP Prefection County: Marion Pumped Well: UFLDN AQ Production Well PN Pump Type: 10" Inveshoft tvrbine diese Pump Set Depth: Inveshoft tvrbine diese Pump Set Depth: Inveshoft tvrbine diese Pump Set Depth: Inveshoft tvrbine diese Pump Set Depth: Inveshoft tvrbine diese Pump Set Depth: Inveshoft tvrbine diese Pump Set Depth: Inveshoft tvrbine diese Pump Set Depth: Inveshoft tvrbine diese Pump Set Depth: Inveshoft tvrbine diese Pump Set Depth: Inveshoft tvrbine diese Pump Set Depth: Inveshoft tvrbine diese Pump Set Depth: Inveshoft tvrbine diese Pump Set Depth: Inveshoft tvrbine diese Pump Set D	Site Name	Site Name	Site Name	Site Name

Notes OT = toped reading

page d

AQUIFER PERFORMANCE TEST - DATA ACQUISITION SHEET

UFLDNAPT-Donatello

neral	Informa	tion:		.				7 , -,-		- Vona	
	Site Name:		119.5-	Ross Po	and		Date:	5/4/	09		
	ting Code:			103410	27(0)	Pre	formed by:		LaRoch	0	
	County:		rion			,	S/T/R:		117/20	٠,	
Datalogger:		CH1	CH 2	CH 3	CH 4	CH 5	CH 6	CH 7	CH 8	Totalizer	Notes
Datalogger: Date	Time			WS	0B1	0B9		CH /	CHO	(g x 1000)	inoles
and the first of the state of t	D D.IS_FIF LADAY 119 212	7W1 38,70	MWZ	29.59	0131		Spare			(g x 1000)	
4122109	10:10		27.55	20,17	2 - 20	27.30		5 . 1 . 5	10.00		taped *
4/22/09	10:15	20.06	21.64		20.39	20,36		Finished-	10:30	calculated	
4/22/09	10:15	39.94	28.36	29.83	27.61	27,64					(taped) *
	10:48	- Downl		Ponafello) 61	(1	DV -	
4/22/09	11:45		zed tha				cidentall		n all	PXDS	
4/22/09							e XD rc	adings			
4/22/09				4 jumpe		readin	5-*				
4/22/09	11:57	39.65		29.68	27.52	27.51					
4/28/09	12:54	39.56		29.59	27,39	27.46		C 1 1 5	12. 7.		taped *
4178/09	13:00	20.17	21,45	20.31	20.53	20,49		finished =	13,20	Lalivlated	
4/28/09	13:00	39,83		29.69	27.47	27.51					typed *
1/28/09	14:22	-> Start		Pre-Test			ļ			 	n b w @
4128/09		17.90	24.96	25,25	22,64	23,22			- 875.00		1600 rpm
4/28/09	15.2)	> 5top				1					
4128 09	15:39	38.44		28.94	25.79	25.90			-875,00		
4/28/09	15:40		nload D	ona tell			<u> </u>				
4/29/09	12:10	39,57		29.53		27.48			-875.00	<u> </u>	
4/29/09	14:28	39.57	27.99	27.55	27.41	27.48			-875.00		
5/4/09	09:48	37.49		29,44	27.29	27.42			-875.00		tured
5/4/09	09:36	20,25		26,45	20,63	20.60			-	calculates	taped reads
5/4/09	09:56	39,75	28.22	29,55	27.37	27,40					(tuped
5/4/09	10:16 difference	39.47	28.07	29.45	27.28	27.43			-875.00	000187.5	
5/4/09		0.28	0.15	0.10	0.09	-0.03				·	
3/4/09	10:29		paded D				on Didri		ump driv		ļ
5/4/09							cpply =				r panel
514/09	10:42						monitor (MWI) = =	fill DRY	*	ļ
5/4/09	12:44	39,43		29,43	27.26	27.41			- 875.00		
5/4/09				W Don						ļ	
5/4/09	13:05	19.30	26.10	25.78	24.47	25.00			-875.00	ļ	ļ
5/4/09		18.94		25.49			1		-875,00		ļ
		17,80		24.90		22.69			- 875.00		-
5/4/09			load Don		backup		rive and	dirmy d		ļ	<u> </u>
5/4/09	16:40		23.59	24,32	21.22	21.95			-875,00	ļ	
5/4/09		16.85	-		21.03	21.76			-875.00		ļ
5/4/09				natello d						ļ	
5/5/09			22.94	7	20.83	21.58			-875.00	ļ	
5/5/09	07:29	-> Down	lord Do	natello	data, b	altery vo	Itage =	12.38			

Notes:

T= taped

AQUIFER PERFORMANCE TEST - DATA ACQUISITION-SHEET

VFLDN APT- Donatello

9	ite Name	Ro MD	119.5-	Ross P	und.		Date:	5/4/	7 G		
		LW		1053 10	-	Dor	formed by:			. 0	
Пороп	County:					. 101	S/T/R:		17/20	, <u>c</u>	-
ar svedenski s				4000 000/004/64/64/1409	Caratrant Salabatistic	TTVESSTORES				6.Muse for Extended	
Datalogger:	11 A A A A A A A A A A A A A A A A A A				CH 4			, CH 7	CH 8	Totalizer	Notes
	Time	PWI		WS	031	032	Spare			(g.x 1000)	
5/5/09		- Chris			5 to 1/59						
5/5/09	10:28	-	22.90	23.05	20.83	21.57			-875.00		
5/5/09					20.84			. 4	- 875.00	de	
5/5/09					PM's Ar		dically	then r.	ebound	*	
5/5/09	14:14		22,88	22.96					-875.00		
5/5/09		16.08			20,88	21.62			-875,00		
5/5/09		-> Down		pnatello	lata			-			
5/5/09			22.85			21.58			-875.00	· ·	
5/5/09			load D			01///					
5/6/09	07:50				20.79	21,54			- 875,00		
5/6/09	_		nlord D								
					20.82				-875.00		
3/6/09					20.86	21.59			-875,00		
			sad Don								
5/6/09			22.94		20,97	21.70			-875.00		
			nload Do								
5/7/09			22.95			21.64			-875,00		.
5/7/09				Ponctell.							
		16.52		22.53		21.65			-875.00		
		-> Down		Donatell	o data						
5)7/09		16.38	23.03	22.61		2).70			-875.00		
			4 REC								
5/7/09			24.34		22.86				-875.00		
					25.67	25.93			-875.00		
					o data		0 11	6/2/2	1111		
27/09	7 1031	-14-dia	of Do	notello	clock:		Ponatello				
-1.2/		20.0	00				son's PC	5/7/09			
			28.02		27.07	27,28			-875,00		
			RECOV		· · · · · · · · · · · · · · · · · · ·						
			load 1				-				+ante of
5/13/09		20,51	21.85	20.49	20,86	20.80	fin ished	. 10:18		btoc	taped rends
3/13/09	16:08	39,49		29.51	27,14	27,20				calculated	taped,
5/13/01	Calculated difference	5-0,27	0.13	0.10	0,07	-0.08					
					· ·						

7.37 2978 - 2063 15= 15= 16 × 2978 = .5 %.

rage 1

T= taped

-		Informa	tion				 		·	U. FLDN	JAPT_O	3
ene				119.5-1	2.15 P.	1		Date:	5/4/	n 9		·
P		ing Code:		WRP	17033 10	n a	Pre	formed by:				:
•	БРОП	County:		rion			. '	S/T/R:		7/20		
eseese soone	San		Disease of the second	TEST TOTAL PROPERTY OF STATE	en en skalen		NOTES DE PERSONS	h supersupers		L. a reconsiderary to depend	Pares, o sepo a vess	1000200485768
A Section of	Commence of the second	MOE.	CH 1	CH 2	CH 3	CH 4	CH 5	CH 6	CH 7	CH 8	Totalizer	Notes
Dat	246.44	Time_	033-A			Spare	 				(g x 1000)	12/34-60-62/4B
4/29	/	13:52	-> Down		10E da	ta Car	2164	1) -	10 20 El	1		static W/L
4/28		14:03	-> W/2	taped			34 Mari	(n1) =	19,20 ft	bmp	·	\\\/\!
4/281	1	14:22	> Star	7	(Pre-Te	s+#2)						
4/28	1	14:35	19.22 -> Wh	1		15/25	4 Maria	n1) =	19.30ft	1		pumping
5)4	09	10:57	19.44	19,44	readine	0 F (01)	4 / Taris	1 n -) -	17.507+	b mp	btoc	te-ped
5/4	, <u> </u>	10:57	20,56								0.00	calc.
5/4/	-	11:05	20.36	 				<u></u>				Subm.
5/4/	\rightarrow	di Fference		0.20								
514	 ' - 	11:25	-Down!	<u> </u>	TOE date	hucks in	Didino	and in	" d	e *		
5/4/	····	11:23	> Check	1	e on M.	,,,,			(80%, re.			1
5/41	`	11:43	,	taped		of OBL		1)=	19.37 ft			Static W/6
5/41	_		> Star		DOWN		1 (/ 10 /			J		1 10/2
	1/09	13:26	19.04		,	Ĭ .						
	169	14:54	17.92	+								
5/4	109	15:47	- W/-	towed	readin	a of oi	4 (Mari	on1) =	19.66 F	bmp		Static W/L
514	109	17:48	17.44	17.44		7						
. 5/4	109	17:49	- Downlo	ad. M	OE data	1) ·	7				
5/5	09.	07:08	17.20	17.20					·			
5/5	109	07:10	- Don	load M	of data							
15/5	09	i]:15	- W/Z	taped r	eadina	of OB4	(Marlon 1) =	19.81 F	bmp	:	Static.
5/5	69	18:21	17.21	17.21				<u> </u>				
5/5/	09	18:22	-> Down	load M	OE dut	n						
5/5	` 	18:33	>W/2 +	aped re	ading o	= 034(N	Parion 1	=	1982 A	bmp		Static
5/6		08:08	17.13	17.13								
				oad MO								
				uped rec	ding of	034 (M	larion 1) =	19.87	bmp		Static by/L
5/1.1	$\overline{}$		17.19	17.20	•							
5/4/	\neg			aload Mo								Static
5/6/	$\overline{}$			sped rend				=	19.86 Ft			WIL
5/7/	_			ed volta	se on M	OE pome	rs-pply=	111.3V	80% re	maring	ļ	
5(7)		06:52			- / /		·					
<u> 5/7(</u>	77		> Down	1.4.3	E data					9		Static
		07:05	-> W/L +	11,		0134 M		=	19.89 F	bmp		WIL
	_	12:05	- Sta			7		12:06 }		,		Static
5/7	09			load Mo		down da	rion 1	=	19.68	bmp		WIL

AQUIFER PERFORMANCE TEST - DATA ACQUISITION SHEET

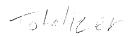
UFLDN APT-033

aporol	Informa	tion:	•					UFLDI	V AP 1-	002	
			116 =	0	D. 1		D-4	71.1	100		7
Ponor	site Name:	ROMP	1180	- 15022	rond		Date:	-5/4	109 n La R		٠, ٠
Kepoi		Me				- Pre	formed by: S/T/R:		7/20	bene	
	County.	(*(2	7107				3/1/K.	001	1120		
and the first than the second to the		CH 1		CH 3	CH 4	CH 5	CH 6	CH 7	CH 8	Totalizer	Notes
Date	Time	0B3-A	0133-13	Spure	Spare					(g x 1000)	
5/7/09	13:32	19.01	19.02								
5h/09				MOE 1	ecovery	data.					
5/13/09		20,15				ļ				/	Timed
5/13/09		19.64								btoc	read
5/13/09	10:48	20,36	20.36				<u> </u>	ļ		calculated	Taped
5/13/09	difference	8 0,21	0.21	ļ	ļ	ļ <u> </u>	/	,		Ch 2	
5/13/09.	Notice	that 2	lip tie n	lay have	slipped	down	linchtr	om tape	marky	-> 083	-B*
5/13/09	10:59	Stop	KECOU	ERY	,			ļ	<u></u>		
5/13/09	10:57	> Voun	load M	Ot da		- 0		<u> </u>	<u> </u>		
45/13/09	> Bal	ery on	MOE r	eeds	11.1V =	76961			 		
5/13/09	105	- Hudit	of devi	ce clock u	s. lasto	P:-		€ MOE		/	
<u> </u>		-					10:38	2 Com	peter clo	ck.	
<u> </u>			<u> </u>								
. —											
	<u> </u>				<u> </u>		<u> </u>				
	ļ										
	<u></u>			ļ	<u> </u>			<u> </u>	<u> </u>		
		<u> </u>					<u> </u>				
<u> </u>		-			<u> </u>						
			ļ					 	 		
<u> </u>						<u> </u>	 		<u> </u>		
				<u> </u>	<u> </u>			<u> </u>	 		
					<u> </u>			<u></u>			
	ļ										
					ļ						
			<u> </u>				ļ				
		ļ	<u></u>			<u> </u>					
			<u> </u>								
				<u> </u>							
			ļ [']	ļ							
<u> </u>	<u> </u>							<u> </u>			
			ļ	ļ							-
			1		i	1	ı	1	1		1

pase 1

AQUIFER PERFORMANCE TEST - DATA ACQUISITION SHEET

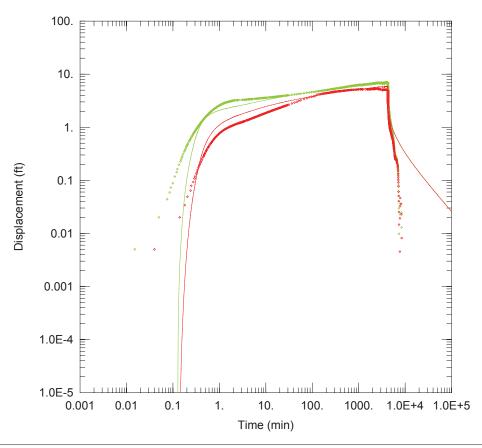
	Informa										
S	Site Name:	ROMI	0 119.5-	-Rosst	ond	_	Date:	5/	4/09		
	ting Code:					Pref	ormed by:	<u>Jaso</u>	n LaRoc	he	
	County:	Ma	rion				S/T/R:	08	17/20		
Pum	nped Well:	UFLD	NAQP	roductio	on Well (PWI) P	umped Zo	ne OB(s):	MWZW	(S,OB/,	OB2,
	ump Type:								6B3,	, , , ,	,
	/Duration:				72 hrs	Non-P	umped Zo	ne OB(s):	MWI	(Dry)	
Pump 9	Set Depth:	Intal	re a z	80'bls	116" 5	eel shr	roud a	120 ft,	disch. to	NE er	ed of RossF
Setup In	formatic	n:		•							12,000 ft av
D	atalogger:	CUK	CLEY -	Orifi	Le	-	-	chronized:			
Datal	ogger SN:	45	376				Tin	ne Datum:	Jasons	laptop	SUF 1222
Test N	Nama	Logging Schedule (log-lin)	Display Mode (TOC-Sur)	Level Reference at start	Time Interval (min)	Test Phase		me/Date XX XX:XX)		me/Date	Comments
	.Orlfice		<u> </u>	0.0	1	DD	(^~~	^^ ^^.^^)	(^\^\^\	^^ ^^.^^)	Comments
Dr_ VF4	. Uritice	Linear	1	2.0			 				
3						 					
4											
5	,				<u> </u>						
* 15 1	ALC: NEW YORK	CH1	CH 2	CH 3	CH 4	CH 5	CH 6	CH7	CH8	PXD3 i	nstalled in 14
Well		11,500 page 5 165 10 130	OrificeB		Sperce				31. 3	dischars	e orifice pipe
er ht.	als ft			JPC			 			(manon	ieter)
TOC elev	elev ft							 		<- Elev Re	ef.
static W/L	btoc ft	NA	NΑ	NA	NA					<- Date	
static W/L	elev ft								,		tatic WL(btoc)
XD Rating	psi	10	15	20	20						
Serial No.		7039	6325	6493	6900					1	
Reading in Air	ft		-0.004							1	
XD depth	btoc ft	NA	NA	NA	NA					1	
XD elev	elev ft									TOC elev - X	(D depth(btoc)
XD subm.	wl tape ft	NA	NA	NA	NA					WL tape valu	ue of submergence
XD subm.	XD read ft	-0.036	-0.004							XD value of	submergence
XD Diff.	ft	ji'							•	Subm. _{WL tape}	- Subm. _{XD}
Date	Time	CH1	CH 2	CH 3	CH 4	CH 5	CH 6	CH7	CH8	Totalizer	Notes
		Orifice-A	Orifice B	Spare.	Spare		Manometer	Manometer	Manometer	(g x 1000).	
Units	>	sbm.	subm.	sibm.	sibm,		Feet	inches	estimated Spm		
					ļ						
4/20/09	15:49	-> 5ta,	+ Pump	(Pre-7	est #1	}					
4/20/09	16:02	L —					2.7	32.5	2,235		
4/20/09	16:55	> Stop	Ring	(Pre-T.	est#1	<u> </u>					
4/28/09		> Cha	use ov	1.0"0	rifice	plate	w/ 12"	orific	e plate	*	1.
4/28/09	14:22	> 5tar	Pimp (Pre-Tes	+#2)				<u> </u>		1400 -pm's
4/28/09	14:25						1.08	12.96	2,336		
11/2012	14:34	l	i		1	i	130	I	2563	I	1500 tpms



AQUIFER PERFORMANCE TEST - DATA ACQUISITION SHEET U FLDN APT_Orlfice

	eneral	Informa	tion:						UTL	7/ ///	_Oritic	<u> </u>
	Site Name: ROMP 119.5 - Ross Pond					Date: 5/4/09						
	Reporting Code: LwRP					Preformed by: Jason La Roche				. /		
		County: Marion					S/T/R: 08/17/20					
								Projection and Anny and Hyddhadas, and a manufaction and complete MCCS Now to have been present in the section of the section of the section and the section of the section				Kara Francis
	Constitution of the action of 1989.	N. SANCOS OF BLUE CONTRACTOR			CH 3		CH 5	CH 6	Manometer	CH 8 Monometer	Totalizer	Notes
	1000,351,040,00 0000,000	Time	Orifice-H	Orifice 13	Spare	Spare			<u> </u>		(g x 1000)	and the second
	Units	>	· · · · · · · · · · · · · · · · · · ·		[ļ		feet	in dies	estimated gpm		
	(1)) -							1 (1	16.10	0.000		1400 rpm3
	4/28/09		1	0	10 -	1112		1,54	18.48	2789	·	1400 rpms 13,000 gpm
Ã.	4/28/09		-> Stop					1 -	201	(45% r		
5L	5/4/09		- Check		re on Co	PRLEY	power	supply=	9.8 V	(40 /6 P	echaining	
[L	3/4/09		-0.05 - Start		David	//	1					
L	5/4/09		- JTA PT	UKM4	70007	(Linea.	- 1m1		18.0	2753	 	<u></u>
1	5/4/09		1,44	1.47				1.50		2753		
L	5/4/09			1.40	·	 		1.45	18,0	2706	 	
SL.	5/4/09			1,49		ļ		1,45	17.4	2706		
iL	3/4/09		- Downk		IRLEY	data		7,13	, , , , ,	7106		
	5/5/09			1.48	VILLEY	aara		سے ریا	1-1 ,1		<u> </u>	
٢	5/5/09		- Down(ercu 1	 		1.45	17.4	2706		
<u>ا</u>	<u>19/07</u> 5/5/09		herse w							37% re		v) /
<u>ا</u> الم	5/5/09		wild ho							4) TOS	5.yrover	rond
L		- 1.8:50		5 5 potte	9 Wallon	1/25 /VW	ot ous	thar se C	DOUTT)			7
īL	5/5/09		-> Down		RICH.	data		1,45	17.4	2706		
レ	5/6/09		1.45		1.567	rian a.		119.3	1.7.3	0100		
TL.	5/6/09		Down		OLC V d	.Fa 100.11	05.4.01	, =	9,71	290/-	emainin	7.
īL	5/6/09		- Disd						owards	middle		•
	5/6/09		- Water			across			Vest -	East	4	. 7
2	-11	17:38	1,30	1.46	411117	PLC V O S S	PIPETIVE	1,45	17.4	2706		
ーム	5/6/09		> Down		RIEY	data		, , , , ,		7700		
しょ	5/7/09	07:33	1.41	1.39	, ,	0, 20, 20		1,45	17.4	2706	1	
L	. ' /		Donn/		LEY d.	ata		<u> </u>				e ·
۲		07:35					rsuply.	=9.71/		(37%)	vemainin	5)
L	5/7/09		-> Stor			11	- 4 11 1 1 - 1 - 1 - 1 - 1 - 1 - 1 - 1 -	,,,, <u>,,,,,,,,,,,,,,,,,,,,,,,,,,,,,,,,,</u>			1	V)
L		13:00										
54	3/1/09	13:03	-> 5ta	O DRA	WDDWA	1 trst	down	load Cuk	164 da	An		
À	1 3			,			1		/ - /		1	
										V		ÿ
			1.									
						. ,						A. Company
		:								<u> </u>		
:			-		-							
Ĉ.												
1			· · · · · · · · · · · · · · · · · · ·		·	· · · · · · · · · · · · · · · · · · ·	·	·	·		·	·

Appendix J. Aquifer Performance Test Curve-Match Analyses for the ROMP 119.5 Well Site in Marion County, Florida



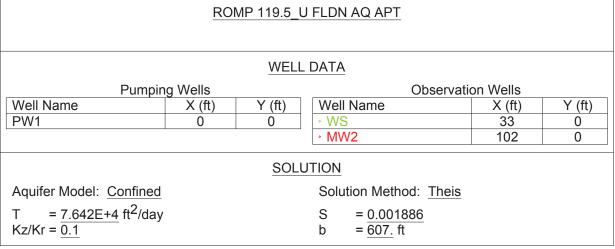
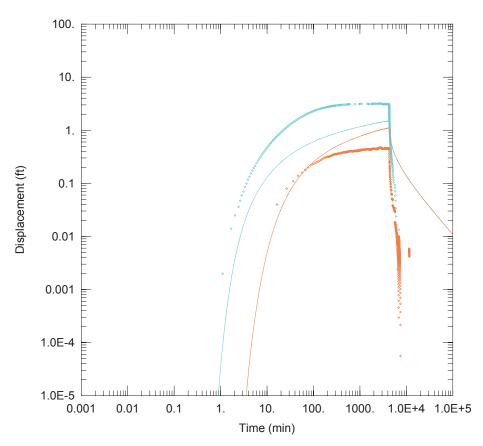
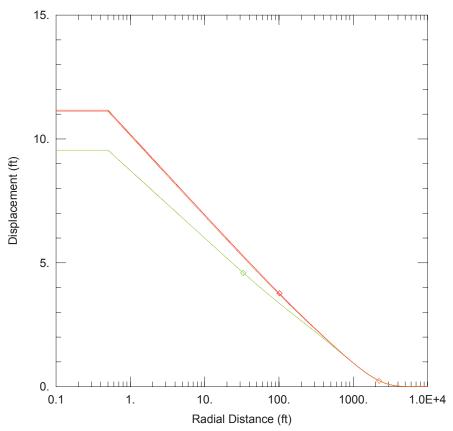


Figure J1. Theis (1935)/Hantush (1961) curve match analysis for proximal Upper Floridan aquifer observation wells WS and MW2, Upper Floridan aquifer APT, at the ROMP 119.5 well site in Marion County, Florida.



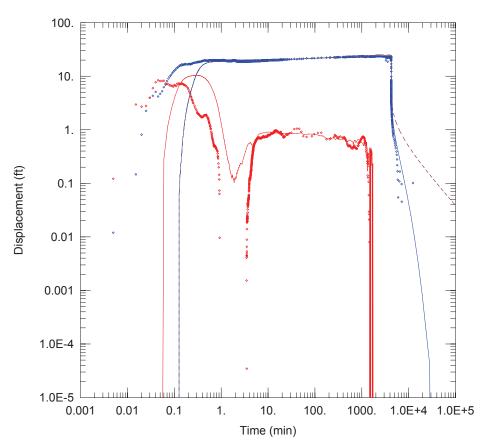
ROMP 119.5_U FLDN AQ APT								
WELL DATA								
Pumpin	g Wells		Observation Wells					
Well Name			Well Name	X (ft)	Y (ft)			
PW1 0 0		0	• OB3	997	0			
			• MW5 (Marion 1)	2230	0			
SOLUTION								
Aquifer Model: Confined			Solution Method: Theis					
$T = 1.819E + 5 \text{ ft}^2/\text{day}$ Kz/Kr = 0.1			S = 0.002682 b = 607 . ft					

Figure J2. Theis (1935)/Hantush (1961) curve match analysis for distal Upper Floridan aquifer observation wells OB3 and MW5, Upper Floridan aquifer APT, at the ROMP 119.5 well site in Marion County, Florida.



ROMP 119.5_U FLDN AQ APT								
WELL DATA								
Pumpin	g Wells		Observation Wells					
Well Name	X (ft)	Y (ft)	Well Name	X (ft)	Y (ft)			
PW1	PW1 0 0		♦ WS	33	Ò			
			♦ MW2	102	0			
			♦ MW5 (Marion 1)	2230	0			
SOLUTION								
Aquifer Model: Confined			Solution Method: Theis					
$T = 7.218E+4 \text{ ft}^2/\text{day}$ Kz/Kr = 0.1			S = 0.002808 b = 607 . ft					

Figure J3. Distance-drawdown straight-line analysis for Upper Floridan aquifer observation wells WS, MW2, and MW5, Upper Floridan aquifer APT, at the ROMP 119.5 well site in Marion County, Florida.



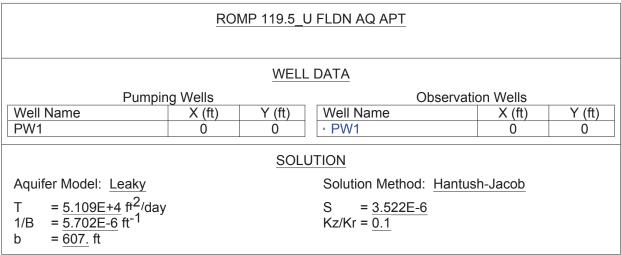
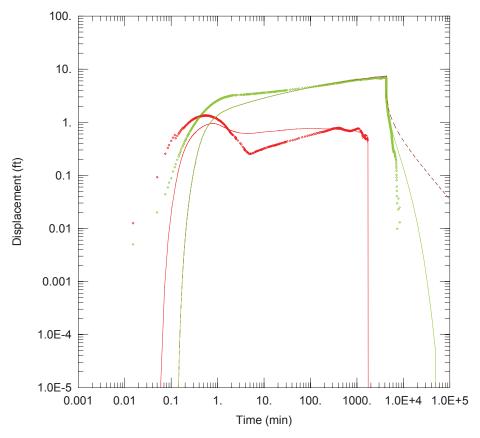
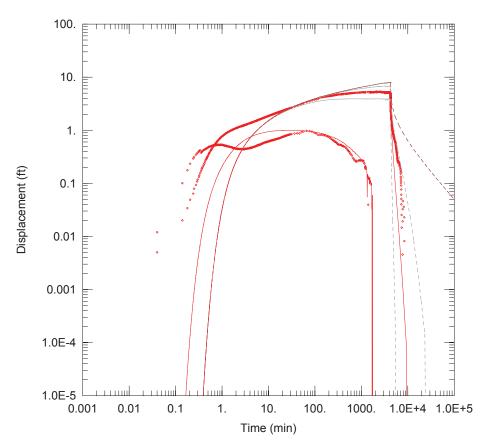


Figure J4. Hantush-Jacob (1955)/Hantush (1964) curve match analysis for Upper Floridan aquifer observation well PW1, Upper Floridan aquifer APT, at the ROMP 119.5 well site in Marion County, Florida.



	ROMP 119.5_U FLDN AQ APT											
WELL DATA												
Pumpin	g Wells		Observation	on Wells								
Well Name	X (ft)	Y (ft)	Well Name	X (ft)	Y (ft)							
PW1	0	0	· WS	33	0							
SOLUTION												
Aquifer Model: Leaky			Solution Method: Hantush-Jacob									
T = $5.587E+4$ ft ² /day 1/B = 0.0002244 ft ⁻¹ b = 607 ft			S = 0.01255 Kz/Kr = 0.1									

Figure J5. Hantush-Jacob (1955)/Hantush (1964) curve match analysis for Upper Floridan aquifer observation well WS, Upper Floridan aquifer APT, at the ROMP 119.5 well site in Marion County, Florida.



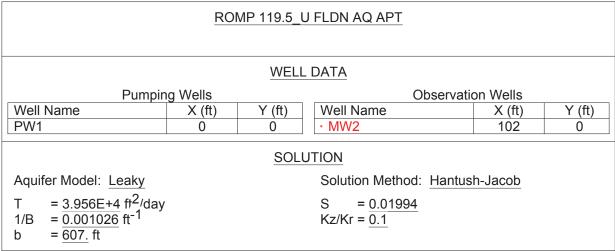
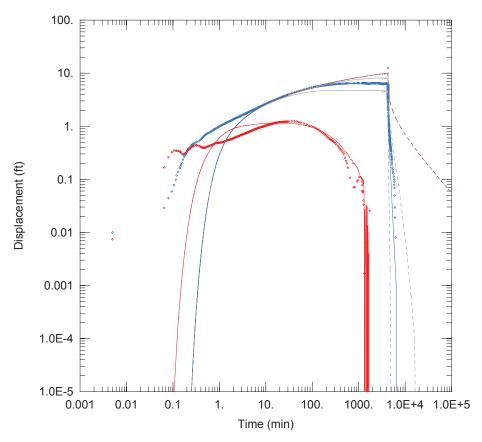


Figure J6. Hantush-Jacob (1955)/Hantush (1964) curve match analysis for Upper Floridan aquifer observation well MW2, Upper Floridan aquifer APT, at the ROMP 119.5 well site in Marion County, Florida.



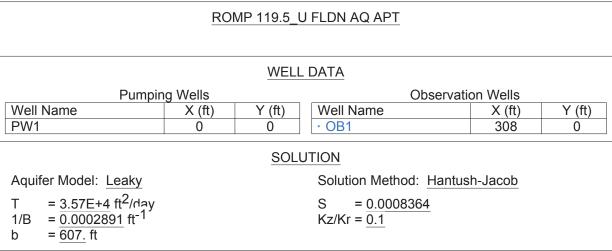
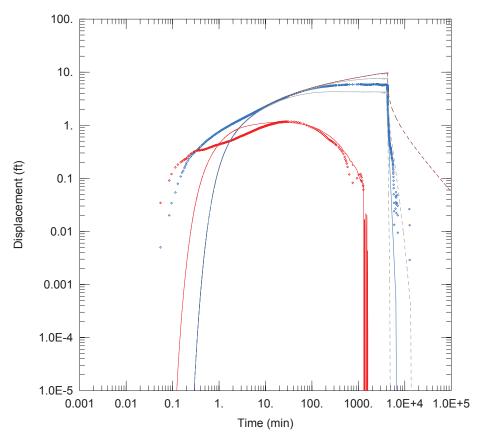


Figure J7. Hantush-Jacob (1955)/Hantush (1964) curve match analysis for Upper Floridan aquifer observation well OB1, Upper Floridan aquifer APT, at the ROMP 119.5 well site in Marion County, Florida.



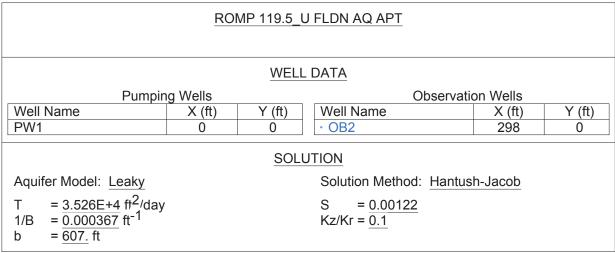
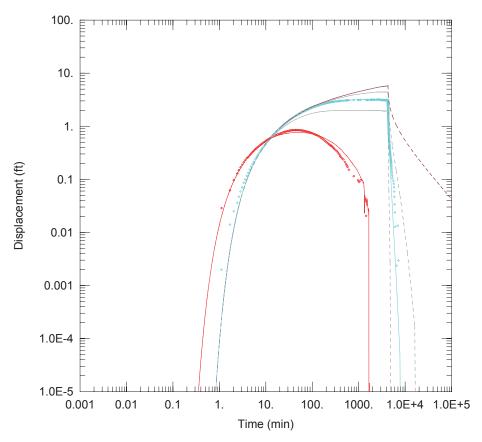


Figure J8. Hantush-Jacob (1955)/Hantush (1964) curve match analysis for Upper Floridan aquifer observation well OB2, Upper Floridan aquifer APT, at the ROMP 119.5 well site in Marion County, Florida.



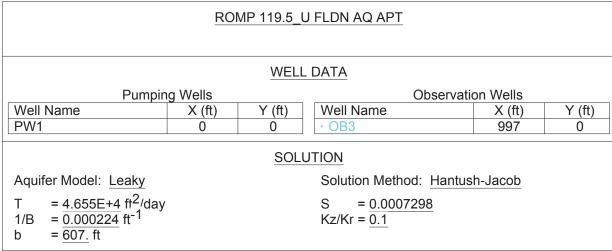
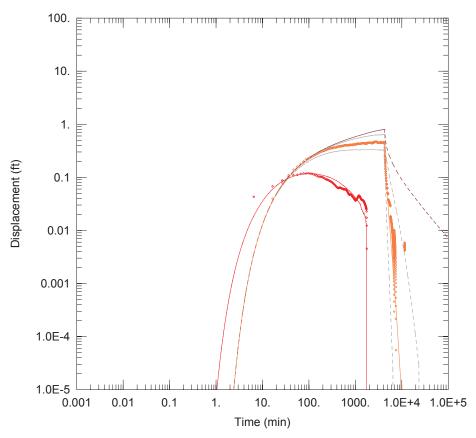


Figure J9. Hantush-Jacob (1955)/Hantush (1964) curve match analysis for Upper Floridan aquifer observation well OB3, Upper Floridan aquifer APT, at the ROMP 119.5 well site in Marion County, Florida.



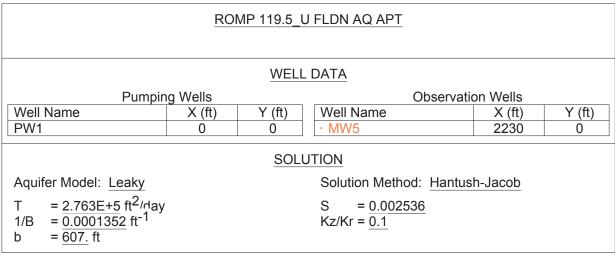


Figure J10. Hantush-Jacob (1955)/Hantush (1964) curve match analysis for Upper Floridan aquifer observation well MW5, Upper Floridan aquifer APT, at the ROMP 119.5 well site in Marion County, Florida.

Appendix K. Field and Laboratory Data for the Water Quality Samples Collected at the ROMP 119.5 well Site in Marion County, Florida

Table K1. Field data for water quality samples collected at the ROMP 119.5 well site in Marion County, Florida

[SID, site identification; bls, below land surface; °C, degrees Celcius; SU, standard units; µmhos/cm, micromhos per centimeter; mg/L, milligrams per liter; Cl¹, chloride; SO₄, sulfate; NA, not applicable; NM, not measured; ND, not detected; Ls., limestone; Fm., formation; U FLDN AQ, Upper Floridan aquifer; MCU II, middle confining unit II; L FLDN AQ, Lower Floridan aquifer; specific conductance is reported in micromhos per centimeter at 25 degrees Celsius; shaded records indicate samples collected from middle confining unit II; well locations are shown in figure 2; well as-built diagrams are in Appendix B]

Water Quality					Open			0,	Specific Cond.	MA. ANIC	MAJOR ANIONS	
Sample Number	e r SID	Site Name Date Time	ne Date	Time	<i>=</i> €	Geologic/ Hydrogeologic Unit	Temp. (°C)	pH (SU)	(mmhos/ cm)	CI1- (mg/L)	SO ₄ ²⁻ (mg/L)	Sample Collection Method/Comments
1	23242	23242 Core Hole 1 3/11/05 10:15	3/11/0.	5 10:15	25-100	Ocala Ls./ U FLDN AQ	21.4	8.40	245	29	N N	Wireline bailer, no packer necessary (ST#1_25-100 ft bls)
7	23242		Core Hole 1 3/15/05 15:00	5 15:00	104-140	Avon Park Fm./ U FLDN AQ	22.8	7.85	305	9	R	Wireline bailer, off-bottom packer (ST#2_104-140 ft bls)
3	23242		Core Hole 1 3/21/05 10:00	5 10:00	197-220	Avon Park Fm./ U FLDN AQ	22.9	7.75	264	9	3	Wireline bailer, off-bottom packer (ST#3_197-220 ft bls)
4	23242		Core Hole 1 4/18/05 15:00	5 15:00	247-285	Avon Park Fm./ U FLDN AQ	24.1	7.80	279	∞	N	Wireline bailer, off-bottom packer (ST#5_247-285 ft bls)
S	23242		Core Hole 1 4/22/05	5 12:30	321-365	Avon Park Fm./ U FLDN AQ	25.0	7.95	290	4	4	Wireline bailer, off-bottom packer (ST#6_321-365 ft bls)
9	23242		Core Hole 1 4/28/05	5 9:30	361-445	Avon Park Fm./ U FLDN AQ	22.7	7.90	293	2	N	Wireline bailer, off-bottom packer (ST#7_361-445 ft bls)
7	23242	Core Hole 1	a 1 5/3/05	5 16:00	456-505	Avon Park Fm./ U FLDN AQ	25.0	7.90	414	9	74	Wireline bailer, off-bottom packer (ST#8_456-505 ft bls)
∞	23242	Core Hole 1	a 1 5/5/05	5 14:30	496-515	Avon Park Fm./ U FLDN AQ	22.8	7.85	672	9	282	Nested bailer, off-bottom packer (No slug test)
6	23242		Core Hole 1 5/10/05 13:00	5 13:00	506-535	Avon Park Fm./ U FLDN AQ	25.6	8.00	710	9	342	Wireline bailer, off-bottom packer (No slug test)
10	23242	Core Hole	Core Hole 1 5/12/05 11:05	5 11:05	536-565	Avon Park Fm./ U FLDN AQ	25.1	7.85	1,045	∞	069	Wireline bailer, off-bottom packer (ST#9_536-565 ft bls)
==	23242	Core Hole	Core Hole 1 5/16/05 15:00	5 15:00	209-995	Avon Park Fm./ U FLDN AQ	24.2	7.80	1,617	13	1,048	Wireline bailer, off-bottom packer (No slug test)
12	23242	Core Hole	Core Hole 1 5/18/05 15:10	5 15:10	610-637	Avon Park Fm./ U FLDN AQ	25.8	7.70	1,746	14	1,332	Wireline bailer, off-bottom packer (ST#10_610-637 ft bls)
13	23242	Core Hole 1	e 1 6/2/05	5 8:20	656-740	Avon Park Fm./ MCU II	23.7	7.30	3,270	41	2,890	Nested bailer, off-bottom packer (No slug test)
14	23242		Core Hole 1 6/8/05 15:45	5 15:45	098-008	Avon Park Fm./ MCU II	24.5	7.75	2,290	19	2,730	Nested bailer, off-bottom packer (No slug test)
15	23242		Core Hole 1 6/16/05 15:00	5 15:00	980-1,010 Avon Park	Avon Park Fm./ L FLDN AQ	27.3	7.70	1,687	20	1,772	Wireline bailer, off-bottom packer (ST#13_980-1010 ft bls)
16	23242		3 1 7/11/0.	5 13:00	1,050-1,070 /	Core Hole 1 7/11/05 13:00 1,050-1,070 Avon Park Fm./ L FLDN AQ	26.6	7.60	1,832	22	1,829	Wireline bailer, off-bottom packer (ST#15_1050-1070 ft bls)
17	23242	Core Hole	3 1 7/14/0.	5 10:45	1,105-1,130 /	Core Hole 1 7/14/05 10:45 1,105-1,130 Avon Park Fm./ L FLDN AQ	26.7	7.70	1,733	15	1,628	Wireline bailer, off-bottom packer (ST#16_1105-1130 ft bls)
18	66520.	3 Core Hole	3 2 4/17/0	8 16:15	1,162-1,207	665203 Core Hole 2 4/17/08 16:15 1,162-1,207 Avon Park Fm./ L FLDN AQ	27.4	7.71	1,997	36	1,776	Wireline bailer, off-bottom packer (ST#17_1162-1207 ft bls)
19	66520.	665203 Core Hole 2	s 2 5/29/08	8 8:20	1,162-1,317	Avon Park Fm., Oldsmar Fm./L FLDN AQ	29.5	7.55	2,249	26	1,790	Wireline bailer, no packer necessary (ST#18_1162-1317 ft bls)
NA	665234	U FLDN AQ 4 SULFATE MONITOR	4Q E 1/8/08 0R	3 9:12	510-540	Avon Park Fm./ U FLDN AQ	24.3	7.49	533	MN	MM	Sampled from reverse-air discharge after construction

358 Hydrogeology, Water Quality, and Well Construction at the ROMP 119.5 - Ross Pond Site in Marion County, Florida

Table K2. Laboratory data for water quality samples collected at the ROMP 119.5 well site in Marion County, Florida

[SID, site identification; bls, below land surface; SU, standard units; μ mhos/cm, micromhos per centimeter; mg/L, milligrams per liter; Cl1-, chloride; SO₄²⁻, sulfate; HCO₃¹⁻, bicarbonate; Ca²⁺, calcium; Mg²⁺, magnesium; Na¹⁺, sodium; Kl+, potassium; Fe²⁺, iron; Sr²⁺, strontium; NA, not applicable; Ls., limestone; Fm., formation; U FLDN AQ, Upper Floridan aquifer; MCU II, middle confining unit II; L FLDN AQ, Lower Floridan aquifer; total alkalinity is used as HCO31- because CO₃²⁻ and H₂CO₃ are considered negligible in groundwaters with pH less than 8.3 standard units; specific conductance is reported in micromhos per centimeter at 25 degrees Celsius; shaded records indicate samples collected from middle confining unit II; well locations are shown in figure 2; well as-built diagrams are in Appendix B]

Water Quality					Open			Specific Cond.	MAJ	OR ANIC	ONS
Sample Number	SID	Site Name	Date	Time	Interval (feet bls)	Geologic/Hydrogeologic Unit	pH (SU)	(µmhos/ cm)	CI ¹⁻ (mg/L)	SO ₄ ²⁻ (mg/L)	HCO ₃ 1- (mg/L)
1	23242	Core Hole 1	3/11/05	10:15	25-100	Ocala Ls./ U FLDN AQ	8.06 ^Q	230	6.0	5.4	105.6
2	23242	Core Hole 1	3/15/05	15:00	104-140	Avon Park Fm./ U FLDN AQ	8.01 ^Q	295	5.0	1.1	149.4
3	23242	Core Hole 1	3/21/05	10:00	197-220	Avon Park Fm./ U FLDN AQ	7.92 ^Q	257	5.5	5.5	118.8
4	23242	Core Hole 1	4/18/05	15:00	247-285	Avon Park Fm./ U FLDN AQ	8.05 ^Q	274	4.2	0.2^{I}	138.0
5	23242	Core Hole 1	4/22/05	12:30	321-365	Avon Park Fm./ U FLDN AQ	8.06 ^Q	274	5.1	1.5	141.4
6	23242	Core Hole 1	4/28/05	9:30	361-445	Avon Park Fm./ U FLDN AQ	8.08^{Q}	273	5.6	6.9	130.3
7	23242	Core Hole 1	5/3/05	16:00	456-505	Avon Park Fm./ U FLDN AQ	8.12 ^Q	390	5.7	52.4	136.9
8	23242	Core Hole 1	5/5/05	14:30	496-515	Avon Park Fm./ U FLDN AQ	7.94 ^Q	641	8.5	179	149.4
9	23242	Core Hole 1	5/10/05	13:00	506-535	Avon Park Fm./ U FLDN AQ	8.02 ^Q	677	9.0	214	135.2
10	23242	Core Hole 1	5/12/05	11:05	536-565	Avon Park Fm./ U FLDN AQ	7.91 ^Q	1,020	14.7	446	129.4
11	23242	Core Hole 1	5/16/05	15:00	566-605	Avon Park Fm./ U FLDN AQ	7.80^{Q}	1,638	26.9	877	126.9
12	23242	Core Hole 1	5/18/05	15:10	610-637	Avon Park Fm./ U FLDN AQ	7.81 ^Q	1,777	23.9	982	126.8
13	23242	Core Hole 1	6/2/05	8:20	656-740	Avon Park Fm./ MCU II	7.67 ^Q	3,390	18.9	2,190	214.8
14	23242	Core Hole 1	6/8/05	15:45	800-860	Avon Park Fm./ MCU II	7.69 ^Q	2,350	30.1	1,400	127.0
15	23242	Core Hole 1	6/16/05	15:00	980-1,010	Avon Park Fm./ L FLDN AQ	7.93 ^Q	2,000	30.8	1100 ^Q	134.9
16	23242	Core Hole 1	7/11/05	13:00	1,050-1,070	Avon Park Fm./ L FLDN AQ	7.66 ^Q	2,060	28.8	1,180	122.1
17	23242	Core Hole 1	7/14/05	10:45	1,105-1,130	Avon Park Fm./ L FLDN AQ	7.64 ^Q	1,960	25.8	1,110	117.3
18	665203	Core Hole 2	4/17/08	16:15	1,162-1,207	Avon Park Fm./ L FLDN AQ	7.69 ^Q	1,840	32.8	1000 ^Q	140.3
19	665203	Core Hole 2	5/29/08	8:20	1,162-1,317	Avon Park Fm., Oldsmar Fm./L FLDN AQ	7.91 ^Q	2,300	60.3	1,250	141.8
NA	665234	U FLDN AQ SULFATE MONITOR	1/8/08	9:12	510-540	Avon Park Fm./ U FLDN AQ	8.28 ^Q	486	7.4	117	127.1 ^Q
NA	726934	U FLDN AQ PRODUCTION TEMP	5/7/09	11:00	55-601	Ocala Ls., Avon Park Fm./ U FLDN AQ	7.72 ^Q	741	11.4	240.48 ^Q	129.4 ^Q

^U The ion was analyzed for but not detected. Value is reported as the method detection limit.

^Q Sample was held beyond holding time. Field pH is used in analyses due to a 15 minute holding time.

¹ Value is between the method detection limit and the practical quantitation limit, which is four times the detection limit.

		MAJO	R CATIO	ONS		Si _ as	Total Dissolved	Total Alkalinity	
Ca ²⁺	Mg ²⁺	Na¹+	K1+	Fe ²⁺	Sr ²⁺	SiO ₂	Solids	CaCO ₃	
(mg/L) (mg/L)	(mg/L)	(mg/L)	(mg/L)	(mg/L)	(mg/L)	(mg/L)	(mg/L)	Sample Collection Method/Comments
41.7	0.84	11.0	0.61^{I}	$< .0125^{U}$	$< 0.25^{U}$	4.2	132	105.6	Wireline bailer, no packer necessary (ST#1_25-100 ft bls)
55.1	2.52	3.56	0.3I	0.181	$< 0.25^{U}$	7.4	172	149.4	Wireline bailer, off-bottom packer (ST#2_104-140 ft bls)
48.0	1.23	3.72	$< 0.25^{U}$	0.0957	$< 0.25^{U}$	4.7	145	118.8	Wireline bailer, off-bottom packer (ST#3_197-220 ft bls)
55.0	2.17	2.99	0.26^{I}	$0.0322^{\rm I}$	$< 0.25^{U}$	7.9	161	138.0	Wireline bailer, off-bottom packer (ST#5 _247-285 ft bls)
54.7	3.23	3.43	0.51^{I}	0.0459	$< 0.25^{U}$	8.8	183	141.4	Wireline bailer, off-bottom packer (ST#6_321-365 ft bls)
52.4	3.97	3.34	0.69^{I}	0.0861	0.9	9.5	178	130.3	Wireline bailer, off-bottom packer (ST#7_361-445 ft bls)
64.5	10.0	3.41	1.1	0.210	12.7	27.0	297	136.9	Wireline bailer, off-bottom packer (ST#8_456-505 ft bls)
115	14.8	5.46	1.3	0.173	7.26	18.1	470	149.4	Nested bailer, off-bottom packer (No slug test)
126	14.6	6.23	0.91	0.0744	2.62	11.4	493	135.2	Wireline bailer, off-bottom packer (No slug test)
199	26.0	9.43	1.56	0.120	3.15	13.9	834	129.4	Wireline bailer, off-bottom packer (ST#9_536-565 ft bls)
321	53.9	18.0	2.44	0.442	6.27	15.2	1,480	126.9	Wireline bailer, off-bottom packer (No slug test)
354	66.9	16.4	2.56	0.896	6.49	15.0	1,660	126.8	Wireline bailer, off-bottom packer (ST#10_610-637 ft bls)
588	254	28.3	9.67	0.217	9.78	23.3	3,570	214.8	Nested bailer, off-bottom packer (No slug test)
479	92.7	23.2	3.27	0.731	9.89	15.3	2,280	127.0	Nested bailer, off-bottom packer (No slug test)
356	103	23.5	3.61	0.296	8.12	15.1	1,810	134.9	Wireline bailer, off-bottom packer (ST#13_980-1010 ft bls)
358	110	20.3	3.20	2.200	7.94	16.0	1,890	122.1	Wireline bailer, off-bottom packer (ST#15_1050-1070 ft bls)
324	108	19.3	3.13	2.140	7.28	15.4	1,800	117.3	Wireline bailer, off-bottom packer (ST#16_1105-1130 ft bls)
356 ^Q	76.6	23.3	3.96	1.400	8.13	14.1	1,740	140.3	Wireline bailer, off-bottom packer (ST#17_1162-1207 ft bls)
427	89.5	39.7	4.65	0.415	8.32	15.1	2,090	141.8	Wireline bailer, no packer necessary (ST#18_1162-1317 ft bls)
86.0 ^Q	9.07 ^Q	5.86 ^Q	1.43 ^Q	<.0125 ^{UQ}	3.63 ^Q	11.6	326	127.1 ^Q	Sampled from reverse-air discharge after construction
128	14.8	6.59	0.88 ^I	0.16	2.06	9.7	511	129.4 ^Q	Sampled from discharge at well head during U FLDN AQ APT



